

Sacramento Regional Transit District

BOARD MEETING NOTICE TO THE PUBLIC

In compliance with directives of the County, State, and Centers for Disease Control and Prevention (CDC), this meeting is live streamed and closed to the public. Temporary procedures are subject to change pursuant to guidelines related to social distancing and minimizing person-to-person contact.

SacRT Board Meetings are being streamed live at http://iportal.sacrt.com/iapps/srtdbm/

Please check the Sacramento Metropolitan Cable Commission Broadcast Calendar - https://sacmetrocable.saccounty.net for replay dates and times.

Members of the public are encouraged to submit written public comments relating to the attached Agenda no later than 2:00 p.m. on the day of the Board meeting

at

Boardcomments@sacrt.com

Please place the Item Number in the Subject Line of your correspondence.

Comments are limited to 250 words or less.



Sacramento Regional Transit District Agenda

BOARD MEETING 5:30 P.M., MONDAY, MAY 10, 2021 VIRTUAL MEETING

<u>ROLL CALL</u> — Directors Budge, Harris, Howell, Hume, Jennings, Kennedy, Nottoli, Schenirer, Serna, Valenzuela, and Chair Miller

Alternates: Directors Kozlowski, Nguyen, Sander, Schaefer

1. PLEDGE OF ALLEGIANCE

2. CONSENT CALENDAR

- 2.1 Motion: Approval of the Action Summary of April 26, 2021
- 2.2 Resolution: Delegating Authority to the General Manager/CEO to Negotiate and Execute the Third Amendment to the Agreement with the County of Sacramento for Sheriff Deputy Services (L. Hinz)
- 2.3 Resolution: Delegating Authority to the General Manager/CEO to Negotiate and Execute an Agreement with the City of Sacramento for Peace Officer Assignment (L. Hinz)
- 2.4 Resolution: Awarding a Contract for Maintenance, Repair and Rental Services for Parts Washing Machines to Safety-Kleen Systems, Inc. (E. Stanley)
- 2.5 Resolution: Approving the Fifth Amendment to the Capital Budget for Fiscal Year 2021 (B. Bernegger)
- 2.6 Resolution: Conditionally Awarding a Contract for 1225 R Street Electrical and Mechanical Upgrades to Studebaker Brown Electric, Inc. (L. Ham)
- 2.7 Resolution: Approving the High Capacity Bus Corridor Study (L. Ham)
- 2.8 Resolution: Amending and Restating the Bylaws of the Mobility Advisory Council (C. Alba)
- 2.9 Resolution: Approval to Join Public Risk, Innovative, Solutions and Management (PRISM) Insurance Group and Bind Excess Workers' Compensation Insurance Coverage (B. Bernegger)

3. INTRODUCTION OF SPECIAL GUESTS

3.1 Information: Caltrans Comprehensive Multimodal Corridor Plan (D. Selenis)

4. UNFINISHED BUSINESS

5. PUBLIC HEARING

- Public Hearing: Preliminary FY 2022 Operating and Capital Budgets (B. Bernegger)
 - A. Accept Public Comment on the Sacramento Regional Transit District Preliminary FY 2022 Operating and Capital Budget; and
 - B. Motion: To Continue the Public Hearing to June 14, 2021

6. PUBLIC ADDRESSES BOARD ON MATTERS NOT ON THE AGENDA*

7. NEW BUSINESS

- 7.1 Downtown Riverfront Streetcar Update (L. Ham)
 - A. Resolution: Approving the Assignment Agreement for the Downtown Riverfront Street Project between the Sacramento Regional Transit District and the Riverfront Joint Powers Authority and Delegating Authority to the General Manager/CEO to Execute an Amendment to the Amended and Restated Interagency and Cost Reimbursement Agreement; and
 - B. Resolution: Repealing Resolution No. 20-09-0103 and Conditionally Approving the Third Amendment to the Downtown Riverfront Streetcar Design Services Contract with HDR; and
 - C. Resolution: Repealing Resolution No. 20-09-0104 and Conditionally Approving the First Amendment to the Contract for Downtown Riverfront Streetcar Design Services for the Streetcar Design Services with AECOM

8. GENERAL MANAGER'S REPORT

- 8.1 General Manager's Report
 - a. Major Project Update
 - b. Capitol Corridor Joint Powers Authority April 21, 2021 (Harris/Miller)
 - Sacramento Placerville Transportation Corridor Joint Powers Authority –
 May 10, 2021 (Budge) Oral Presentation
 - d. SacRT Meeting Calendar

9. REPORTS, IDEAS AND QUESTIONS FROM DIRECTORS, AND COMMUNICATIONS

10. <u>CONTINUATION OF PUBLIC ADDRESSES BOARD ON MATTERS NOT ON THE AGENDA (If Necessary)</u>

- 11. ANNOUNCEMENT OF CLOSED SESSION ITEMS
- 12. RECESS TO CLOSED SESSION
- 13. CLOSED SESSION
- 14. RECONVENE IN OPEN SESSION
- 15. CLOSED SESSION REPORT
- 16. ADJOURN

*NOTICE TO THE PUBLIC

It is the policy of the Board of Directors of the Sacramento Regional Transit District to encourage participation in the meetings of the Board of Directors.

This agenda may be amended up to 72 hours prior to the meeting being held. An Agenda, in final form, is located by the front door of Regional Transit's building at 1400 29th Street, Sacramento, California, and is posted on the *Sac*RT website.

The Regional Transit Board of Directors Meeting is being videotaped. A replay of this meeting can be seen on Metrocable Channel 14 and will be webcast at www.sacmetrocable.tv on May 15th @ 2:00 p.m. and replayed on May 17th @ 2:00 p.m.

Any person(s) requiring accessible formats of the agenda should contact the Clerk of the Board at 916/556-0456 or TDD 916/483-4327 at least 72 business hours in advance of the Board Meeting.

Copies of staff reports or other written documentation relating to each item of business referred to on the agenda are on SacRT's website, on file with the Clerk to the Board of Directors of the Sacramento Regional Transit District. Any person who has any questions concerning any agenda item may call the Clerk to the Board of Sacramento Regional Transit District.



DATE: May 10, 2021

TO: Sacramento Regional Transit Board of Directors

FROM: Cindy Brooks, Clerk to the Board

SUBJ: APPROVAL OF THE ACTION SUMMARY OF APRIL 26, 2021

RECOMMENDATION

Motion to Approve.

SACRAMENTO REGIONAL TRANSIT DISTRICT BOARD OF DIRECTORS BOARD MEETING April 26, 2021

ROLL CALL: Roll Call was taken at 5:33 p.m. PRESENT: Directors Budge, Harris, Hume, Jennings, Kennedy, Nottoli, Schenirer, Serna, Valenzuela, and Chair Miller. Absent: Director Howell.

1. PLEDGE OF ALLEGIANCE

2. CONSENT CALENDAR

- 2.1 Motion: Approval of the Action Summary of April 12, 2021
- 2.2 Resolution: Approving a Cost Sharing Agreement for Operation of Smart Ride Service within the County of Sacramento, County Service Area No. 10, Benefit Zone 3 (L. Ham)
- 2.3 Resolution: Delegating Authority to the General Manager/CEO to Execute a Reimbursement Agreement with the City of Sacramento for a Fence at North 12th Street (L. Hinz)
- 2.4 Resolution: Approving a Sole Source Procurement and Sixth Amendment to the Contract for Mobile and Online Fare Application with Bytemark (B. Bernegger)
- 2.5 Radio Equipment, System Maintenance and Repair Services (C. Alba)
 - A. Resolution: Approve Sole Source Procurement of Radio Equipment with Motorola; and
 - B. Resolution: Approving the Second Amendment to the Contract for Radio System Maintenance and Repair Services with Delta Wireless, Inc., and Delegating Authority to the General Manager/CEO to Execute Amendments
- 2.6 Resolution: Delegating Authority to the General Manager/CEO to Negotiate and Execute a Contract for Management of the Compressed Natural Gas Fuel Pump at Bus Maintenance Facility 2 with Clean Energy (B. Bernegger)

The Clerk read one public comments into the record:

Item 2.2 Mike Barnbaum

Laura Ham provided a written response to Mr. Barnbaum's comments that was read into the record.

Director Budge moved; Director Hume seconded approval of the consent calendar as written. Motion was carried by roll call vote. Ayes: Directors Budge, Harris, Hume, Jennings, Kennedy, Nottoli, Schenirer, Serna, Valenzuela, and Chair Miller. Noes: None; Abstain: None; Absent: Director Howell.

- 3. INTRODUCTION OF SPECIAL GUESTS
- 4. UNFINISHED BUSINESS
- 5. PUBLIC HEARING
- 6. PUBLIC ADDRESSES BOARD ON MATTERS NOT ON THE AGENDA

The Clerk read 2 public comments into the record from:

Mike Barnbaum – Mr. Barnbaum announced that the Yolo County Transportation District approved their Yolo Go Comprehensive Operational Analysis project; the Capitol Corridor Joint Powers Authority held their meeting on April 21 and passed their Business Plan; SacRT will hold a budget public meeting on May 3; and the San Joaquin Joint Powers Authority's next meeting is being held on May 21.

Donald Childs – Mr. Childs asked the Board to extend the Route 75 as well as extending the SmaRT Ride service in Rancho Cordova to service several fitness and team sports businesses.

Laura Ham provided a written response to Mr. Child's comments that was read into the record.

Director Budge noted her appreciation for Mr. Child's well thought out comments and Ms. Ham's response.

7. NEW BUSINESS

7.1 Resolution: Approving the Temporary Appointment of Future Retired Annuitant Cindy Brooks (S. Valenton)

The Clerk read 2 public comments into the record from:

Mike Barnbaum and Barbara Stanton (Ridership for the Masses)

Director Serna moved; Director Budge seconded approval of the item as written.

April 26, 2021 Action Summary

Page 2 of 5

Motion was carried by roll call vote. Ayes: Directors Budge, Harris, Hume, Jennings, Kennedy, Nottoli, Schenirer, Serna, Valenzuela, and Chair Miller. Noes: None; Abstain: None; Absent: Howell.

8. GENERAL MANAGER'S REPORT

- 8.1 General Manager's Report
 - a. Major Project Updates
 - b. SacRT Meeting Calendar

Mr. Li recognized Cindy Brooks for her upcoming retirement and noted that with the Board's action that Ms. Brooks will continue to facilitate a smooth transition to the next Clerk.

Mr. Li congratulated SacRT's Marketing and Planning Departments on receiving the American Planning Association Sacramento Valley Section 2021 Award of Merit in Public Outreach which acknowledges SacRT's public outreach campaign and implementation of SacRT Forward.

Mr. Li acknowledged the tireless work of the Operations Team in helping our community with transit service to vaccine locations. The free rides to/from appointments eliminate transportation barriers for the community. SacRT has provided service to special vaccine pop-up locations as well as working with community partners to ensure access to appointments.

Mr. Li announced that SacRT will host a Zoom virtual public meeting on May 3 to help answer questions and receive public comment in preparation for SacRT's FY2022 Operating and Capital budget hearing. The budget is planned to be adopted on June 14, 2021 at the regularly scheduled Board meeting.

Mr. Li provided an update on two more projects: RydeFreeRT and the Morrison Creek Light Rail Station.

RydeFreeRT – SacRT made national headlines as the first transit agency to allow students and youth in grades K – 12 to ride for free system-wide. The University of Texas evaluated the program and found that the program achieved multiple goals to increase transit ridership and school attendance. Staff has been monitoring school reopenings and have relaunched bus routes that connect many of the region's schools. SacRT is committed to finding ways to make the program permanent and are also looking at other fare-free or discounted fare programs to help with the region's social equity, inclusion, and ambitious climate goals.

Morrison Creek Light Rail Station (Morrison Creek) – SacRT opened the South Line Phase 2 extension in 2015. The Morrison Creek station construction was deferred until the surrounding neighborhood began to develop. The station will serve the Delta Shores development. Construction of the station is actively taking place and is expected to April 26, 2021 Action Summary

Page 3 of 5

open this September as a walk-on station. SacRT provided free rides for the 2021 Earth Day clean up event where volunteers and SacRT staff participated in a city-wide garbage cleanup effort and Morrison Creek was one of those sites.

Shelly Valenton noted that SacRT has a business recovery plan that outlines all the specific steps SacRT plans to take for a safe transition back to normal operation. SacRT continues to follow and modify the plan based on local, state, and federal guidelines. We have done additional research to look at other options for facilities available to us to hold Board meetings; however, the biggest limitation is the space and capacity needed for our Board room. Unfortunately, after reaching out to the City and County for the availability of their Chambers, both entities are not able to accommodate SacRT as there are already conflicts on Monday nights in both Chambers Staff is continuing to explore other options. We are also looking at best practices from others for opportunities to expand public participation if we have to move away from virtual meetings.

Director Valenzuela asked if SacRT has ever done a workforce, diversity, and salary trend analysis. Mr. Li indicated that staff regularly checks with its peers (industry and local agencies) for diversity studies. Mr. Li offered to share more detailed information with Director Valenzuela. He noted that SacRT exceeds the racial and gender equity goals and indicated that mechanical positions in the industry struggle because the position is a male dominated career. SacRT has been working with the technical industry schools in trying to attract them to our system.

9. REPORTS, IDEAS AND QUESTIONS FROM DIRECTORS, AND COMMUNICATIONS

Director Serna thanked Mr. Li for joining him and Councilmember Loloee last week for a site visit and discussion about the potential of taking some of SacRT's land assets, namely parking lots that are not being used to their full capacity, and using them for one of the sites that the City of Sacramento is exploring as the compliment of triage centers to serve the unhoused living in tents, cars, and recreation vehicles along Roseville Road. Mr. Li affirmed to Director Serna and Councilmember Loloee the ability of staff resources to have an understanding of what their options are.

Chair Miller wanted to confirm that Director Hume was in attendance at the meeting since his piano was being shown on the virtual meeting screen to make sure that they were no voting issues on items. Director Hume confirmed that he was in attendance.

10. <u>CONTINUATION OF PUBLIC ADDRESSES BOARD ON MATTERS NOT ON THE AGENDA (If Necessary)</u>

11. ANNOUNCEMENT OF CLOSED SESSION ITEMS

12. RECESS TO CLOSED SESSION

13.	CLOSED SESSION
14.	RECONVENE IN OPEN SESSION
15.	CLOSED SESSION REPORT
16.	<u>ADJOURN</u>
As the	ere was no further business to be conducted, the meeting was adjourned at 6:15 p.m. STEVE MILLER, Chair
	EST:

By:______Cindy Brooks, Assistant Secretary



DATE: May 10, 2021

TO: Sacramento Regional Transit Board of Directors

FROM: Lisa Hinz, VP, Safety, Security and Customer Satisfaction

SUBJ: DELEGATING AUTHORITY TO THE GENERAL MANAGER/CEO TO

NEGOTIATE AND EXECUTE THE THIRD AMENDMENT WITH THE COUNTY OF SACRAMENTO FOR SHERIFF DEPUTY SERVICES

RECOMMENDATION

Adopt the Attached Resolution.

RESULT OF RECOMMENDED ACTION

The SacRT General Manager/CEO will be authorized to finalize negotiations with the County of Sacramento and will have the authority to execute the Third Amendment to the Agreement with the County of Sacramento for Sheriff Deputy Services

FISCAL IMPACT

FY22: \$1,629,468

The amount is based on the position's top step with maximum incentives and assumptions for possible increases which may occur due to labor negotiations. The billing will reflect actual rates and hours worked. Costs related to this agreement are included in the proposed FY 2021-2022 Operating Budget.

DISCUSSION

SacRT contracts with both the City and County of Sacramento for Peace Officer Assignment for enhanced security on SacRT's buses, trains and related transit facilities and rights of way. SacRT's Police Services Department (RTPS) is authorized to have up to (1) Police Lieutenant, (2) Police Sergeants, (14) Police Officers, (2) Police Detectives, (1) Sheriff Sergeant and (5) Sheriff Deputies.

The current Agreement with the County of Sacramento for Sheriff Deputy Services expires June 30, 2021. Staff proposes that SacRT enter into a Third Amendment to the Agreement, extending the term to June 30, 2022, for Sheriff Deputy Services. This Third Amendment to the Agreement will also reduce the number of Sheriff Deputies from (5) to (4).

During the term of the Third Amendment to the Agreement, SacRT may request additional Sheriff Deputies, or other county employees, such as K9 Deputies. The cost of these additional positions are not included in the total included in Attachment 1 and will require

another amendment to the Agreement to increase the total consideration, if SacRT opts to request additional Deputies.

If the Board approves the attached Resolution, the General Manager/CEO will be authorized to finalize the Third Amendment to the Agreement with the County of Sacramento for Sheriff Deputy Services. Because the County of Sacramento and SacRT have not fully agreed upon the terms of the Agreement, staff is asking that the Board delegate authority to finalize negotiations and execute the Third Amendment to the Agreement upon approval of the terms. Staff anticipates that those terms will not substantially change to those described herein above.

Staff recommends that the Board delegate authority to the General Manger/CEO to finalize a Third Amendment to the Agreement with the County of Sacramento for Sheriff Deputy Services on substantially the same terms described herein above.

SACRAMENTO COUNTY SHERIFF'S DEPARTMENT Attachment 1 REGIONAL TRANSIT POLICE SERVICE COSTS FY21/22

		Top Ste	p Salary	Total Cost	Total Cost
		SHERIFF SERGEANT 1	DEPUTY SHERIFF B	FY 20/21	FY 21/22
TITLE/NAME		FTE	4 FTE	ADOPTED BUDGET	TOTAL COST
STEP		9	9		
INCENTIVE		20%	20%		
RETIREMENT RETIREMENT RATES		SAFETY TIER II 53.53%	SAFETY TIER I <u>I</u> 53.53%		
ANNUAL SALARY COSTS		33.33%	33.33%		
REGULAR	10111000	150,480	519,148	765,394	669,628
PREMIUM	10114100	,	313,1.0	-	-
UNIFORM	10114300	1,000	4,000	6,365	5,000
HIL	10115100	7,495	25,856	37,690	33,351
TOTAL SALARY		158,975	549,004	809,449	707,979
RETIREMENT	10121000	85,099	294,964	372,418	380,063
POB 1995-2003	10121100	23,981	82,816	141,958	106,797
POB 2004	10121200	11,820	40,820	68,270	52,640
401A-PLAN	10121400			-	-
FICA	10122000	11,159	42,000	59,845	53,159
MEDICAL	10123000	21,306	85,224	107,869	106,530
WORK COMP	10124000	8,548	29,488	49,871	38,036
RETIREE HEALTH	10121300	650	2,600	4,138	3,250
RETIREE MED	10135000	656	2,624	2,478	3,280
Benefit Admin	60695102	143	572	5,048	715
DPS Svc Teams	60695105	217	868	811,894	
Emp Svc	60695103	344	1,376		
TOTAL BENEFITS		163,923	583,352	811,894	744,470
		4	4 444	A 4 604 5 15	A 486
TOTAL ANNUAL SALARY	COST	\$ 322,898	\$ 1,132,356	\$ 1,621,343	\$ 1,452,449

ANNUAL OVERTIME	Annual			
COST	Hours		FY20/21	FY21/22
Sergeant	418		49,848	48,643
Deputy Sheriff	1,279		121,486	128,377
TOTAL ANNUAL OVERTI	ME COSTS		171,334	177,019
TOTAL ANNUAL POLI	CE SERVICE COSTS	\$	1,792,677	\$ 1,629,468

HOURLY OVERTIME RA	TES
OVERTIME COST/HOUR	FY21/22

SHERIFF SERGEANT	DEPUTY SHERIFF				
116.37	100.37				

Notes:

• Overtime costs for FY21/22 based on FY17/18 actual overtime hours charged.

RESOLUTION NO. 21-05-0044

Adopted by the Board of Directors of the Sacramento Regional Transit District on this date:

May 10, 2021

DELEGATING AUTHORITY TO THE GENERAL MANAGER/CEO TO NEGOTIATE AND EXECUTE THE THIRD AMENDMENT WITH THE COUNTY OF SACRAMENTO FOR SHERIFF DEPUTY SERVICES

NOW, THEREFORE, BE IT HEREBY RESOLVED BY THE BOARD OF DIRECTORS OF THE SACRAMENTO REGIONAL TRANSIT DISTRICT AS FOLLOWS:

THAT, the Board hereby delegates authority to the General Manager/CEO to enter into a Third Amendment to the Agreement for Sheriff Deputy Services, with the County of Sacramento.

THAT, the Board hereby authorizes and directs the General Manager/CEO to execute said Third Amendment to the Agreement upon successful completion of negotiations resulting in an Amendment substantially similar to that described in the Staff Report.

	STEVE MILLER , Chair
ATTEST:	
HENRY LI, Secretary	
Ву:	_
Cindy Brooks, Assistant Secretary	



DATE: May 10, 2021

TO: Sacramento Regional Transit Board of Directors

FROM: Lisa Hinz, VP, Safety, Security and Customer Satisfaction

SUBJ: DELEGATING AUTHORITY TO THE GENERAL MANAGER/CEO TO

NEGOTIATE AND EXECUTE THE AGREEMENT WITH THE CITY OF

SACRAMENTO FOR PEACE OFFICER ASSIGNMENT

RECOMMENDATION

Adopt the Attached Resolution.

RESULT OF RECOMMENDED ACTION

The SacRT General Manager/CEO will be authorized to finalize negotiations with the City of Sacramento and will have the authority to execute the Agreement with the City of Sacramento for Peace Officer Assignment

FISCAL IMPACT

FY22: \$4,647,353 FY23: \$4,784,973 FY24: \$4,926,723 FY25: \$5,072,724 FY26: \$5,223,106

The contract amount will be based on the position's top step with maximum incentives and assumptions for possible increases which may occur due to labor negotiations. The billing will reflect actual officer rates and hours worked. Costs related to this agreement are included in the proposed FY 2021-2022 Operating Budget.

DISCUSSION

SacRT contracts with both the City and County of Sacramento for Peace Officer Assignment for enhanced security on SacRT's buses, trains and related transit facilities and rights of way. SacRT's Police Services Department (RTPS) is authorized to have up to (1) Police Lieutenant, (2) Police Sergeants, (14) Police Officers, (2) Police Detectives, (1) Sheriff Sergeant and (5) Sheriff Deputies.

The current agreement for Peace Officer Assignment with the City of Sacramento expires June 30, 2021. Staff proposes that SacRT enter into a new agreement for Peace Officer Assignment.

Pursuant to the proposed terms that will be included in the new agreement, SacRT will be authorized to request additional Police Officers, or other city employees, such as Community Service Officers to provide services under the agreement to SacRT. The cost of these additional positions are not included in the total covered in Attachment 1 and Attachment 2 and will require an amendment to the Agreement to increase the total consideration.

The following may also be included in the assignment:

- From time to time, all assigned RTPS Sergeants will be absent from work due to training, days off and other auxiliary duties. During these times, the Lieutenant may assign a Police Officer to be an "Acting Sergeant" to properly supervise onduty personnel. When serving in the "Acting Sergeant" capacity, a Police Officer is entitled to a 5% pay premium. The annual not to exceed amount for the "Acting Sergeant" pay is typically \$10,000 per fiscal year.
- To make SacRT a safer and more efficient public transit system, the City of Sacramento may purchase, with SacRT's prior written permission, technology and/or equipment to deter property crime as well as other crime-fighting equipment. SacRT will reimburse the City of Sacramento for these purchases, typically up to \$50,000 per fiscal year.

SacRT currently operates its Security Operations Center (SOC) out of SacPD's Real Time Crime Center (RTCC). The agreement authorizes the continued presence of SacRT's SOC in SacPD's RTCC, which is critical to SacRT's security operations.

If the Board approves the attached Resolution, the General Manager/CEO will be authorized to finalize an Agreement with the City of Sacramento for Peace Officer Assignment. Because the City and SacRT have not fully agreed to the terms of the Agreement, staff is asking that the Board delegate authority to finalize negotiations and execute the Agreement upon approval of the terms. Staff anticipates that the terms described herein will not fundamentally change.

Staff recommends that the Board delegate authority to the General Manager/CEO to finalize an Agreement with the City of Sacramento for Peace Officer Assignment on substantially the same terms described herein above.

Attachment 1

	Danianal	T	۸ ~		_		.I.	1				
Regional Transit Agreement - Cost Schedule												
Classification ¹		FTE		FY22		FY23		FY24		FY25		FY26
Police Officer		14	\$	3,275,709	\$	3,373,980	\$	3,475,199	\$	3,579,455	\$	3,686,839
Police Officer - Detective		2	\$	455,603	\$	469,271	\$	483,349	\$	497,850	\$	512,785
Police Sergeant		2	\$	512,470	\$	527,845	\$	543,680	\$	559,990	\$	576,790
Police Lieutenant		1	\$	294,611	\$	303,450	\$	312,553	\$	321,930	\$	331,588
Sub-Total			\$	4,538,394	\$	4,674,545	\$	4,814,782	\$	4,959,225	\$	5,108,002
Overtime - Police Officer and	d Detectives ²		\$	28,367	\$	29,218	\$	30,094	\$	30,997	\$	31,927
Overtime - Police Sergeant ³			\$	10,956	\$	11,285	\$	11,624	\$	11,972	\$	12,332
Acting Police Sergeant ⁴			\$	10,000	\$	10,000	\$	10,000	\$	10,000	\$	10,000
Verizon ⁵												
	\$785/month	12 months	\$	9,420	\$	9,703	\$	9,994	\$	10,293	\$	10,602
Tracker ⁵												
	\$216/year	1 Tracker	\$	216	\$	222	\$	229	\$	236	\$	243
Miscellaneous Technology ⁵												
			\$	50,000	\$	50,000	\$	50,000	\$	50,000	\$	50,000
Annual Contract Not to Exce	ed Amount		\$	4,647,353	\$	4,784,973	\$	4,926,723	\$	5,072,724	\$	5,223,106
							T	otal Contrac	t N	TE	\$	24,654,879

^{1 -} Estimates based on top step with max incentives and assumes 3% in annual increases due to contract negotiations and benefit cost increases. Billing will reflect actual rates and hours worked.

^{2 -} Includes Offiers and Detectives. Number of hours based on pre-COVID FY20 (July 2019 - March 2020) billed overtime at Officer top step rate. Billing will refelct actual rates and hours worked.

^{3 -} Number of hours based on pre-COVID FY20 (July 2019 - March 2020) billed overtime at top step rate. Billing will refelct actual rates and hours worked.

^{4 -} Annual not to exceed amount

^{5 -} Estimates based on current cost. Billing will reflect actual cost incurred.

Attachment 2

Regional Transit Agreement - Employee Rates of Compensation											
	•	Year 1 Year 2			Year 3	Year 4		Year 5			
		FY22		FY23	FY24		Y24 F			FY26	
Hourly Rates											
Police Officer	\$	112.49	\$	115.86	\$	119.34	\$	122.92	\$	126.61	
Police Officer - Detective	\$	109.52	\$	112.81	\$	116.19	\$	119.68	\$	123.27	
Police Sergeant	\$	123.19	\$	126.89	\$	130.69	\$	134.61	\$	138.65	
Police Lieutenant	\$	141.64	\$	145.89	\$	150.27	\$	154.77	\$	159.42	
Police Captain	\$	161.33	\$	166.17	\$	171.15	\$	176.29	\$	181.58	
Overtime Rate											
Police Officer	\$	101.31	\$	104.35	\$	107.48	\$	110.70	\$	114.03	
Police Officer - Detective	\$	98.37	\$	101.32	\$	104.36	\$	107.49	\$	110.72	
Police Sergeant	\$	114.13	\$	117.55	\$	121.08	\$	124.71	\$	128.45	

^{*} All rates are at top step and include max incentives. Billings will reflect actual costs.

RESOLUTION NO. 21-05-0045

Adopted by the Board of Directors of the Sacramento Regional Transit District on this date:

May 10, 2021

DELEGATING AUTHORITY TO THE GENERAL MANAGER/CEO TO NEGOTIATE AND EXECUTE THE AGREEMENT WITH THE CITY OF SACRAMENTO FOR PEACE OFFICER ASSIGNMENT

NOW, THEREFORE, BE IT HEREBY RESOLVED BY THE BOARD OF DIRECTORS OF THE SACRAMENTO REGIONAL TRANSIT DISTRICT AS FOLLOWS:

THAT, the Board hereby delegates authority to the General Manager/CEO to enter into the Agreement for Peace Officer Assignment, with the City of Sacramento on substantially the same terms as described in the Staff Report presented to the Board on May 10, 2021.

THAT, the Board hereby authorizes and directs the General Manager/CEO to execute said agreement upon successful completion of negotiations that result in an agreement containing substantially the same terms as described in the Staff Report presented to the Board on May 10, 2021.

	STEVE MILLER , Chair
ATTEST:	
HENRY LI, Secretary	
By: Cindy Brooks, Assistant Secretary	_



DATE: May 10, 2021

TO: Sacramento Regional Transit Board of Directors

FROM: Edna Stanley, VP, Light Rail Operations

SUBJ: AWARDING A CONTRACT FOR MAINTENANCE, REPAIR AND

RENTAL SERVICES FOR PARTS WASHING MACHINES TO SAFETY-

KLEEN SYSTEMS, INC.

RECOMMENDATION

Adopt the Attached Resolution.

RESULT OF RECOMMENDED ACTION

This action will provide for necessary maintenance, repair and rental services for Light Rail's parts washing machines for a 5-year term.

FISCAL IMPACT

The proposed contract is budgeted at \$152,285.80 for a 5-year term, of which \$1,000 is included in the FY 2021 Operating Budget. Future fiscal year estimated contract amounts are \$27,467.60 for FY 2022, \$28,467.26 for FY 2023, \$31,269.92 for FY 2024-2025, and \$32,811.10 for FY 2026, which will cover July 2025 through May 2026. These future amounts will be included in the operating budgets for each fiscal year.

DISCUSSION

SacRT's light rail facility has the need for a qualified contractor to provide rental and servicing of three small sink-type parts washing machines and maintenance and repair of a large (55-60 gallon) SacRT-owned parts washing machine. The most recent contract expired in October 2020. A Request for Quote (RFQ) solicitation was released for bid on March 11, 2021 and 1 responsive bid was received on March 31, 2021 from Safety-Kleen Systems, Inc. Staff anticipated that the bid amount would be under the \$150,000 threshold requiring use of an Invitation for Bid (IFB) rather than an RFQ. However, the bid received was slightly over \$150,000. The RFQ was publicly advertised using SacRT's PlanetBids system in the same manner as an IFB would have been, such that Staff does not believe the use of an RFQ affected the scope of the competition.

The rental price for the three smaller units includes all servicing and repair of the rental machines. The large SacRT-owned unit requires bi-monthly maintenance and repair services. These parts washing machines are essential for the safety and effective maintenance of light rail vehicles.

Staff recommends the Board award a Contract for Maintenance, Repair, and Rental Services for Parts Washing Machines to Safety-Kleen Systems, Inc. for an amount not to exceed \$152,285.80.

RESOLUTION NO. 21-05-0046

Adopted by the Board of Directors of the Sacramento Regional Transit District on this date:

May 10, 2021

AWARDING A CONTRACT FOR MAINTENANCE, REPAIR AND RENTAL SERVICES FOR PARTS WASHING MACHINES TO SAFETY-KLEEN SYSTEMS, INC.

NOW, THEREFORE, BE IT HEREBY RESOLVED BY THE BOARD OF DIRECTORS OF THE SACRAMENTO REGIONAL TRANSIT DISTRICT AS FOLLOWS:

THAT, the Contract between Sacramento Regional Transit District, therein referred to as "SacRT," and Safety-Kleen Systems, Inc. therein referred to as "Contractor," whereby Contractor agrees to provide maintenance, repair and rental services for parts washing machines, as further specified, for an amount not to exceed \$152,285.80 for a 5-year term, is hereby approved.

THAT, the Chair and General Manager/CEO are hereby authorized and directed to execute said Contract.

	STEVE MILLER, Chair
ATTEST:	
HENRY LI, Secretary	
By:	_



DATE: May 10, 2021

TO: Sacramento Regional Transit Board of Directors

FROM: Brent Bernegger, VP, Finance/CFO

SUBJ: FIFTH AMENDMENT TO FY 2021 CAPITAL BUDGET

RECOMMENDATION

Adopt the Attached Resolution.

RESULT OF RECOMMENDED ACTION

Approval of the Fifth Amendment would increase the Fiscal Year (FY) 21 Capital Budget by \$238,536,851 for various capital projects as outlined below and allow staff to request federal, state and local funding to complete the projects.

FISCAL IMPACT

Approval of the Fifth Amendment would increase the FY 21 Capital Budget by \$238,536,851 for various capital projects as outlined below. This action does not imply funding is available for the projects; however, without approval, requesting funding for the projects is prohibited.

DISCUSSION

The original FY 21 Capital Budget was \$195,819,125. The first amendment approved by the Board in October increased the capital budget by \$6,626,733 to \$202,445,858. The second amendment approved by the Board in December 2020, increased the capital budget by \$872,154 to \$203,318,012. The third amendment approved by the Board in January 2021, increased the capital budget by \$7,623,000 to \$210,941,012. The fourth amendment approved by the Board in April 2021, increased the capital budget by \$3,192,428 to \$214,133,440. The fifth amendment presented today will increase the capital budget by \$238,536,851 to \$526,770,291.

SacRT's annual budgeting process includes Board adoption of a budget that reflects SacRT's expected funding at the time of preparation. Periodically, changes to funding sources, funding amounts, or SacRT's priorities require revisions to the budget. Staff has identified necessary revisions as described below.

1225 R Street – Electric & Mechanical Upgrade (F034) - \$570,000: Award a construction contract to upgrade the electrical service and the mechanical service for 1225 R Street. The upgrade will allow for a potential future move of the Security

- Operation Center (SOC) to 1225 R Street, relocation of the customer service area and upgrade to the UPS and air conditioning in the IT Equipment Room.
- SacRT Go Vehicles Replacement (P013) \$2,600,000: Purchase 20 vehicles to use in SacRT GO service to replace the existing (2011/2012) vehicles that were returned to SacRT from Paratransit, Inc. These will replace 20 of the 40 vehicles that have exceeded their useful service life by more than double. The (2011/2012) cutaways are costly to operate and maintain due to major system repairs and major component replacements such as engines, transmissions and wheelchair lifts.
- SmaRT Ride Vehicle Replacement (P014) \$1,525,000: Purchase 10 microtransit vehicles to replace the 11 (2016) cutaways. These vehicles will reach their useful service life in the current calendar year.
- South Area BMF (F034) \$70,725,000: Needs assessment, environmental assessment, acquisition of property, design, build, purchase equipment, moving expenses for a phased build out of new bus maintenance facility. Phase 1: 50K SF building, 7.5 acres Full build out: 80KSF, 12 acres.
- Non-Revenue Police Vehicle Replacement (G239) \$1,480,000: Replace the 4 (2009), 3 (2011) and 6 (2014) Ford Crown Victoria patrol vehicles. Total project will allow for the replacement of these 13 vehicles and add 3 additional vehicles for a total of 16 new vehicles to the fleet. Police Services has requested a change of vehicle type to a heavier duty SUV, the Chevrolet Tahoe is available through a government cooperative contract, this will improve officer safety and comfort as well as provide more room for the additional equipment needed.
- Replacement New Low-Floor LRVs (40) (R100) \$235,736,851: The current project has sufficient authorized budget to purchase thirteen (13) low-floor light rail vehicles (LRVs) for which SacRT has already secured funding. This request increases the capital budget for this project by \$161,636,851 to \$235,736,851. There are a number of grant opportunities in the near future which would allow SacRT to request funding for additional LRVs. This requested increase in budget will cover the costs of an additional twenty-seven (27) LRVs. These additional LRVs will be distributed as appropriate between the Gold and Blue lines.

RESOLUTION NO. 21-05-0047

Adopted by the Board of Directors of the Sacramento Regional Transit District on this date:

May 10, 2021

FIFTH AMENDMENT TO FY 2021 CAPITAL BUDGET

NOW, THEREFORE, BE IT HEREBY RESOLVED BY THE BOARD OF DIRECTORS OF THE SACRAMENTO REGIONAL TRANSIT DISTRICT AS FOLLOWS:

THAT, the Board hereby approves the Fifth Amendment to the Fiscal Year 2021 Capital Budget as set out in Exhibit A.

	STEVE MILLER, Chair
ATTEST:	
HENRY LI, Secretary	
Ву:	
Cindy Brooks, Assistant Secretary	

Exhibit A: Summary of Amendment #5 changes to FY21 Capital Budget

					FY21 Ca	pital Budget			
ID	Project Name	FY21 Budget	FY21 Budget with Amend 1		Federal	State	Local	TBD	Fund Source
F034	1225 R Street - Electric & Mechanical Upgrade	0	570,000	570,000	0	0	570,000	0	Funding will partially come from projects already funded including F031 and T062
P013	SacRT Go Vehicles Replacement	0	2,600,000	2,600,000			2,600,000	0	Funding from Measure A CTSA Capital Project Program
P014	SmaRT Ride Vehicle Replacement	0	1,525,000	1,525,000			260,000	1,265,000	Funding from Measure A CTSA Capital Project Program
F035	South Area BMF	0	70,725,000	70,725,000				70,725,000	TBD
G239	Non-Revenue Police Vehicle Replacement		1,480,000	1,480,000				1,480,000	TBD
R100	Replacement New Low-Floor LRVs (40)		235,736,851	161,636,851	20,000,000			141,636,851	RAISE (Federal) and TBD
		\$ 74,100,000		\$ 238,536,851	\$ -	\$ -	\$ 3,430,000	\$ 215,106,851	\$ 526,770,291



DATE: May 10, 2021

TO: Sacramento Regional Transit Board of Directors

FROM: Laura Ham, VP, Planning and Engineering

SUBJ: CONDITIONALLY AWARDING A CONTRACT FOR 1225 R STREET

ELECTRICAL AND MECHANICAL UPGRADES TO STUDEBAKER

BROWN ELECTRIC, INC.

RECOMMENDATION

Adopt the Attached Resolution.

RESULT OF RECOMMENDED ACTION

Award of this Contract will provide the infrastructure upgrades needed for 1225 R Street.

FISCAL IMPACT

The bid amount for Contract for 1225 R Street Electrical and Mechanical Upgrades is \$500,000. The Contract includes work for both the Data Center Uninterruptible Power Supply (UPS) Runtime Increase Project and R Street Future Security Operation Center (SOC). The cost of this agreement is included in the Capital Budget amendment presented to the Board for approval this evening.

DISCUSSION

Sacramento Regional Transit District (SacRT) owns the property and building at 1225 R Street where the SacRT Customer Service Center is located. There are opportunities to use the building space for other purposes as well; however, the building has reached its maximum electrical power capacity and there is no room for additional uses without upgrading the existing electrical and mechanical systems. For example, SacRT would like to have the option for move the SOC to 1225 R Street. The relocated SOC would include Information Technology (IT) components consisting of system servers, network switches, workstations, and a video wall consisting of multiple display units that collectively display both graphic images and standard video images.

SacRT would also like to upgrade the UPS in the existing IT Equipment Room within the building. UPS systems are a critical component to data center backup power. Without them, power fluctuations and outages can take down business applications, damage hardware and ultimately interrupt SacRT core business services. The IT Equipment Room at the 1225 R Street location serves as the main data center for SacRT and, as such, contains much of the server hardware, software and storage supporting critical SacRT operations.

The upgrade to the UPS is necessary to eliminate the risk associated with rolling brownouts such as those experienced in 2019, which caused the existing UPS storage to completely deplete and triggered total equipment shut down in an unplanned manner also known as a "crash". Once IT staff arrived onsite and began recovery activities, it took a total of 18 hours of continuous work to restore all services. During this time, many core business systems were unavailable. The UPS upgrade will greatly reduce the possibility of this scenario happening again. Along with the UPS upgrade, an HVAC upgrade will also be installed to accommodate the additional server and UPS heating loads.

Engineering plans and technical specifications necessary for the following infrastructure upgrades were developed and included in an Invitation for Bid released on PlanetBids on January 29, 2021:

- 1. Install a new electrical panel fed from the existing switchboard to serve new power for the workstations and video wall for a future SOC and power drops to the cubicles in the relocated Customer Service Area.
- 2. Install a new electrical feed from the existing switchboard to a new UPS in the IT Equipment Room.
- 3. Install a new UPS in the IT Equipment Room.
- 4. Install new HVAC equipment in the IT Equipment Room.
- 5. Install new conduit to all communication devices.

The other IT components and video wall will be procured separately.

On February 19, 2021, the following bids were received:

<u>Bidder</u>	Bid Amount
Division 5-15, A California Corporation (deemed non-responsive)	\$349,500
Studebaker Brown Electric Inc	\$500,000
Shane Brown Electric	\$576,000
Bockmon & Woody Electric Co., Inc	\$639,900

Staff determined the bid from Division 5-15, A California Corporation was non-responsive. Therefore, the amount of the lowest responsive and responsible bidder is \$500,000 which is above the Engineer's Estimate of \$375,000. Staff has determined that, based on the current high demands within construction industry and comparison to the other bids, the price is fair and reasonable.

Staff recommends conditionally awarding the Contract for 1225 R Street Electrical and Mechanical Improvements to Studebaker Brown Electric Inc. for an amount not to exceed \$500,000 contingent upon receiving no protests.

RESOLUTION NO. 21-05-0048

Adopted by the Board of Directors of the Sacramento Regional Transit District on this date:

May 10, 2021

CONDITIONALLY AWARDING CONTRACT FOR 1225 R STREET ELECTRICAL AND MECHANICAL UPGRADES TO STUDEBAKER BROWN ELECTRIC, INC.

NOW, THEREFORE, BE IT HEREBY RESOLVED BY THE BOARD OF DIRECTORS OF THE SACRAMENTO REGIONAL TRANSIT DISTRICT AS FOLLOWS:

THAT, the Contract for 1225 R Street Electrical and Mechanical Upgrades by and between the Sacramento Regional Transit District, therein referred to as "SacRT," and Studebaker Brown Electric Inc., therein referred to as "Contractor," whereby Contractor agrees to perform all work, as further specified therein, for an amount not to exceed \$500,000 is hereby approved, conditioned on no protests being received prior to expiration of the protest period.

THAT, the Chair and General Manager/CEO are hereby authorized and directed to execute the foregoing Contract upon occurrence of the foregoing condition.

	<u></u>
	STEVE MILLER, Chair
ATTEST:	
HENRY LI, Secretary	
By: Cindy Brooks, Assistant Secretary	_



DATE: May 10, 2021

TO: Sacramento Regional Transit Board of Directors

FROM: Laura Ham, VP, Planning and Engineering

SUBJ: APPROVING THE HIGH CAPACITY BUS CORRIDOR STUDY

RECOMMENDATION

Adopt the Attached Resolution.

RESULT OF RECOMMENDED ACTION

Approves the High-Capacity Bus Corridor Study for the Capital Region.

FISCAL IMPACT

No fiscal impact.

DISCUSSION

Background

SacRT was awarded a Caltrans Sustainable Communities Planning Grant in October 2018 in the amount of \$265,000 to fund the High Capacity Bus Study for the Capital Region and start the early planning for potential "Bus Rapid Transit (BRT)" referred to as High Capacity Transit. This was a follow-up to the work completed during the development of the SacRT Forward bus network in which staff would identify corridors best suited for High Capacity Transit improvements. SacRT contracted with WSP, Inc., Nelson Nygaard, TransPro and Walk Sacramento to assist staff in the plan development. Work on the project commenced in October 2019.

There have been many community discussions revolving around potential BRT in the region. In fact, there have been numerous planning efforts taken to lay the foundation. The work completed in 2009 for the Transit Action Plan laid out nearly a dozen corridors for potential "hi-bus service." SacRT staff also worked with County staff to include high capacity transit corridors in the County's Transportation Development Fee Program (SCTDF), which was updated in 2018. The SCTDF program reserves developer fees collected in the unincorporated County where SacRT has identified high demand corridors throughout the service area where frequent "high bus" service should be implemented over the next 30 to 35 years; the funding will support capital improvements associated with high frequency service. High frequency service was also a focus of the SacRT Forward project, which was a major redesign of the District's bus network implemented in September 2019. Through this effort staff developed a high frequency

network, where 15-minute or better frequency was identified in corridors that lend themselves to support these frequency improvements. The SacRT Forward improvements were strictly operational in nature and did not consider capital improvements. In coordination with SacRT, the Sacramento Area Council of Governments (SACOG) included high capacity corridors in the update to the Metropolitan Transportation Plan. Staff has also worked closely with the City of Sacramento to include SacRT's high frequency corridors in their General Plan update. We are also coordinating with Sacramento County, Rancho Cordova, Citrus Heights and Folsom staff.

Public Outreach

Public outreach and participation were an integral part of SacRT's project and was captured in several different formats. Staff conducted an onboard survey on nine routes on the studied corridors. Staff also conducted an online survey. In total SacRT received over 600 survey responses. Staff held an online public workshop, where 45 interested parties were in attendance representing a wide cross section of our community. Staff also conducted stakeholder interviews, reaching out to business associations, neighborhood associations and community groups. Feedback from riders was overall very positive towards SacRT service. Over 84% said they were satisfied with current service, around 90% said they felt safe riding on the bus. However, riders did share the top three things they would like to see improved. Those improvements include more frequency, buses arriving on time and later service hours. Stockton Blvd. and Watt Ave. received the most interest from participants. Another major theme from riders was improving conditions for those waiting on the bus and access to get to bus stops. Sidewalks, ADA accessibility, connectivity, lighting and shelter were all very important as highlighted by participants. The public outreach summary can be found in Attachment 1.

Analysis

SacRT's analysis focused on five corridors that were determined to be most likely to progress in the next 10 years and, therefore, most logical to progress planning for these corridors. The corridors are Watt Ave., Florin Road, El Camino, Arden Way and Sunrise Blvd. Stockton Blvd. was examined separately in the Stockton Blvd Conceptual Plan (April 2020) (Attachment 2). The team used Swiftly to closely look at the operational characteristics of each corridor. This included identifying average transit speeds, where delays are occurring and ridership along the corridors. Staff also worked with local jurisdictions to look at land use and zoning, as well as future development plans along the corridors to evaluate compatibility of implementing BRT. Land use will play an important role in the success of higher capacity transit along a given corridor and feasibility of true BRT and Staff must continue to work with our local partners to encourage land use that support the transit investments.

Results

The analysis shows that we should approach SacRT's BRT system planning by developing a tiered approach to further develop corridors for future BRT service. This would include pre-high capacity bus improvements. These would be short-term spot improvements to build bus stop pads, add shelters, connect sidewalks at short distances, add lighting and display real time bus information. In the medium to long term, SacRT would develop each corridor on a tiered approach and phase improvements on segments within given corridors.

Staff recommends that the Board approves and adopts the High-Capacity Bus Corridor Study for the Capital Region and directs staff to move forward with the report. Specifically, the report recommends that SacRT:

- Move forward with Stockton Blvd. Enhanced Corridor Planning Efforts
- Seek funding to further define specific, tiered improvements on corridors
- Provide for additional public involvement
- Create a capital project to include BRT improvements in the District's Capital Improvement Program
- Coordinate with local jurisdictions, SACOG and Caltrans where appropriate

Attachment 1

SacRT High Capacity Bus Service Study Outreach Summary

Between December 2019 and December 2020, WALKSacramento, in partnership with Sacramento Regional Transit (SacRT), completed three major outreach efforts: a series of stakeholder interviews, an online survey focused on high capacity bus service strategies, and a virtual public workshop. Community members were also invited to submit comments via email at any point throughout the study period. Outreach efforts generally sought to engage the public in the planning process, share project information, and gather feedback on high capacity bus service priorities and opportunities. A brief summary of each of the outreach efforts is included below.

I. Stakeholder Interviews

Stakeholder interviews were conducted in two rounds and targeted a variety of stakeholders located along the five study corridors (Arden Way, Florin Road, Stockton Boulevard, Sunrise Boulevard, and Watt Avenue). The questions sought to gather more detailed information on preferences, opportunities, concerns, and other considerations for high capacity bus service.

The first round of interviews was held from mid-December 2019 through March 2020 and focused on engaging neighborhood associations, business associations, and community-based organizations. A total of 11 interviews were conducted, including two neighborhood associations, three business associations, and six community-based organizations.

The second round of interviews were held during December 2020 and primarily focused on engaging additional neighborhood associations and transportation staff from school districts whose jurisdictions included a portion of at least one of the five corridors. A total of six additional interviews were conducted, including three neighborhood associations and three school districts.

Key Takeaways

- Overall, major themes included transit reliability, system connectivity, safety, improved bus stop amenities, and accessibility for people with disabilities and older adults.
- Corridor-Specific Opportunities
 - On Arden Way, major priorities included improved pedestrian and cyclist access to stops, connected sidewalk networks, and expanded transit services.
 - On Florin Road, major priorities included alleviating traffic congestion, bus stop maintenance and amenities, improved pedestrian and cyclist access to stops, and expanded infrastructure for microtransit.
 - On Stockton Boulevard, major priorities included access to fresh food and employment centers, decreased trip times, expanded evening service, and enhanced bicycle facilities.

- On Sunrise Boulevard, major priorities included higher frequency bus service to alleviate congestion, improved access to fresh food, and closing first and last mile gaps.
- On Watt Avenue, major priorities included improved multimodal connections (particularly bus and light rail), bus stop maintenance, and smoother bus loading and layovers.

II. Online Survey

An online survey was developed in the fall of 2020 with the goal of identifying opportunities to improve bus service along congested corridors. The survey included a series of 14 questions focused on understanding priorities for improved bus service, existing challenges with bus routes along congested corridors, and preferences for different types of high capacity strategies. The survey was distributed through the project website, e-newsletters, and email communications to community partners along the five study corridors. In total, 120 responses were collected during the survey period, which began October 7, 2020 and ended November 20, 2020.

Key Takeaways:

- Top priorities included higher frequency bus service, reliable schedules, and improving travel times while on the bus.
- Preferred types of improvements included dedicated bus lanes, traffic signal priority and short bus lanes, and route alignment/straightening.
- Additional comments included a desire for direct access to popular destinations (i.e. medical facilities, shopping, entertainment), accessibility for people with disabilities and older adults, improved service in low-income and Environmental Justice communities, and improved system connectivity.

III. Virtual Public Workshop

A public workshop for SacRT's High Capacity Bus Service Study was held via Zoom on Wednesday, October 21, 2020 facilitated by project team members from WALKSacramento, SacRT, WSP, and Nelson/Nygaard. The workshop was intended to increase knowledge and understanding of high capacity bus service strategies; understand current barriers for using bus service and the types of improvements that would make it more attractive; and understand priority corridors and priority segments along those corridors. In total, there were 46 participants who represented a wide range of interests, including SacRT riders, local government agencies, and community organizations.

Key Takeaways:

- Out of the five corridors, Watt Avenue and Stockton Boulevard received the most interest for high capacity bus service improvements.
- Top considerations for improving bus service included frequency, reliability, and pedestrian access.
- Top priorities for improving the overall transit experience included bus shelters; separate, clearly designated high capacity bus service stops; and accessibility, particularly for riders who have mobility disabilities or are blind or low-vision.

IV. Email Submissions

Two community members submitted comments via email during the study period. The two comments were generally concerned with improving the study's process and methods, including consulting past studies by SacRT and conducting origin-destination survey research to improve route planning.

SacRT High Capacity Corridor Study Stakeholder Interview Executive Summary

A series of initial Phase 1 stakeholder interviews were held for the Sacramento Regional Transit High Capacity Bus Service Study from mid-December 2019 through March 2020 with 11 community-based organizations (CBO's), business associations, and neighborhood associations. A second round of interviews was conducted from December 2020 through January 2021 with three school districts and three additional neighborhood associations. These interviews were a critical component of the public engagement, as they provided an opportunity to introduce the project to key stakeholders, identify goals and outcomes, and gather important information on existing challenges and priorities. The list of stakeholders interviewed is below. Feedback from each organization has been compiled into stakeholder profiles further in this report, which are organized alphabetically.

Neighborhood Associations	Business Associations	Community-Based Organizations	School Districts
 Anatolia Neighborhood Association Golf Course Terrace Estates Meadowview Neighborhood Association Rosemont Community Association Sunrise Oaks Neighborhood Association 	 80-Watt Improvement District McClellan Park Transportation Management Authority Florin Road Partnership 	 Asian Resources Mutual Housing Resources for Independent Living Ridership for the Masses Sacramento Transit Riders Union Society for the Blind 	 Elk Grove Unified School District Sacramento City Unified School District Twin Rivers Unified School District

The interviews were generally 30 to 45 minutes long, and to ensure consistency 9 questions were developed to be asked of all participants. The questions sought to gather more detailed information on preferences, opportunities, concerns, and other considerations around the five corridors being studied (Arden Way, Florin Road, Stockton Boulevard, Sunrise Boulevard, and Watt Avenue). Although most organizations focused their comments on one or two specific corridors, some organizations were able to speak on broader factors shared across the five corridors. A number of themes arose as priorities for this project to address, including:

Reliability:

- Buses don't always have frequent service and riders may have to wait 30 minutes or longer for another bus.
- Operational hours aren't convenient for school, weekend and evening work schedules, or social
 activities. There is a greater transit need during off-peak hours, particularly during the COVID-19
 pandemic when many essential workers have experienced shifts in normal work schedules.
- Public transit trips along congested corridors take 2 or 3 times longer than if traveled on a vehicle due to frequent stops for on/off-boarding.
- There are some bus only lanes, yet the segments are too short to notice a change in travel time.

Connectivity:

- The five corridors provide great connections to the different light rail lines (Blue, Gold, Green), interstate highways (I-80, I-50, I-5 and Highway 99), and provide access to essential goods and services, as well as employment centers along their routes.
- Residents are being displaced from their homes due to rising housing costs and frequently find themselves moving into areas that have limited access to public transit services.
- Access to jobs, shopping centers, schools, and medical facilities are a high priority for high capacity bus service.

Amenities:

- A lack of shelters systemwide creates an uncomfortable transit experience as people often have to wait for long periods of times at stops while exposed to the elements, especially during hotter months.
- People who are blind and low vision need bus stops to be distinguishable through strategies such as large print, scannable audio, digital readers, brail, and universal signs (shapes identification similar to triangle/circle for restrooms) that signal to an individual that they are at a transit stop.
- Placement of real time route signs, similar to those found at light rail stations with departure and arrival time would help riders plan their trips better. More people own electronic devices that require Wi-Fi access and charging ports.

Accessibility:

- Access to bus stops is often limited, especially for people with mobility disabilities. Sidewalks are narrow, lack curb cuts, are nonexistent along some segments, and have blockages such as utility poles that limit access for people using wheelchairs and mobility devices.
- Bus stops are difficult to access by foot or bike due to unsafe pedestrian and bicycle facilities, including sidewalk gaps, lack of bike lanes, and lack of secure bike parking.
- Overcrowding on buses is an issue, particularly on congested corridors and during school commute times.

Safety:

- Many students rely on SacRT to get to and from school and primarily travel alone. Parents are
 concerned for their children's safety at stops and on the bus, especially when routes require
 several transfers and there is an increased likelihood of their child getting lost.
- Riders do not feel safe when accessing stops located at major intersections and along corridors due to high traffic volumes, aggressive drivers, and lack of adequate pedestrian facilities.
- Threats to personal safety at bus stops, such as harassment and theft, is a concern for riders, particularly when there are prolonged wait times during off-peak hours.
- Lack of hand sanitizer dispensers on buses, manual doors, and front-boarding have created health concerns on buses and at stops for riders, particularly during COVID-19.

Corridor-Specific Priorities and Opportunities

Arden Way:

Residents along the Arden Way corridor don't use transit very often even though this corridor provides connections to a lot of retail centers. Many households only have one car, but rather than taking the bus residents adjust their schedules and coordinate around the one car. Arden Way is a high-speed arterial where residents need to cross 11 lanes of traffic, which discourages individuals from walking, biking, or using public transit. Transit services need to be expanded, connectivity to bus stops require enhancements, and the amount of sidewalk gaps along the route need to be eliminated.

Florin Road:

People drive to the Florin light rail station, Highway 99, Southgate Plaza and Florin Towne Center, and Luther Burbank High School, creating congestion for commuters along Florin Road on a daily basis. Besides traffic congestion, Florin Road has poor pedestrian and bicycle connections to transit stops, with minimal pedestrian crossing facilities and bike facilities that feel unsafe next to high speed traffic. There is a high need for microtransit to be extended to the 65th Street transfer station at Florin Mall. Bus stop vandalism is frequent and bus stops often lack adequate facilities such as seating or are placed in areas that are difficult for the elderly and people with disabilities to access. Improvements to support traffic calming, access to bus stops, and safe and well-maintained bus shelters are recommended.

Stockton Boulevard:

Accessing fresh food and employment centers are a priority for those traveling along Stockton Boulevard, yet the length of transit rides, as well as limited evening hours, play a significant barrier that limits the ability of residents to rely on public transit. Improving the corridor by enhancing bike facilities to feel safer, placing bus only lanes, and incorporating Bus Rapid Transit or increased bus frequencies would be desirable.

Sunrise Boulevard:

There is interest in increased bus service along Sunrise Boulevard to alleviate vehicle congestion for motorists traveling north to access key retail destinations. Access to fresh food locations is a key destination for many pedestrians, yet there are noticeable first mile and last mile accessibility gaps, particularly in the Fair Oaks and Citrus Heights areas. Prioritizing high capacity improvements at the Sunrise Mall Transit Center Greenback Lane and Arcadia Drive provides a tremendous opportunity for improving multimodal connectivity throughout the County.

Watt Avenue:

The Watt/I-80 station is a major transit connection for people traveling by both bus and light rail. Watt Avenue is seen as an important transportation corridor, with potential to increase multi-modal functionality and improve access for residents and visitors traveling to the corridor or elsewhere along the corridor. Furthermore, affordable housing development and industry growth along the corridor have potential to create new demand for public transit service. Concerns about crime and human trafficking create a perception that using transit is unsafe, with poor maintenance of bus stops contributing to these personal safety concerns. Bus loading and layovers are another concern, as buses do not have dedicated pull-outs along Watt Avenue and currently block traffic and driveways.

Stakeholder Profile: 80 Watt Improvement District

What Corridor(s) They Represent

Watt Avenue

Who They Are

The 80 Watt Improvement District is a Property and Business Improvement District with the goal of improving quality of life along the Watt Avenue corridor in the North Highlands community. Currently, the district's boundaries encompass the area between Watt Avenue, Roseville Road, and Longview Drive. The district provides services including maintenance, capital improvements, marketing and advocacy, and security for properties and businesses. Since 2015, the district has helped reduce crime by 41%. In addition to these services, the district focuses on economic development, beautification, and ensuring that businesses are accessible, clean, and safe for employees and customers.

Existing Conditions and Challenges

Watt Avenue is a heavily traveled commuter corridor, with the district estimating approximately 1.4 million vehicles traveling along the corridor per year. Additionally, the Watt/I-80 station is a major transit connection for people traveling by both bus and light rail. Major transit stops along Watt Avenue include the Watt/I-80 station, the bus stop at Safe Credit Union, and the bus stop at Walmart. Transit users tend to walk from nearby residential areas or come to the corridor from elsewhere by bus or light rail transfers. Personal safety is one of the biggest barriers for people using transit on Watt Avenue. Concerns about crime and human trafficking create a perception that using transit is unsafe. Lack of maintenance of bus stops contributes to these personal safety concerns. Bus loading and layovers are another concern, as buses do not have dedicated pull-outs along Watt Avenue and currently block traffic and driveways. Pedestrians often cross outside of crosswalks on Watt Avenue due to long distances between crosswalks, however recent installation of fencing in medians has helped address this issue.

Priorities and Opportunities

Watt Avenue is seen as an important transportation corridor, with potential to increase multi-modal functionality and improve access for residents and visitors traveling to the corridor or elsewhere along the corridor. Major destinations on Watt Avenue include restaurants near the Watt/I-80 station (such as Starbucks, Wendy's, and Chinese food restaurants), Walmart, and the Safe Credit Union. While there is not a lot of current retail along Watt Avenue, there are opportunities for transit to better serve employment centers and provide access to jobs and health services, such as dentist offices and the Department of Human Assistance. Additionally, Mercy Housing is in the process of developing an affordable housing complex on Watt Avenue which will provide future residents with access to nearby transit stops and other walkable destinations. The Sacramento Area Council of Governments also recently allocated funding for a bike path project to Roseville Road, which is both an opportunity for bike access to transit as well as an important consideration for safety between buses and bicyclists. Other considerations for increasing transit ridership include amenities such as lighting, trash cans, bike racks, and art or other placemaking elements. Benches and shade are important, but when implemented incorrectly or are unmaintained can attract negative activity. Education and improved perception of transit through marketing and transportation demand management campaigns can help incentivize ridership as well, particularly for businesses and employees.

Stakeholder Profile: Anatolia Neighborhood Association

What Corridor(s) They Represent

Sunrise Boulevard

Who They Are

The Anatolia Neighborhood Association represents the Anatolia neighborhood, a community in Rancho Cordova, CA. The neighborhood is located in the southern part of Rancho Cordova, between Sunrise Boulevard on the west and the Rancho Cordova Parkway on the east; and from Douglas Road on the north to the greenbelt on the south. Approximately 2,000 single-family detached homes, two elementary schools, and four community parks are located within the neighborhood boundaries.

Existing Conditions and Challenges

Currently, the neighborhood is situated in a location where it is difficult to access amenities and errands without a vehicle. While some residents do use Paratransit, the trip planning and time spent waiting is currently longer than using a personal vehicle. Most residents all have personal vehicles. Bus routes 175 and 176 do run through the neighborhood. The neighborhood association did express interest in increased service along Sunrise Boulevard to alleviate vehicle congestion for motorists traveling north to access key retail destinations along Sunrise Boulevard. In addition to businesses along Sunrise Boulevard, other popular destinations include Downtown Sacramento, the Sacramento International Airport, and the shopping centers at Folsom Boulevard and Blue Ravine Road.

Priorities and Opportunities

The Neighborhood Association expressed interest in increase service to employment centers as the highest priorities, followed by shopping centers and education centers. Improvements to bus stops such as shelters, WiFi, interactive scheduling maps, and bike parking are also desired.

Stakeholder Profile: Asian Resources

What Corridor(s) They Represent

- Stockton Boulevard
- Sunrise Boulevard
- Watt Avenue

Who They Are

Asian Resources was founded in 1980 with the purpose of assisting Southeast Asian refugees with English language services and job training. Asian Resources has since grown to support low income households, youth, and individuals with limited English proficiency to gain self-sufficiency. The organization has offices in Citrus Heights, Oak Park, and South Sacramento, and serves diverse communities with high Slavic, Middle Eastern, African American, Latinx, and Asian populations. Many of their clients rely on transit to access jobs and language development classes.

Existing Conditions and Challenges

Customers of Asian Resources primarily live in the neighborhoods around Stockton Boulevard in South Sacramento, Sunrise Boulevard in Citrus Heights, and Watt Avenue in North Highlands. Transit along Sunrise Boulevard and Watt Avenue is primarily used for getting to and from work, whereas transit along Stockton Boulevard is primarily used for accessing grocery stores and medical services such as the UC Davis hospital and other doctor's offices.

Transportation generally is often a challenge for customers trying to attend Asian Resources' classes. Many clients do not have access to a personal vehicle and rely on transit to get to class. However, one trip often takes a long time due to the need for bus transfers, with some trips necessitating three or four different bus routes. The amount of time it takes to use transit, as well as limited evening hours, are a significant barrier that limits the ability of residents to access employment opportunities and Asian Resources' language classes and job training services.

Lack of personal and traffic safety is another major concern, both when walking to a bus stop and waiting at the bus stop. Sidewalks along each of these corridors are narrow, and while bike lanes are present they do not feel safe to use. Drivers often use the bike lanes as turning lanes and do not yield to pedestrians, creating unsafe situations and near-misses.

Priorities and Opportunities

Asian Resources' clients have expressed interest in using transit more often if there were more routes, if routes ran more often and had extended evening hours, and if it was safer to access transit. Access to fresh food locations is a priority, especially for people traveling along Stockton Boulevard and Sunrise Boulevard. Other amenities and opportunities that would benefit the communities Asian Resources serves include converting to a clean bus fleet in order to improve air quality and increasing general education about how to use the transit system. Lowering fare costs would help improve access as well, as Asian Resources saw an increase of youth using the system when SacRT introduced free rides for students.

Stakeholder Profile: Elk Grove Unified School District

What Corridor(s) They Represent

- Florin Road
- Stockton Boulevard

Who They Are

Elk Grove Unified School District (EGUSD) covers the Southeast portion of Sacramento County and is the fifth largest school district in California, with 67 schools and an average annual enrollment of 63,000 students. While EGUSD offers transportation services directly to schools within the district, SacRT has become an integral transportation option for EGUSD students to get to school and other key destinations, such as shopping centers and work programs. SacRT's free student bus pass program has been highly successful in terms of making transit financially accessible and more familiar, as the program encourages students to get comfortable using transit from an earlier age.

Existing Conditions and Challenges

Due to budget policies under county guidelines, special education busing is the only type of busing that is required to receive funding. With projected budget cuts due to COVID-19, general education busing may not receive virtually any funding in the coming school years, making high capacity bus service critical for transporting students to and from school. There are two bus agencies within EGUSD: SacRT and E-Tran (the public transit system for the City of Elk Grove). Different bus service areas have resulted in a disconnected network for students and thus, coordination between the two agencies would be highly beneficial for overall system connectivity.

Students who live in the Anatolia neighborhood in Rancho Cordova as well as rural areas in the school district face the greatest transportation challenges as they have the longest commutes and the fewest transportation options. Additionally, students who live within walking and biking distance from schools in EGUSD face dangerous conditions related to unsafe pedestrian and cyclist facilities. Another major challenge for the district is chronic staffing shortages among school bus drivers due to stringent requirements for application, high level of responsibility, and comparatively low wages. Staffing shortages have contributed to unreliable bus service for students, causing great frustration for parents. However, EGUSD was able to create a mobile app for students and parents to track buses in real time, which helped improve trip planning.

Priorities and Opportunities

Due to the significant challenges EGUSD is facing related to reduced system capacity, SacRT has tremendous potential to address current and future gaps in service by closely collaborating with school district transportation staff and E-Tran to ensure students are able to safely and easily get to and from school and other destinations. Continuing to incentivize transit through free bus passes will be key to reducing barriers to accessing transit. SacRT can also address current and projected gaps in service by prioritizing access to students who live in Anatolia and rural areas within the district. Additional locations that would benefit students include shopping centers, work programs, community colleges, and continued education programs. Improving timeliness and reliability is most important for encouraging students and families to use transit.

Stakeholder Profile: Florin Road Partnership

What Corridor(s) They Represent

- Florin Road
- Stockton Boulevard

Who They Are

Florin Road Partnership was established in 1997 to revitalize the struggling shopping corridor along Florin Road. Florin Road Partnership (FRP) is one of the oldest PBID's in the Sacramento area. The FRP spans approximately 24.1 million square feet, encompasses more than 215 property owners, and over 400 merchants.

Existing Conditions and Challenges

The area within Florin Road Partnership currently has a few high capacity locations – Florin Station, Micro transit from Franklin Boulevard that extends to Florin Road, 65th Street transfer station. Riders within the FRP are frequently travel to Luther Burbank High School, Florin Road Bingo Hall, Florin Mall, social services, and the Farmers Market.

Traffic levels are the largest challenge for mobility within the FRP. There are minimal pedestrian crossing facilities, bike facilities, and there is a high need for microtransit to be extended to the 65th street transfer station at Florin Mall. Secondly, bus shelters require a high amount of maintenance. FRP maintains bus sites but vandalism is frequent and bus stops lack adequate facilities such as seating or are placed in areas where accessibility is a physical barrier for the elderly.

Priorities and Opportunities

Public safety is a top priority for riders and the FRP. FRP welcomes the exploration of a high capacity transit system but also identified many needed safety improvements that would better support bus passengers and encourage residents who currently drive to take the bus instead. Key improvements requested included 24-hour security and maintenance plans, WiFi and USB charging, physical improvements to support traffic calming and access to bus stops, safe and well-maintained bus shelters using Crime Prevention Through Environmental Design (CPTED) principles, and pedestrian and bicycle access with 8-80 design approaches in mind as critical improvements for a high capacity corridor.

Stakeholder Profile: Golf Course Terrace Estates Neighborhood Association

What Corridor(s) They Represent

Florin Road

Who They Are

Founded in 1991, the Golf Course Terrace Estate Neighborhood Association's (GCTENA) mission is to "enhance the livability and quality of the area by establishing and maintaining an open line of communication between the neighborhood, government agencies and other neighborhoods." Golf Course Terrace Estates is located in southwest Sacramento, bordered on the north by Executive Airport/47th Avenue and on the south by Florin Road. The neighborhood is adjacent to light rail and SacRT services, however, there is no longer service that directly enters the neighborhood. Transit is primarily utilized by lower-income residents of Golf Course Terrace Estates to access jobs.

Existing Conditions and Challenges

SacRT is currently not a convenient option for older adults and people with disabilities because bus stops are not located directly in the neighborhood and thus, are more difficult to access. In addition, bus stop conditions including lack of lighting, uneven pavement, floating bus stops, and vandalized/overturned benches contribute to an unsafe and unwelcoming environment. SmaRT Ride is frequently used by people who have challenges getting to bus or light rail stops, however, inconsistent pick-up locations make this service difficult to access. While greater SmaRT Ride van capacity is appreciated, especially during social distancing, some people have concerns surrounding cost effectiveness and carbon emissions when there are often only a few riders in the fleet's large vans. SacRT is also not a convenient option for people who work nontraditional hours (which has become more common during the COVID-19 pandemic) due to lack of service during off-peak periods or evenings and lack of proximity to stops. Workers may be able to use transit to get to work, however, existing schedules do not allow them to get back home and many have to pay for rideshare services. Health and safety concerns related to COVID-19 and crime pose additional barriers to accessing SacRT services. During the pandemic, lack of hand sanitizing dispensers on buses, front-boarding, and manual doors increase exposure to germs. In terms of personal safety, many riders feel unsafe when waiting at stops due to lack of lighting and security personnel.

Priorities and Opportunities

Improving connections between neighborhoods and stops via Paratransit and SmaRT Ride services and offering higher frequency service during evenings and off-peak hours are top priorities. There are additional opportunities for SmaRT ride in terms of diversifying (i.e. smaller cars) and electrifying the fleet to increase cost and energy efficiency. Service can also be improved by prioritizing key destinations in the area, including hospitals, grocery stores, community colleges, downtown, and other major corridors. Addressing health and safety concerns is another top priority and can be addressed through a variety of infrastructural improvements (i.e. increased lighting at stops) and amenities (i.e. onboard hand sanitizer dispensers). Bus stops can also be improved by offering amenities such as WiFi and charging ports, especially considering mobile phones and smart phones are required to access many of SacRT's services. Lastly, people enjoy the convenience of the Connect Card in terms of being able to easily reload it online and use it for various SacRT services, however, more options for people who do not have computer access to reload their cards are recommended, such as partnerships with local grocery stores.

Stakeholder Profile: McClellan Park TMA

What Corridor(s) They Represent

Watt Avenue

Who They Are

McClellan Business Park is comprised of 3,000 acres and is located on the former McClellan Air Force Base and now operates as a corporate community with 230 tenants including private companies, and state, federal, and local government agencies. The business park is located in North Sacramento. Within the business park is the McClellan Park Transportation Management Authority (TMA). The TMA provides alternative commute options including subsidies for transit passes and aims to increase employee transit ridership, carpool and vanpool use, bicycling, and walking for McClellan Park employees and employers.

Existing Conditions and Challenges

Route 26 current serves a large audience of riders access the business park. While route 26 does run through parts of the business park, over half of the 3,000-acre business park is not being served by transit. Additionally, the Watt I-80 and Roseville Station are major transit hubs for employees, however, walkability to the station is challenging and continuing concerns for public safety and cleanliness make transit use less desirable. Employees have requested instead for uber service to Roseville which is an added cost in addition to the \$55.00 transit subsidy already provided. Overall, the TMA consistently hears that convenience and extended time it takes to use the transit system is serving as a disincentive.

Priorities and Opportunities

McClellan Park is a major job center and expected to increase the number of employees working there. Providing High Capacity Transit opportunities along Watt Ave as well as more frequent service and connections to nearby light rail stations are major desires. Secondly, since Route 26 has changed routes through the business park, there are two shelters that are no longer in use. The TMA is working to request that these shelters be moved to current bus stops along with identifying additional shelter coverage needed at stops.

Stakeholder Profile: Meadowview Neighborhood Association

What Corridor(s) They Represent

Florin Road

Who They Are

The Meadowview Neighborhood Association was formed to provide residents of the Meadowview neighborhood in South Sacramento with updates on relevant information such as crime, safety, traffic, neighborhood beautification, youth activities, employment development, educational opportunities, vocational training, home ownership, and social services. Many Meadowview residents use buses to connect to light rail in order to access the downtown area and employment centers. Residents also use the new SmartRide service to circulate throughout the community.

Existing Conditions and Challenges

The Meadowview neighborhood is located approximately 10 miles south of the Sacramento downtown core, and residents often travel along main north/south corridors such as Stockton Boulevard, Franklin Boulevard, and Highway 99 to get to and from downtown. Florin Road is used to connect to these corridors as well as to light rail. Major transit destinations along Florin Road include retail shopping centers at Frankin Boulevard and Stockton Boulevard.

One of the challenges with using public transit is that it takes too long, so people choose to drive instead. Oftentimes, people will be waiting a long time at bus stops and can't tell how long their trip will take due to lack of real-time signage. Personal safety is another concern, especially for students. While SacRT recently made fares free for students, many parents do not feel comfortable letting their students ride without adult supervision, especially for children in elementary and middle school. Pedestrian safety and comfort is another challenge for accessing transit on Florin Road. Lack of tree canopy makes walking uncomfortable in hot weather, and poor maintenance of overgrown landscaping blocks bus signage and visibility of pedestrians approaching crosswalks. New mobility devices such as e-bikes and scooters, while beneficial, often block sidewalks and make it difficult for older adults and people with mobility disabilities to safely navigate already narrow sidewalks.

Priorities and Opportunities

Bus-only lanes may help encourage more people to ride the bus because it would provide a faster alternative to the high amounts of car traffic on Florin Road, Stockton Boulevard, and Franklin Boulevard. Bus-only lanes may also help improve onboarding safety for riders and reduce congestion that is caused by cars waiting for buses to load. In tandem with bus only lanes, increasing the frequency of routes would be desired, even if they are only increased during rush hour traffic. Amenities such as bus shelters would help improve comfort while waiting for buses, particularly in hot summers and wet winters. Real time signage at bus stops would be beneficial for riders who cannot afford internet access. Additionally, there are more people with smart devices or with equipment like mobility chairs who are in need of charging, so power outlets and USB charging stations would be other great amenities. Continuing to provide incentives such as discounted and free fares for older adults and young populations can help promote ridership as well. Greater education and messaging around climate change can further demonstrate to community members about how riding public transit reduces climate emissions and improves air quality.

Stakeholder Profile: Mutual Housing

What Corridor(s) They Represent

- Arden Way
- Florin Road
- Stockton Boulevard
- Watt Avenue

Who They Are

Mutual Housing develops and operates housing sites in Sacramento and Yolo counties, with a focus on sustainable, affordable housing. In total, Mutual Housing sites include over 1,100 households with over 3,600 residents, about half of whom are children. Beyond housing development, Mutual Housing also focuses on leadership development, community advocacy, community-building, and program delivery. Many residents don't have access to reliable transportation and need to use transit to access jobs, healthcare, and other services. For this reason, Mutual Housing recognizes the importance of pairing affordable housing near transit and considers transit access when developing proposals and seeking funding.

Existing Conditions and Challenges

In general, limited frequency of bus service, long trip times, and cleanliness and personal safety perceptions are barriers for Mutual Housing residents when using transit. Narrow sidewalks make walking to bus stops a challenge, especially for families, and crossings near bus stops are unsafe. Residents often have to walk far distances in order to access the nearest bus stop.

In South Sacramento, residents often use transit along Florin Road or Stockton Boulevard to access the Walmart on Florin and other large shopping centers. In North Highlands, Walmart and the light rail stations are key destinations along Watt Avenue. Bus service has very long one-hour headways, which limits access to necessary destinations such as grocery stores. Residents in the Arden neighborhood don't use transit very often even though many households only have one car. Rather than taking the bus, residents adjust their schedules and coordinate around the one car.

Priorities and Opportunities

Higher frequency service was highlighted as a key opportunity for high capacity transit. Residents want to be able to access major daily destinations such as grocery stores, restaurants, parks, and doctors' appointments and hospitals. In particular, Kaiser in South Sacramento and Elk Grove were identified as medical centers that many residents currently access. Amenities such as bus shelters and seating would improve comfort for people using transit. Restrooms, especially at light rail stations, is another amenity that would improve the transit experience for riders making longer trips.

Stakeholder Profile: Resources for Independent Living

What Corridor(s) They Represent

• Systemwide

Who They Are

Resources for Independent Living (RIL) is a nonprofit organization that serves people with disabilities by assisting them to live independently. The primary services that they provide include peer counseling, housing assistance, advocacy, and connecting customers to assistive technology resources. Many of their customers don't own or possess a vehicle due to the economic cost or because they can't physically drive a vehicle, and therefore rely heavily on the current transit network to connect them to their desired destinations.

Existing Conditions and Challenges

Each of the five corridors serve as origin points for people accessing downtown Sacramento or other destinations by transit. There are many residential neighborhoods along those corridors that provide opportunities for ridership. People often use public transit along these corridors to travel to local restaurants, retail centers, places of worship, schools, employment, and hospitals.

RIL identified service frequency and fares as the largest challenges for people with disabilities. With the current housing crisis many of RIL's customers are being pushed to areas where they can afford to live, which are primarily less dense suburban areas with poor transit connections. This means that the amount of time it takes to complete a transit trip is two to three times longer than driving due to the need to make numerous transfers. Additionally, physical access to transit stops is a barrier. Sidewalks are narrow and inconsistent along these corridors, with barriers such as utility poles that made sidewalks almost inaccessible for individuals in wheelchairs and other mobility devices. While curb cuts exist at most intersections, there are still some gaps, particularly along Sunrise Boulevard. Walk push buttons are also difficult to access in many cases, as they are often set back out of arm distance.

Priorities and Opportunities

Overall, high capacity transit should aim to improve access to economic and educational opportunities. Higher frequencies and extended hours of operation are ideal to ensure that no route has less than a 30-minute headway and that late-night service is provided to accommodate jobs, education, and social activities. Destinations that RIL customers would like to access by transit include medical facilities such as Kaiser on Arden Way, grocery stores, and retail centers such as Arden Mall, Sunrise Mall, and shopping centers along Florin Road and Stockton Boulevard. Stockton Boulevard is a great candidate for Bus Rapid Transit, as it provides an opportunity to connect Elk Grove to downtown Sacramento. Along Watt Avenue, connections to the light rail stations at Watt/I-80 and Marconi provide the biggest opportunity for high capacity transit. Lowering fares is critical as costs are a prohibitive barrier for many riders. Greater reliability and frequency of service can help improve perception of transit and incentivize ridership. Other desirable amenities include bus shelters, real time arrival signage, bike parking, USB charging stations, and maps that are customized to reflect major destinations around bus stops.

Stakeholder Profile: Ridership for the Masses

What Corridor(s) They Represent

- Systemwide
- Watt Avenue

Who They Are

Ridership for the Masses focuses on providing transit information to riders, with emphasis on low-income residents, seniors, students, and people who rely on transit and active transportation rather than driving. In addition to keeping their members informed on transit-related issues, Ridership for the Masses advocates for on-time, affordable, safe, integrated and accessible public transportation for all in the Sacramento Region. Through their monthly newsletter, Ridership for the Masses has been able to engage with more than 3,000 families around transit concerns and priorities across the SacRT system, particularly along Watt Avenue.

Existing Conditions and Challenges

The Watt Avenue corridor generally serves as a starting point for many riders, with connections to the Gold and Blue light rail lines, Highway 50 and I-80, and McClellan Airport. People tend to use transit along Watt Avenue to connect to retail centers, schools, employment centers, and health care needs. A new Mercy Housing development is in progress along Watt Avenue, which will provide over 135 units for low-income households. Access to transit will be critical for tenants who may rely on public transit to commute to work.

Many of the current challenges for transit along Watt Avenue are related to accessing bus stops and light rail, including dysfunctional elevators at the Watt/I-80 station, narrow sidewalks, lack of sidewalks, and poorly maintained sidewalks. Additionally, lack of shelters at bus stops is a major concern. Poorly lit routes to bus stops along with litter and poor maintenance at bus stops contribute to personal safety concerns when using transit along Watt Avenue. While the current SmaRT Ride service has been beneficial for riders, it only covers a two mile stretch of Watt Avenue and provides limited connectivity to shopping and employment centers further west to Fulton Avenue or to Arden Fair Mall.

Priorities and Opportunities

As traffic along Watt Avenue increases, investment in transit will be critical to encourage mode shift away from single-occupancy vehicles. Expanding the current bus-only lane farther north and south on Watt Avenue would be beneficial to this effort. Additionally, Ridership for the Masses indicated that having more bus stops and shorter walks to bus stops would be preferable, especially for older adults who may have mobility challenges or who may be carrying heavy bags from shopping.

Other desired amenities at bus stops include shelters for protection from weather, charging ports that provide an opportunity for riders to charge their electronics devices, and real-time rider information to help with trip planning. Wider sidewalks along routes to bus stops and other pedestrian facilities such as curb extensions are priorities in order to accommodate riders who use wheelchairs and other mobility devices.

Stakeholder Profile: Rosemont Community Association

What Corridor(s) They Represent

Watt Avenue

Who They Are

The Rosemont Community Association has played an active role in the community since 1959. Rosemont is located between the City of Sacramento and the City of Rancho Cordova and it is one of the most diverse neighborhoods in Sacramento. As Rosemont is home to many blue-collar workers, SacRT plays a crucial role in connecting residents to jobs. However, ridership has appeared to decline since the advent of COVID-19. The community is also landlocked by rivers, so transit along the major corridors provides essential access to the rest of the county and greater Sacramento area.

Existing Conditions and Challenges

Convenience and reliability are the top barriers to accessing transit for residents. Long wait times, frequent transfers, and traffic congestion along Watt Avenue (especially south on Watt Avenue towards Jackson Boulevard where the lanes are reduced from three to two) contribute to unrealistic travel times for people to get to their destinations. Congestion is an issue in Rosemont especially because commuters avoid the freeways on their way from South Sacramento to access jobs in the northern parts of the county, primarily in Arden Arcade. Traffic safety when accessing bus stops is also a major concern. Aggressive drivers intentionally running red lights and speeding (particularly at the intersections of Watt Avenue, Kiefer Boulevard and Jackson Boulevard), unsafe crossings across major intersections, and sidewalk gaps create dangerous conditions for pedestrians when accessing bus stops. Lastly, a lack of bus shelters is a major deterrent to using transit, especially during periods of inclement weather such as extreme heat and rain.

Priorities and Opportunities

Riders and residents in the Rosemont area are generally interested in using transit more often due to the various health and environmental benefits, but face significant barriers to safety and convenience. To address concerns related to convenience and reliability, a system-wide goal of 15-minute wait times is recommended. This could be achieved through a variety of strategies, such as bus-only lanes, higher frequency of buses, and signal priority at intersections. When there are delays, timely alerts through a mobile app would be a valuable resource for riders. Successful examples of high-capacity transit in Europe and South America can be used as models for inspiration. Promoting safety of riders is another top priority. Traffic calming measures such as speed bumps and improved pedestrian infrastructure such as continuous sidewalks and high-visibility crosswalks will be key to ensuring riders can safely access stops. Transit use can be further encouraged by providing direct access to key destinations along the corridors, such as jobs in Arden Arcade and Rancho Cordova, shopping centers, and medical facilities. Improved bus stop amenities, including shelters, WiFi, and charging stations are desired to improve the overall transit experience.

Stakeholder Profile: Sacramento City Unified School District

What Corridor(s) They Represent

- Florin Road
- Stockton Boulevard

Who They Are

Sacramento City Unified School District (SCUSD) is a school district within the City of Sacramento, primarily serving neighborhoods south of the American River. SCUSD is the eleventh largest school district in California, with an annual average of 47,900 students across 81 schools. SacRT plays a crucial role in addressing students' transportation needs in SCUSD, particularly for general education students, as district bus service is reserved primarily for special education students.

Existing Conditions and Challenges

Aside from getting to school, students use SacRT to access jobs (particularly in the retail corridors along Florin Road), community centers where after school activities are provided, and the Arden Fair Mall, which is the only major shopping center in the area. However, required transfers within the SacRT system and across other modes such as light rail make it challenging to access these destinations. Personal safety is another major barrier for students. Students often encounter dangerous conditions when accessing transit, particularly when crossing major intersections, railroad tracks, or divided highways. Those who use the bus are often intimidated by strangers at and along routes to bus stops. This is particularly concerning for parents as the majority of students ride the bus by themselves. Aside from safety, variations in schedules throughout the week make it difficult for students to get to school on time or on a consistent basis. Service is also impacted by high levels of traffic, especially along Florin Road, which can become very congested and results in crowded buses. Crowding not only causes students to wait for less crowded buses, but it also presents a significant challenge for students with accessibility needs because there are a limited number of wheelchair accessible seats on each bus. For this reason, SacRT is not typically a viable option for most students who use mobility devices to get to school.

Priorities and Opportunities

Continuing to provide free bus passes to students will be key to ensuring transit is financially accessible. Without such incentives, RT is not a possibility for many students. To improve school commuting, potential programming to group students together at stops and on buses could alleviate concerns related to safety. As reliability is a top priority, bus schedules, particularly for routes that stop at schools, should have consistent departure times during weekday mornings to ensure students get to school on time. High capacity improvements should be prioritized along Florin Road, where congestion is greatest, as well as at major connection points such as Florin Road and 65th Street, where many students transfer from bus to light rail. Lastly, bus stops should be sited as close as possible to school campuses as longer distances between stops and schools causes safety issues for students who must cross busy pick-up/drop-off zones to access transit. This is a particular issue at Hiram Johnson High School.

Stakeholder Profile: Sacramento Transit Riders Union

What Corridor(s) They Represent

Systemwide

Who They Are

The Sacramento Transit Riders Union (SacTRU) is a community coalition of public transit riders, transit workers, neighborhood leaders, and other partners to mobilize and advocate around transit issues in Sacramento. SacTRU believes that public transit is a right and that everyone should have access to it. The coalition was originally formed when SacRT began raising fares at a time when Sacramento's transit costs were already at the highest in the nation. Some of SacTRU's initiatives include advocating for lower fares and improved transit service, supporting outreach for the SacRT Forward network study, and facilitating a media challenge for local agency staff to use and experience public transit firsthand.

Existing Conditions and Challenges

Cost of transit fares is one of the biggest barriers that discourage people from using transit. While SacRT recently provided free rides for students, the cost of fares for low- and middle-income users are still prohibitively expensive. More funding is needed to support transit expansion and operations such as maintenance of vehicles and conversion to electric fleets. SacTRU is advocating for a fare-free system in conjunction with locally dedicated and external transit funding sources to address these challenges.

Specific to the five corridors in the High Capacity Corridors study, SacTRU identified Arden Way and Florin Road as corridors in need of expanded transit service to better serve the needs of the communities. Both corridors also have poor pedestrian connectivity to bus stops, with sidewalk gaps and personal safety concerns posing challenges for accessing transit.

Priorities and Opportunities

The types of destinations that would benefit from high capacity transit service include supermarkets and grocery stores, schools, and job centers, both in the downtown core and along the five corridors. Bus stop infrastructure must be visible and have basic amenities such as benches and shelters. Beyond infrastructure implementation, transit should also be central to all planning processes, especially in comprehensive transportation plans. Planning efforts at the City and County levels such as Complete Streets, Vision Zero, and active transportation plans need to incorporate transit in addition to pedestrian and bicycle considerations.

Stakeholder Profile: Society for the Blind

What Corridor(s) They Represent

Systemwide

Who They Are

The Society for the Blind provides services including job skills training, mentorship, youth programming, and tools to maintain independence for youth, adults, and seniors who are blind or have low vision. The nonprofit has been in operation since 1954 and serves residents in 27 counties and 3,000 people annually. The Society for the Blind's office is located at 13th and S Streets in Midtown, Sacramento. In addition to programming at their midtown location, staff also conducts in-home training and community workshops. Their mission is to empower individuals living with low vision or blindness to discover, develop and achieve their full potential.

Existing Conditions and Challenges

Because the Society for the Blind serves so many people from diverse backgrounds, all forms of transportation are utilized. A large percentage of people use light rail, specifically on the Gold Line to access their office building, while the other half take paratransit. Many of their youth use Regional Transit connections at Arden and Watt Ave to access medical appointments, Arden Mall, Los Rios College, CSUS, and Sacramento City College.

The Society for the Blind works with those who are newly blind and those who have been blind or have low vision for most of their lives. Often times, they must teach them how to ride transit, feel safe doing so, and teach them how to trip plan. Getting people to the right appointments is a big barrier. Additionally, physical markers that clearly indicate bus stops and routes are needed for rides who are visually impaired. Not having a consistent recognition system adds to the barrier of learning to navigate transit.

For folks that live farther out in the county, transit becomes a larger barrier as service is not as regular or for our 23 counties, it may require people to make multiple transfers to/from their destination. For the Society for the Blind's older population, having door to door service is imperative. While light rail is convenient to their office, bus routes are not.

Priorities and Opportunities

The Society for the Blind expressed support for bus stop and light rail improvements to aid people who are visually impaired to more easily navigate the system. Improvements of interest include: bus stop shelters, WiFi, benches, and consistent signage at all stops with large print and brail, and audio feedback at stops and while on transit.

Stakeholder Profile: Sunrise Oaks Neighborhood Association

What Corridor(s) They Represent

Sunrise Boulevard

Who They Are

The Sunrise Oaks Neighborhood Association (SONA) represents the residents of Citrus Heights' Area 9. Sunrise Oaks community members have a wide range of transit choices, including the Sunrise Mall Transit Center Greenback Lane and Arcadia Drive, one of two major transit centers in the city, and a light rail station. While the stops along Sunrise are not reported to be frequently used, many residents use a combination of the Transit Center and light rail to access jobs downtown, American River College, and Sierra College.

Existing Conditions and Challenges

SONA is bounded by two major corridors—Fair Oaks Boulevard on the east and Sunrise Boulevard on the west. In addition to the heavy traffic from these two major corridors, the Sunrise Mall Transit Center brings lots of bus activity that frequently results in bus bunching, particularly on the north side of Arcadia Drive. This has implications for air quality, traffic, travel times, and wait times (which also can make riders feel unsafe if waiting for longer periods of time). Furthermore, while there may be ample choices for transit in the community, trips to downtown and other key destinations require several transfers between modes (i.e. bus to light rail to bus), which contributes to longer trip times. Additionally, bus stop maintenance is a major complaint, especially from the local business community, as accumulation of trash and graffiti appear to be persistent issues.

Priorities and Opportunities

With the conjunction of several transit modes, the Sunrise Oaks community has great potential to become a highly integrated, efficient transit hub, and thus should be a top priority for targeting future improvements. To mitigate the pinch point at the Sunrise Mall Transit Center, bus pick-up/drop-off zones could be extended to accommodate more buses. Bus routes departing from the Transit Center could also be re-routed to provide direct service to downtown and higher education institutions in the surrounding area, thereby decreasing the amount of transfers needed. SacRT might consider extending service from this area directly to Folsom, where many residents travel to access jobs and Folsom College. In addition to these improvements, residents would be further incentivized to take transit if bus shelters were provided to protect from the elements and properly maintained to ensure cleanliness and general appearance. Secure bike parking at stops would also reduce fear of theft and ease access to the Transit Center by addressing first/last mile gaps.

Stakeholder Profile: Twin Rivers Unified School District

What Corridor(s) They Represent

- Arden Way
- Watt Avenue

Who They Are

Twin Rivers Unified School District (TRUSD) serves the greater Rio Linda Area and Del Paso Heights, which covers 127 square miles and 52 schools. The district is a Title I school, meaning it has a large concentration of low-income students. As TRUSD is such a large geographic area and serves low-income populations, SacRT has played a pivotal role in ensuring students can get to school. The free bus pass program has been especially crucial for the district's students who are experiencing homelessness, students in the foster care system, and students who attend the district's trade schools. The free bus pass program has also been beneficial in terms of providing young people the opportunity to get comfortable using transit from an early age. In the face of budget cuts and chronic bus driver staffing shortages, TRUSD transportation staff are hopeful that SacRT can play an even greater role in getting students to school in the future.

Existing Conditions and Challenges

With existing schedules, SacRT service does not begin early enough in the mornings for students to be able to arrive to school on time, particularly on the early feeder routes. Furthermore, lack of service in certain areas such as Rio Linda, make it difficult, if not impossible, for many students to use SacRT to get to school. In areas where SacRT routes do extend, students often have to transfer several times on their way to school. The district recommends a maximum of two transfers per trip as this can help reduce travel times and safety concerns (i.e., students getting lost), especially considering the fact that the majority of the students travel by themselves. Additional safety concerns include unsafe crossing conditions for students accessing bus stops as SacRT buses and stops do not have the same level of safety precautions that school buses and stops often do (i.e., cars are legally required to stop when a bus is loading or unloading).

Priorities and Opportunities

The top priority for TRUSD is ensuring service begins early enough for students to be able to get to school on time. SacRT might consider pairing schedule adjustments with higher frequency service during these timeframes to strive towards 15-minute wait times for students. SacRT may also consider designating a specific staff person to act as a liaison between the agency and the school district to identify where routes are needed most to improve access to schools. To supplement these efforts, there are potential opportunities for data collection to better understand where students are traveling to and from. TRUSD recognizes the integral role SacRT plays in the district and hopes to better integrate SacRT information on its websites so that students and families can more easily plan trips and find out which bus stops are closest. Additional priorities for high capacity improvements include improving bus stop amenities (especially the provision of shelters) and alleviating high levels of congestion on Watt Avenue through strategies such as bus-only lanes or signal priority at stoplights.

SacrRT High Capacity Transit Virtual Public Workshop Summary

Workshop Overview

A public workshop for SacRT's High Capacity Transit Study was held on Wednesday, October 21, 2020 from 4:00pm to 5:30pm. Due to public health measures related to COVID-19, the workshop was held virtually via Zoom and facilitated by project team members from WALKSacramento, SacRT, WSP, and Nelson/Nygaard. The workshop was intended to (1) increase knowledge and understanding of High Capacity Transit strategies, (2) understand current barriers for using bus service and the types of improvements that would make it more attractive, and (3) understand priority corridors and priority segments along those corridors. The presentation included an overview of the project, a summary of outreach, definition of key terms and concepts, and a review of the recommended corridors. Participants were able to engage with the project team and fellow stakeholders through the chat box, polling questions, discussion sections, and a final Question & Answer period. In total, there were 46 participants, who represented a wide range of interests, including SacRT riders, local government agencies, and community organizations (Appendix B). However, a few participants mentioned school districts and parents of young families as groups missing from the conversation and recommended they be included in future targeted outreach. A recording of the meeting will also be posted to SacRT's website for further engagement.

Summary of Feedback

Out of the five corridors, Watt Avenue and Stockton Boulevard received the most support. Comments in favor of the Watt Avenue corridor included its unique function of serving two counties (Placer and Sacramento) as well as two light rail stations. Another participant mentioned a transit supportive land use plan called the North Watt Special Planning Area, which would pair well with high capacity bus service. Those who supported the Stockton Boulevard corridor brought up its high levels of ridership and the up-coming Aggie Square project, which will provide opportunities for mixed use development and housing. Several participants mentioned a desire for high capacity bus service to extend along the Sunrise Boulevard corridor up to the northern terminus at the Sutter medical facility in Roseville as well as portions of Placer County. System-wide, participants wanted assurance that the corridors would connect with other modes, particularly parallel neighborhood bike networks, as well as with fixed-route predictable bus lines that connect to key facilities, especially medical. In addition, there were a number of other corridors and destinations participants felt should be considered for future study, namely the Elkhorn/Greenback corridor with service to the Sacramento International Airport, Fair Oaks Boulevard, and American River College.

According to a Zoom poll (Appendix B), the top three considerations participants felt were most important to improving bus service were frequency, reliability, and pedestrian access. Furthermore, in terms of improving overall transit experience and encouraging more frequent use, the top issues that participants discussed were building and siting shelters to better protect from sun and rainfall; creating separate, clearly designated high capacity bus service stops; and ensuring accessibility, particularly for riders who have mobility disabilities or are blind or low-vision. Several participants also noted that personal vehicles illegally parked in front of stops prevents buses from pulling up to the curb, thereby impacting bus timing. Suggestions for how to improve accessibility included locating stops adjacent to existing sidewalks (as opposed to "floating" stops) and installing ground treatments to signify to

blind/low-vision riders where high capacity bus stops are located. Concern was also voiced regarding queue-jumping treatment options due to potential confusion of blind/low-vision pedestrians at signalized intersections.

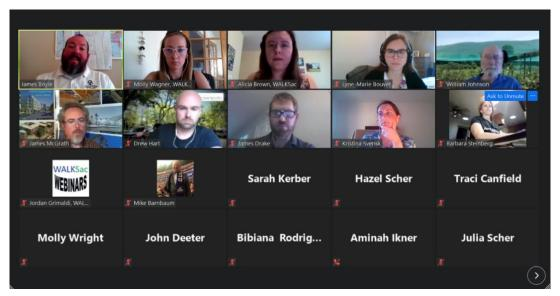
Frequently Asked Questions

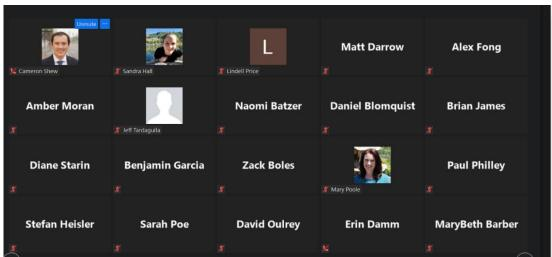
- 1. What were the criteria used to select the five corridors?
- 2. Will high capacity bus service be extended to the airport?

Unaddressed Questions from the Workshop:

- 1. Will the goals of realigning routes result in a recommendation for bus stop relocation or removal?
- 2. Will the report include a review of RT's previous BRT attempts?
- **3.** Because Greenback Road (in Citrus Heights) already has the bus #1 line which has 15-minute service, is it not part of the conversation anymore?
- **4.** What is SacRT doing to promote public interest and support for high capacity systems? Also, what efforts are being made to show the public that the high capacity bus system will be a viable alternative to get around the Sac Metro area instead of using automobiles?

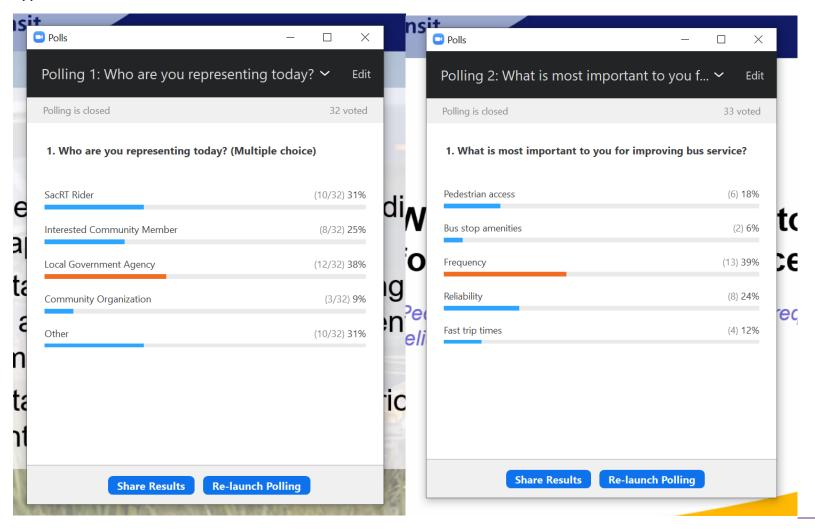
Appendix A: Zoom Participants Screenshots

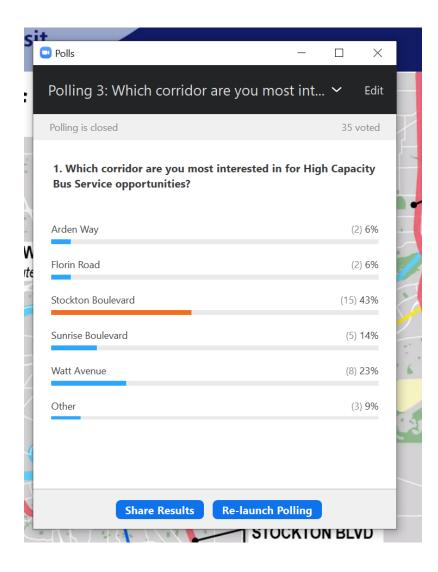




Brian James	Diane Starin	Benjamin Garcia	Zack Boles	₩ Mary Poole
Paul Philley	Stefan Heisler	Sarah Poe	David Oulrey	Erin Damm
MaryBeth Barber	Michael Dour		Jason Shykowski	Karen Crockett
Benjamin Etgen	Stanley Price	Shaina Forsman	David Melko	¾ 19164858307
(1)				

Appendix B: Zoom Poll Screenshots





SacRT High Capacity Bus Service Survey Results

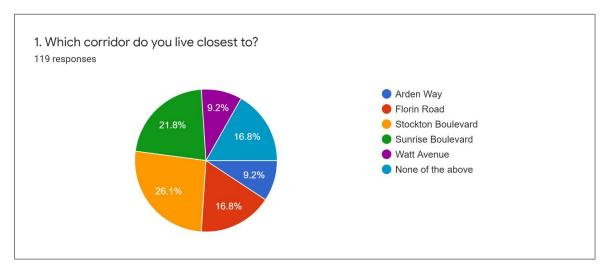
Sacramento Regional Transit (SacRT) developed an online survey as part of the High Capacity Bus Service study, with the goal of identifying opportunities to improve bus service along congested corridors. The survey included a series of 14 questions focused on understanding priorities for improved bus service, existing challenges with bus routes along congested corridors, and preferences for different types of high capacity strategies.

The survey was distributed through the project website, e-newsletters, and email communications throughout the community. In total, 120 responses were collected during the survey period, which began October 7th and ended November 20th 2020.

Key takeaways from the survey include priorities for improving riders' transit experience (higher frequency of buses, reliable schedules, and faster travel times); current challenges and barriers (wait times at stops, traffic, and congestion at stop lights); and priorities for high capacity bus service improvements (dedicated bus lanes, improving pedestrian access, and traffic signal priority at stoplights).

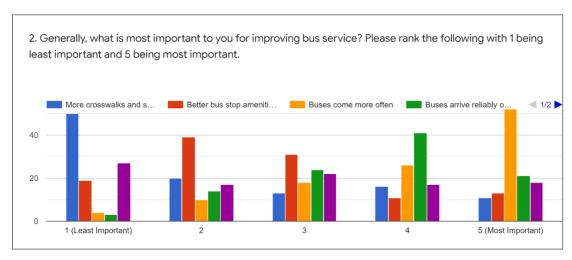
I. General Information

To gain a better understanding of where riders are located along or around the five corridors, the survey began by asking respondents to identify which corridor they live closest to. Most respondents reported living closest to Stockton Boulevard (26.1%), Sunrise Boulevard (21.8%), and Florin Road (16.8%).



Respondents were then asked to rank five factors for improving bus service, including more crosswalks and sidewalks to get to bus stops, better bus stop amenities, buses coming more often, buses arriving reliably on schedule, and faster trips while onboard the bus. Of the factors respondents ranked as "most important," the top three responses were "Buses come more often" (52 respondents), "Buses arrive reliably on schedule" (21 respondents), and "Faster trips

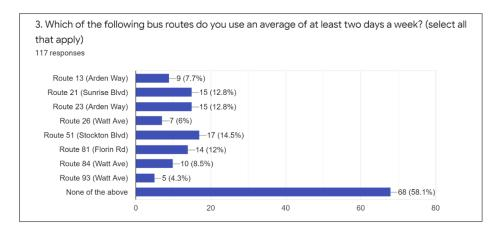
while onboard the bus" (18 respondents). Of the factors that respondents ranked as "least important," the top three responses were "More crosswalks and sidewalks to get to bus stops" (50 respondents), "Faster trips while onboard the bus" (27 respondents), and "Better bus stop amenities (shelters, bench, lighting, trees, etc.)" (19 respondents). Thus, "Faster trips while onboard the bus" appears to be somewhat of a polarizing factor, with some riders viewing it as most important and other riders viewing it as least important. Overall, focusing on reducing total trip time (including wait time and travel time) appear to be of higher priority than investing in infrastructure improvements (i.e., pedestrian facilities and amenities).



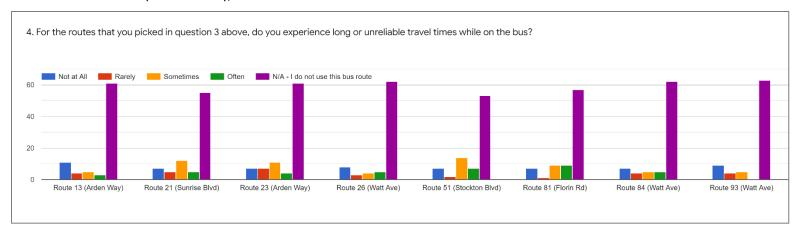
II. Bus Route Travel Time

The next set of questions sought to gain a better understanding of how often are riders using the bus, which routes are they primarily using, and how their experience is in terms of travel time.

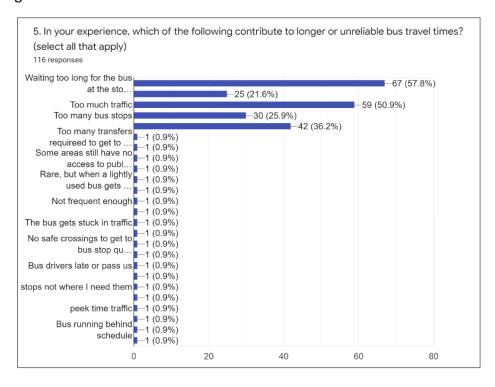
To begin, respondents selected which bus routes they use on an average of at least two days a week. The majority of respondents selected "None of the above" (68 respondents), indicating they either use bus routes that were not listed or they use the listed bus routes less frequently than two days a week. Of the options provided, the top three routes most frequently used were Route 51 (Stockton Boulevard) and a tie between Route 21 (Sunrise Boulevard) and Route 23 (Arden Way).



As a follow up, respondents were asked if they experience long or unreliable travel times while on any of the bus routes. The majority of the routes received "Sometimes" (Routes 21, 23, and 51) or "Not at all" (Routes 13, 26, 84, and 93) as the highest response—with the exception of Route 81 (Florin Road), which was tied between "Sometimes" and "Often."



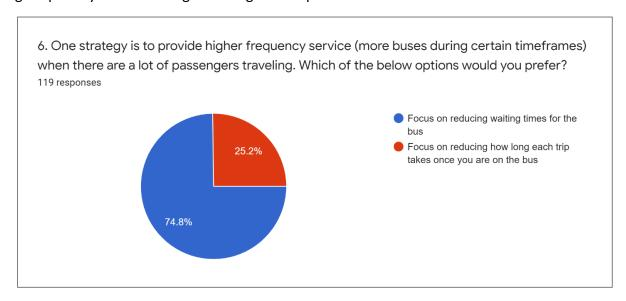
Lastly for this section of the survey, respondents were asked to reflect upon their experience riding the bus to indicate which of factors contributed to longer or unreliable bus travel times. The vast majority of respondents identified "Waiting too long for the bus at the stops" (57.8%) as the greatest contributing factor. The second and third highest factors were "Too much traffic" (50.9%) and "It takes too long to get through the stoplight at intersections" (36.2%). High capacity improvements such as increasing frequency of buses and traffic signal priority are potential strategies to mitigate these top concerns. Questions 8, 9, and 12 below provide more insight into preferred timeframes, frequency, and other improvements that can help inform these strategies.



III. Service Span and Frequency

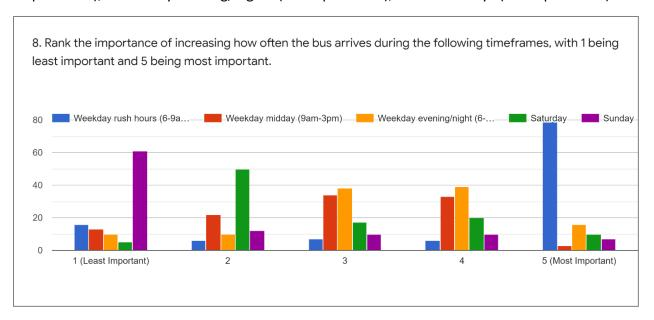
This section of the survey focused on higher frequency service as one potential strategy for high capacity bus service. The goal was to understand priorities for higher frequency bus service, including desired timeframes and how often buses arrive.

Respondents were asked to choose between focusing on reducing wait times or reducing travel times. The vast majority of respondents (74.8%) indicated reducing wait times for the bus as a higher priority than reducing how long each trip takes while on the bus.

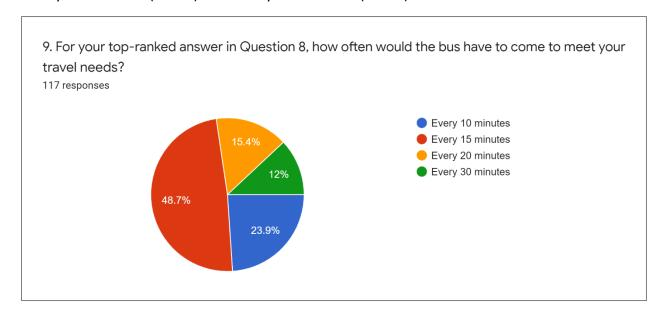


As a follow up, respondents were given the opportunity to expand upon their previous answer. The responses were overwhelmingly in favor of focusing on reducing wait times over onboard travel times, which is consistent with the response breakdown from question six. Those who were in favor of reducing wait times primarily discussed how this would help reduce exposure to the elements (especially at stops without shelters) and potential safety threats (i.e., robbery, harassment, etc.). Several respondents mentioned how higher bus frequency (resulting from shortened wait times) was more important to them than faster travel times because more frequent buses could reduce crowding and mitigate the need for trip planning according to unpredictable schedules. However, even though the majority of respondents were in favor of reducing wait times, several people expressed that both options should be emphasized because riders consider both wait times and travel times when planning trips.

Expanding upon the topic of bus frequency, respondents were asked to rank the following timeframes in terms of when to target higher frequency service. Of the timeframes that were ranked "Most important," the top three options selected were "Weekday rush hours" (79 respondents), "Weekday evening/night" (16 respondents), and "Saturday" (10 respondents).



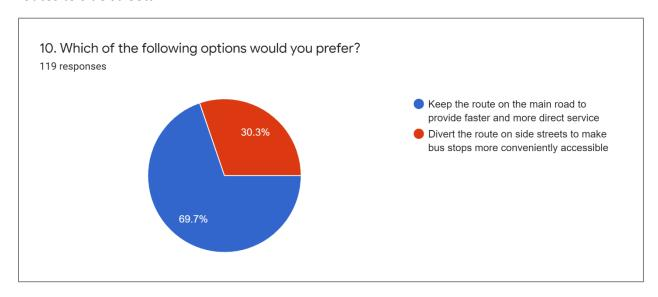
As a follow up to question eight, respondents were asked to expand upon their answer by indicating how often the bus would have to come to meet their travel needs. Nearly half of respondents (47.8%) selected "Every 15 minutes." The second two most popular choices were "Every 10 minutes" (23.9%) and "Every 20 minutes" (15.4%).



IV. Route Alignment

The second strategy of focus for this study is route alignment/straightening (keeping routes along main roads, as opposed to diverting routes to side streets). This strategy has the potential to reduce travel times by making routes more direct, however, it could also lead to increased distances for walking, biking, or rolling to stops.

Respondents were asked to choose whether they prefer keeping routes on main roads or diverting routes to side streets. The overwhelming majority of respondents (69.7%) were in favor of keeping routes on main roads, while 30.3% of respondents were in favor of diverting routes to side streets.

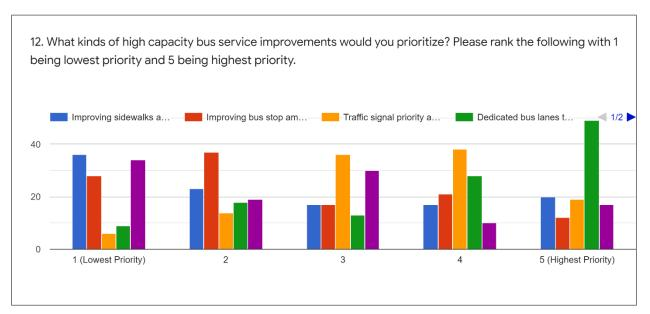


Respondents were then asked to share any additional thoughts they had regarding question ten above. Those who were in favor of keeping routes on main roads voiced potential benefits of this strategy, including reduced travel times, promotion of active transportation to access stops from neighborhoods, and increased perception of personal safety. However, several of these respondents qualified their comments by requesting routes be paired with additional improvements, including proper lighting and bus-only lanes, to ensure safety and efficiency. On the other hand, proponents of diverting routes to side streets cited improved accessibility for older adults and people with disabilities as well as shortened distances to stops (which also helps to reduce exposure to the elements, especially heat) as potential benefits of this method.

Regardless of the type of route alignment, respondents shared general concerns related to system connectivity, including safe and seamless integration with bicycle and pedestrian facilities (i.e., no shared lanes between buses and bikes, bike racks on buses, secure bike parking at stops, consistent sidewalk networks), direct access to key destinations (i.e. shopping, entertainment, schools, medical centers), and longer-term planning for transit-oriented development along corridors.

V. Priority Improvements

In order to ensure resources are used efficiently and improvements align with riders' topmost needs, respondents were asked to rank five possible high capacity bus service improvements from lowest priority to highest priority. Options included improving sidewalks and crosswalks to access bus stops, improving bus stop amenities, traffic signal priority and short bus lanes, dedicated bus lanes to bypass traffic stopped at red lights, and route alignment/straightening. Of the improvements that were ranked the highest, "Dedicated bus lanes" received the most votes (49). The second and third highest priority improvements—"Traffic signal priority and short bus lanes" and "Route alignment/straightening"—were nearly tied with 19 and 17 votes respectively. The factors that were ranked as lowest priority were "Improving sidewalks and crosswalks" (36 votes), "Route alignment/straightening" (34 votes), and "Improving bus stop amenities" (28 votes). Again, "route alignment/straightening" appears to be somewhat of a polarizing factor as it was ranked as both lowest and highest priority by respondents. However, Question 10 above provides more nuance in terms of perceived benefits and drawbacks of this strategy. Overall, the responses indicate that reducing wait and travel times are highest priority for high capacity bus service, which is consistent with the factors ranked as "most important" to improving riders' transit experience from Question 2.



VI. Additional Comments

The final question of the survey gave participants the opportunity to provide any additional comments they may have related to high capacity bus service in Sacramento. Responses generally fell under the following key themes and were consistent with many of the comments regarding route alignment.

Enthusiastic Support

Overall, respondents were very excited at the prospect of high capacity bus service coming to Sacramento. Several survey participants mentioned that, if done effectively, they would be more inclined to use the bus if there was a reliable high capacity bus network. Many respondents see this project as an opportunity not only to improve bus service but also as a way to improve multimodal connectivity throughout the region.

Reliability

Frequent and reliable connections, with minimal transfers, was mentioned as a top priority for high capacity bus service.

<u>Direct Access to Key Destinations</u>

Many riders feel existing bus and light rail networks do not provide direct or efficient access to key destinations, including shopping, medical facilities, entertainment, job centers, etc.

Accessibility

Floating bus stops were strongly opposed as a potential improvement due to concerns surrounding accessibility for those with disabilities and safety of pedestrians in general by increasing exposure to vehicular traffic. Sidewalks and street-level boarding were mentioned as more favorable methods for promoting accessibility.

Equity

Future service should prioritize access to and from underserved and low-income neighborhoods, particularly south of Highway 50 in Rancho Cordova.

Technological Advancements

Investing in technological advancements such as a SacRT app with real-time bus tracking capabilities as well as an electric bus fleet will help improve the rider experience and promote climate resilience throughout the region.

Additional Corridors for Future Study

Marconi Avenue, Freeport Boulevard, Franklin Boulevard, Laguna Boulevard, Fair Oaks Boulevard, and the region's freeways, were recommended as additional corridors for future study.



HIGH CAPACITY TRANSIT

Sacramento Regional Transit is assessing opportunities for high capacity bus service and bus rapid transit along congested corridors, including Stockton Boulevard, Florin Road, Sunrise Boulevard, Arden Way, and Watt Avenue.

WHAT IS HIGH CAPACITY TRANSIT?

The goal of high capacity transit is to provide faster, more convenient, and more reliable service to a larger number of passengers. High capacity transit improvements may include strategies such as:

BUS-ONLY LANES

SIGNAL PRIORITY

STATION AMENITIES







Photo Credits: NACTO

SHARE YOUR THOUGHTS!

VIRTUAL PUBLIC WORKSHOP

Wednesday, October 21st 4:00 - 5:30 PM

RSVP at: bit.ly/SacRT-HCT-Workshop

TAKE THE SURVEY: bit.ly/SacRT-HCT-Survey

Questions or Comments?

Contact Alicia Brown at abrown@walksacramento.org
For SacRT Customer Service visit www.sacrt.com or call 916-321-BUSS (2877)

Sacramento Regional Transit



CONTENTS

- 1. INTRODUCTION (pg. 3)
- 2. EXECUTIVE SUMMARY (pg.4)
- 3. METHODOLOGY (pg. 5)
- 4. EXISTING CONDITIONS (pg. 7)
- 5. HIGH-LEVEL OPPORTUNITIES (pg. 41)
- 6. IMPLEMENTATION (pg. 54)
- 7. CONCLUSION (pg. 63)

INTRODUCTION



The primary purpose of this project is to develop a high-level corridor plan for Stockton Boulevard that evaluates and addresses the potential for enhancements that would support future Bus Rapid Transit/high-frequency bus service. This plan addresses short-term enhancements that are responsive to the needs of customers today and are also compatible with and supportive of potential changes in the future.

Today, the corridor is primarily served by the 51 bus, SacRT's highest ridership route, which runs between Florin Town Centre and Broadway every 15 minutes. A smaller section of the corridor on the northern end is served by the 38 bus, which runs between Broadway and T Street and serves significantly fewer customers.

This plan discusses existing conditions, provides high-level analysis of operating conditions, and recommends a 3-tiered framework for considering corridor enhancements (Policy & Operational, Minor Capital, and Major Capital).

EXECUTIVE SUMMARY

The primary purpose of this project is to develop a high-level corridor plan for Stockton Boulevard that addresses the potential for Bus Rapid Transit/high-frequency bus service. This plan addresses short-term enhancements that are responsive to the needs of customers today and are also compatible with and supportive of potential changes in the future.

Based on the analysis conducted, the following is a summary of key themes and recommendations.

- **1. Enhanced Safety** considerations are a shared interest and priority among SacRT, other governmental agencies, and the business community.
- 2. Policy and Operational Initiatives provide a significant opportunity for enhanced service that meets customers' needs in an affordable and timely manner.
- 3. Stop-Level Amenities are a relatively inexpensive way to improve customer experience, enhance safety, and provide enhancements compatible with larger capital investments in the future.
- **4. Partnerships and Coordination** are key to success in this corridor, with an opportunity for SacRT to shape decisions affecting the customer experience and greater community.
- 5. Long-Term Potential exists in the corridor for more intensive development that may warrant more major capital investment; this will require a greater degree of integration between land use, economic development, and transit planning.

METHODOLOGY



The next section describes the methodology used to conduct analysis and develop the recommendations in the plan.

METHODOLOGY



Existing Plans and Studies Review

- Short and Long-Range Plans
- Service and Design Standards



Data Analysis and GIS Visualizations

- Demographics
- Ridership, boarding and alightings by stop
- Transit speed, delay, dwell, and schedule deviation
- Customer fare payment types
- Amenities (shelters, benches) by stop



Onboard Customer Survey (Rt. 51)

- Travel patterns
- Customer priorities
- Satisfaction with current service
- Challenges and barriers



Application of Best Practices

- Gap analysis
- Case studies
- Tiered approach

EXISTING CONDITIONS



This section describes the existing conditions along the corridor to provide context and understanding of the current and longer term transit needs and opportunities. Existing conditions were analyzed within the following five broad categories:

- Existing Studies and Reports
- Demographics
- Land Use
- Customer Satisfaction and Priorities
- Operations

COMMUNITY AND CORRIDOR PRIORITIES

The table below summarizes key themes and priorities addressed in the selection of reports, plans, and studies reviewed as part of this project. This review helped the study team to gain a better understanding of the stated priorities of the community as a whole, and Stockton Boulevard specifically. By recognizing common interests and alignment of goals, SacRT can continue to build strong partnerships that will be necessary for both major and minor investments in the Stockton Boulevard corridor and others.

Organization	Report	Mobility	Safety	GHG/Air Pollution	Economic Development
SacRT	TransitAction Plan	X	X	X	X
SacRT	Short-Range Transit Plan	X	X	X	
SACOG	MTP/SCS, Blueprint	X	X	X	X
City of Sacramento	Stockton Boulevard Corridor Study: Existing Condition Report	X	X		
County of Sacramento	Sacramento County General Plan	X		X	X
Stockton Boulevard Partnership	Annual Report		X		X
Urban Land Institute	Stockton Boulevard		X		X

Previous Work Addressing Stockton Boulevard

Organization	Report	Date	Themes
City of Sacramento	Stockton Boulevard Corridor Study: Existing Condition Report	November 2019	 The report identified 3 major priorities for the corridor: Transportation Safety: Stockton Boulevard contains several high-collision intersections. Mobility: With the highest ridership route in the SacRT system (Route 51), access to bus stops is crucial. Community: Stockton Boulevard connects many residents and jobs, making it an important local and regional thoroughfare for the city.
Sacramento County	Sacramento County General Plan	2011 (Amended 2017)	Stockton Boulevard is identified in the Plan as a corridor for BRT/ Hi-Bus - Mixed Use Lanes (pre-2030). In general, the Plan discusses the need to invest in transit to provide additional mobility options and improve air quality. It also discusses the intent to concentrate commercial development in areas supported by transit.
Stockton Boulevard Partnership	Annual Report	2018	The Stockton Boulevard Partnership reports on their activities in the corridor, including promoting economic development, advocating for business and property owners, and provision of services and programs, including maintenance, amenities and security.
Urban Land Institute, Advisory Services Program	Stockton Boulevard	2009	ULI, in partnership with the City of Sacramento and the Sacramento Housing and Redevelopment Authority, evaluated the market potential of Stockton Boulevard, with recommendations to reduce blight through enactment of design guidelines and code enforcement, demolish deteriorated motels and other buildings, implement a new streetscape program, and improve public safety in order to transform the corridor's current land uses.

Census Data

Population data was collected and mapped to better understand demographic patterns along Stockton Boulevard compared to Sacramento County as a whole.

Block group data for Sacramento County is from the 2010 Decennial Census and the 2013-2017 American Community Survey 5-Year Estimate. For the purposes of the demographic analysis, block groups were selected using a half-mile buffer along Stockton Boulevard from Florin Road to T Street.

Population Density

Stockton Boulevard Corridor has a higher population density than Sacramento County, and density increased from 2010 to 2017. Specific areas of population growth vary, but some clusters include the east side of Stockton near 14th Avenue and Gerber Road, as well as west of Stockton and south of Fruitridge.

Commuting

The highest share of transit commuters is east of Stockton near 14th Avenue and south of Elder Creek Road. Those block groups also experienced increases in transit commuters from 2010 to 2017. Average commute time is especially long in the block group west of Stockton between 14th Avenue and 21st Avenue.

Census Data

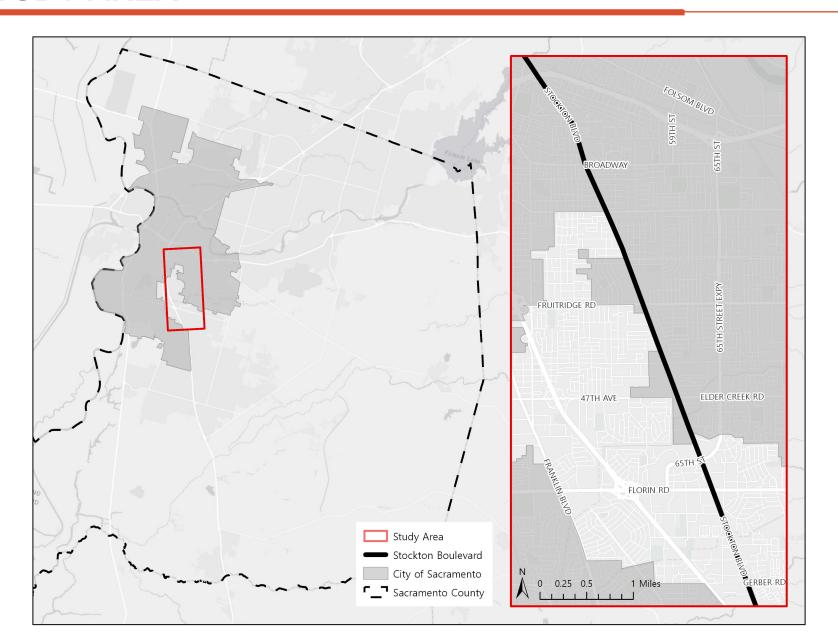
Other Demographic Variables

The area surrounding Stockton Boulevard contains lower-income households compared to the rest of Sacramento County. The 2017 median income of corridor area was \$48,225, compared to \$64,206 for the rest of the county. Poverty is especially concentrated near 12th Avenue, Fruitridge Road, Elder Creek, and Florin Road. There are also higher concentrations of households without vehicles, although no-vehicle households have been declining since 2000 in the corridor, but increasing in the county as a whole.

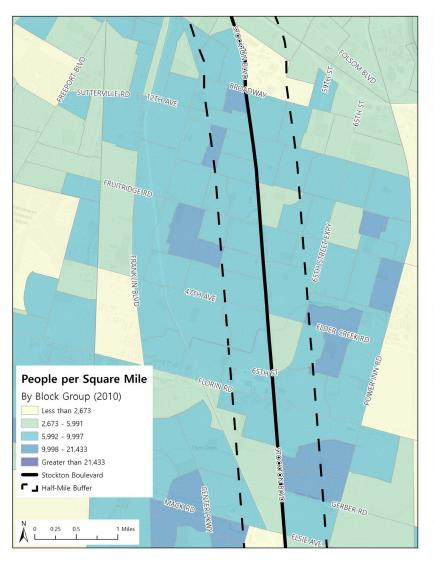
The area surrounding Stockton Boulevard has a much higher density of minority populations than the county, although the minority population declined between 2010 and 2017. The geographic distribution of renters follows a similar pattern. The senior population increased in Stockton Boulevard between 2010 and 2017, with specific concentrations near 12th Avenue and Elsie Avenue.

The following pages consist of demographic maps that visualize key characteristics and trends along Stockton Boulevard.

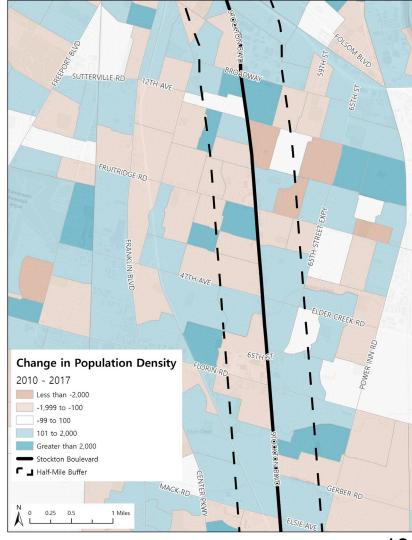
MAPS – STUDY AREA



MAPS - POPULATION DENSITY

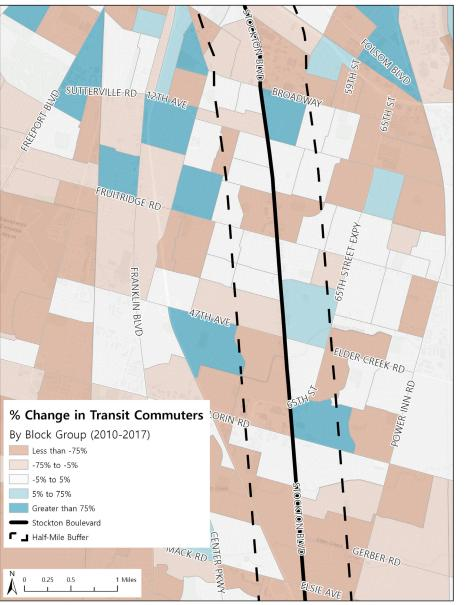






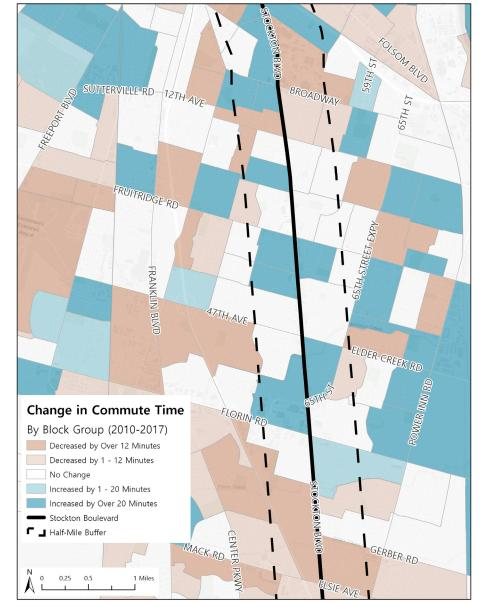
MAPS - TRANSIT COMMUTING



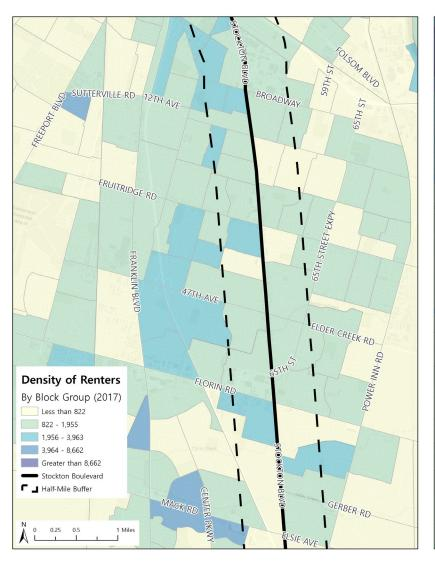


MAPS - COMMUTE TIMES

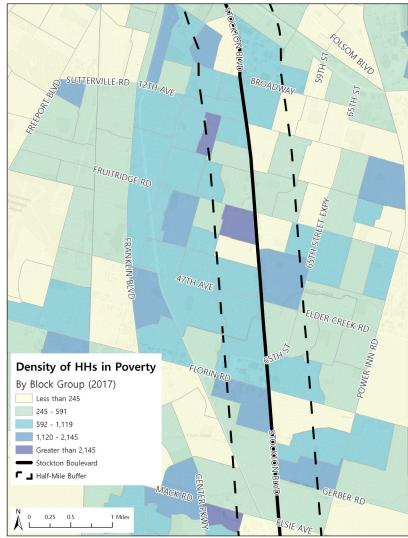




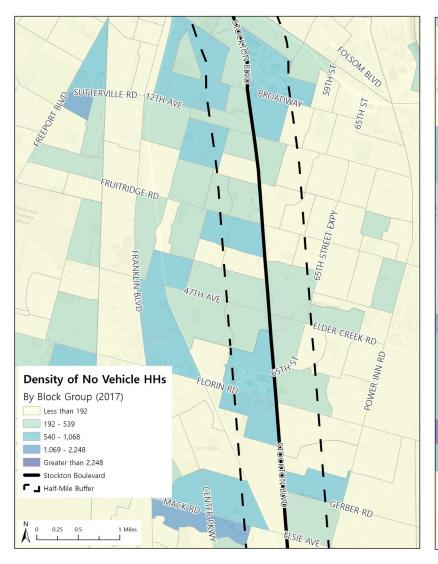
MAPS - DEMOGRAPHICS







MAPS - DEMOGRAPHICS







LAND USE

The land use along Stockton Boulevard varies from low-density residential, to retail/commercial, industrial, and office uses. The stretch of Broadway between Highway 99 and Stockton Boulevard is mostly retail/commercial and office land uses with some residential areas. From Broadway to Florin Road on Stockton Boulevard is similarly residential, retail/commercial with some light-industrial uses as well. Florin Towne Centre specifically consists of approximately 484,500 square feet of commercial uses with major retailers, banks and a gym. Between the Florin Towne Centre and Mack Road, there is a mix residential, light-industrial, and retail/commercial areas.

The following are major destinations within a 1/2-mile distance of Stockton Boulevard corridor:

Libraries

Southgate Community Library Valley Hi – North Laguna Library Colonial Heights Community Library

Parks

Sky Park
Lawrence Park
Colonial Park

4th Ave Park

McClatchy Park

Oak Park Community Center

Medical Centers

Sacramento County Mental Health Treatment Center

University of California Davis Medical Center

Florin Dialysis Center

Sierra Vista Hospital

Kaiser Fund Hospital – South Sacramento

Methodist Hospital of Sacramento

SURVEY DATA

An on-board survey was conducted on January 13 – January 17, targeting 9 SacRT routes of interest for the High Capacity Bus Corridor Study.

The survey included questions about origins and destinations, trip purpose, access (and barriers to access), customer satisfaction with various service characteristics, and priorities.

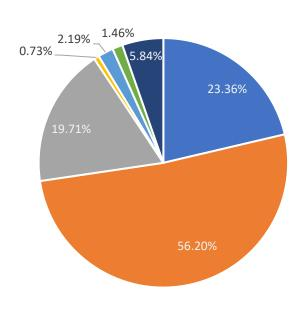
Of 542 total completed surveys, 137 surveys were completed by customers on Route 51.

SURVEY DATA – Demographic Information

Race

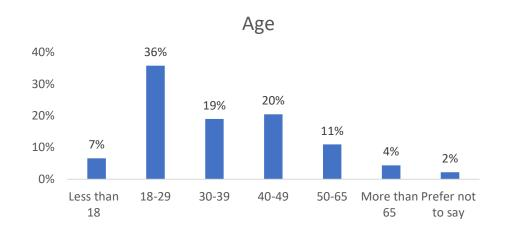
■ White/Caucasian

- Black/African American
- Spanish/Hispanic/Latino
- Asian/Pacific Islander
- American Indian/Alaskan Native
- Other
- Prefer not to say



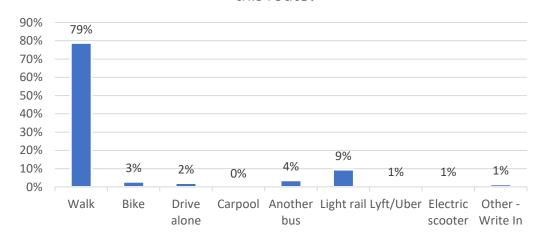
- The majority of respondents identify as Black/African American.
- Over half of respondents make less than \$50,000 per year.
- The highest proportion of respondents are 18-29 years old.



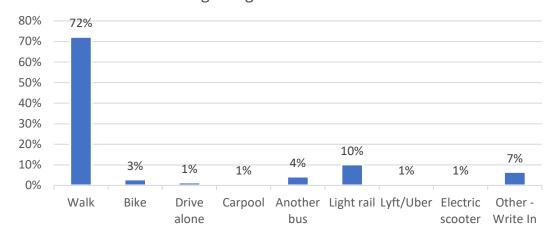


SURVEY DATA – Access

How do you typically get to the bus stop when using this route?

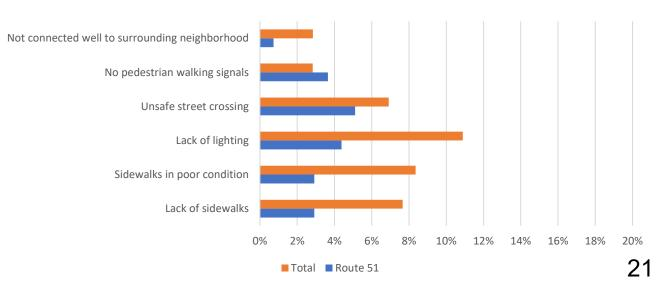


How do you typically get to your final destination when getting off this route?



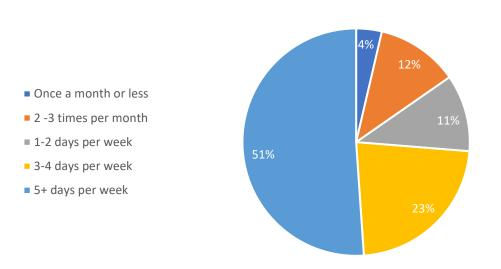
- A vast majority of respondents get to the bus stop and their final destination by walking, followed by the light rail.
- Respondents have few issues with accessing bus stops, especially compared to other bus routes.

Do you experience any issues in accessing transit stops on this route?



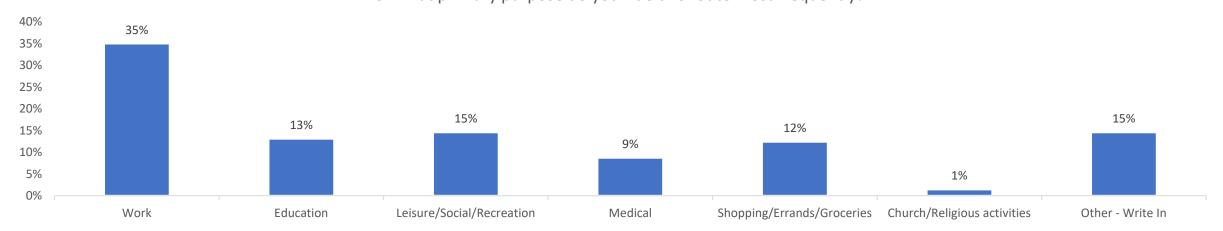
SURVEY DATA – Purpose and Frequency

How often do you ride this route?



- Most respondents ride the bus 5+ days per week.
- 35% use Route 51 to get to work, which is a relatively low proportion compared to industry as a whole. Most of the 15% write-in responses noted that they use Route 51 for all of the purposes listed.

For what primary purpose do you ride this route most frequently?



SURVEY DATA – Satisfaction and Importance

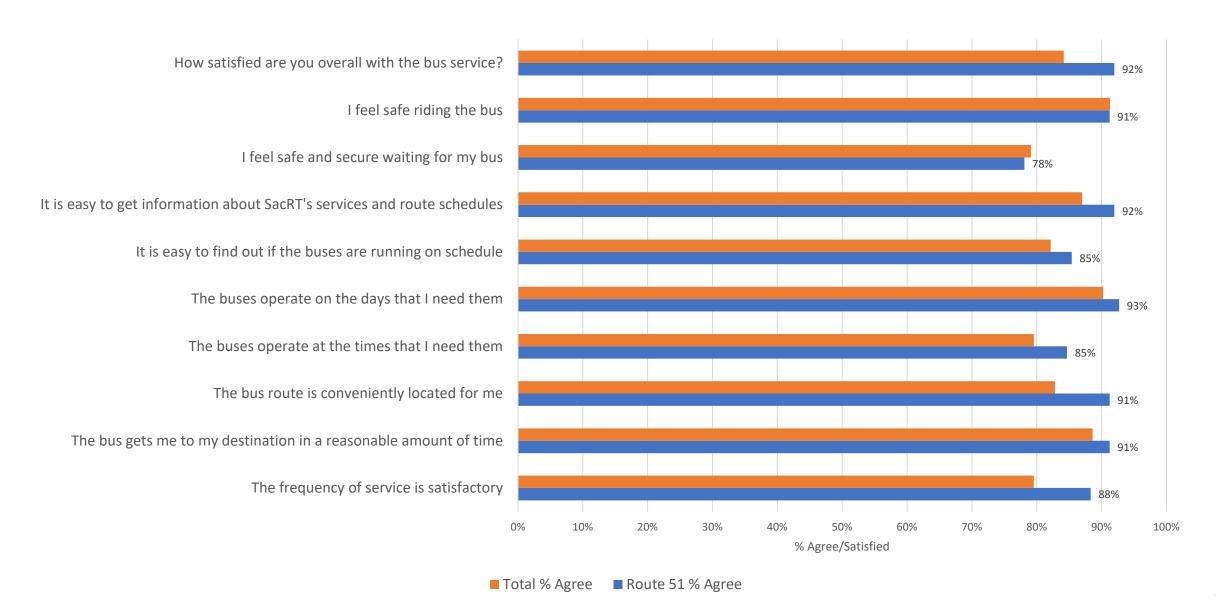
Respondents are generally very satisfied with Route 51, especially compared to respondents on other bus routes.

Top 3 Most Important Areas of Service	Top 3 Most Important Amenities/Features		
Frequency	• Wi-fi		
Buses arrive on timeTravel time	Benches/shelters at stopsUSB charging stations		

Bottom 3 Statements (Respondents were least satisfied in these areas)

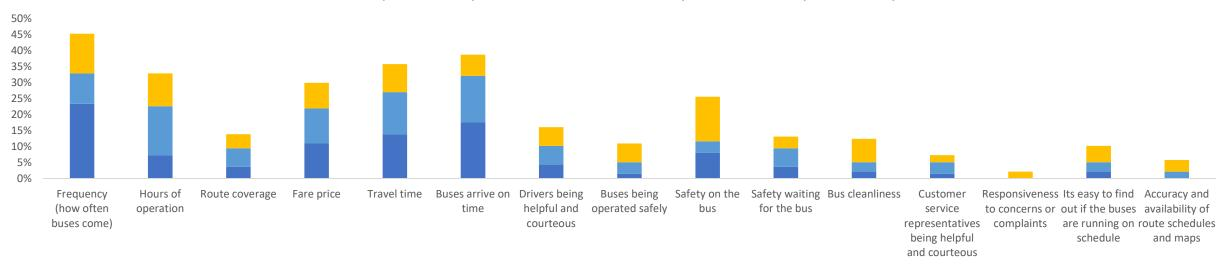
- I feel safe and secure waiting for my bus
- It is easy to find out if the buses are running on schedule
- The buses operate at the times that I need them

SURVEY DATA – Satisfaction Statements

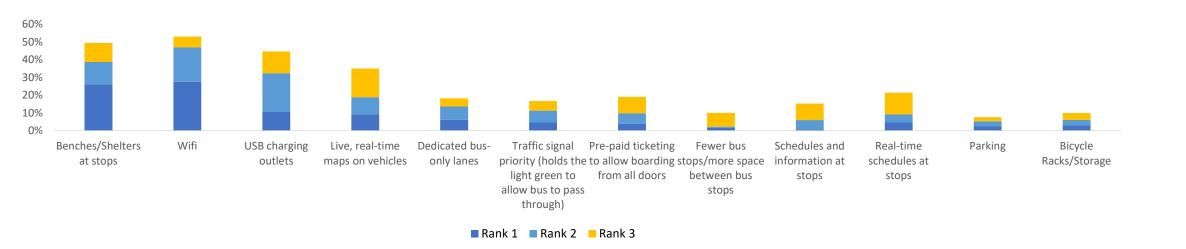


SURVEY DATA – Importance Rankings





What are the top 3 amentities/features that you feel are most important when providing high-capacity transit?



SURVEY DATA – Net Promoter Score

As part of the survey, we gathered information to calculate the Net Promoter Score (NPS), which is considered a key metric across all industries to gauge word-of-mouth favorability and overall customer experience.

Customers were asked:

"How likely would you be to recommend riding a SacRT bus to a friend or neighbor, on a scale of 0-10?"

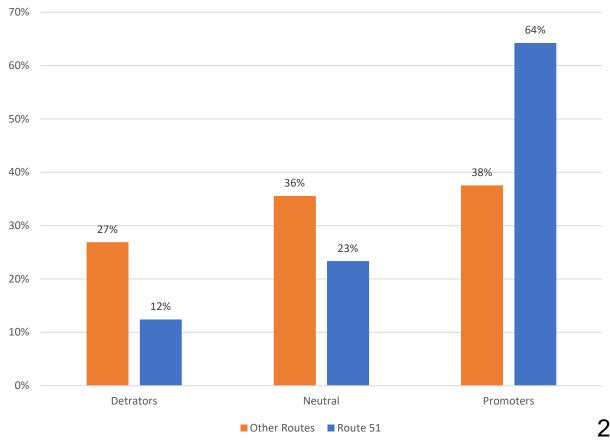
0-6 are Detractors7-8 are Neutral9-10 are Promoters

NPS = % Promoters minus the % Detractors

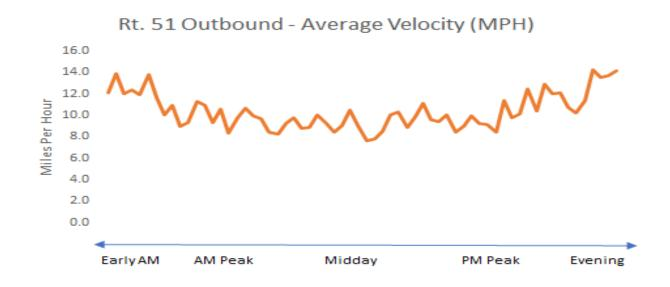
A much higher proportion of Route 51 customers would recommend SacRT than the average of all other routes surveyed.

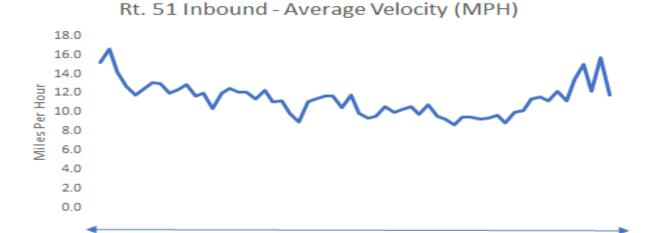
52% is the NPS for Route 51

Willingness to Recommend



OPERATIONAL DATA - AVG SPEED BY TIME OF DAY





Midday

Early AM AM Peak

PM Peak

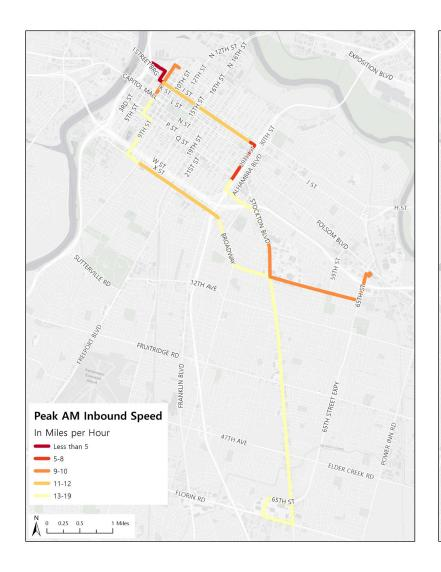
Evening

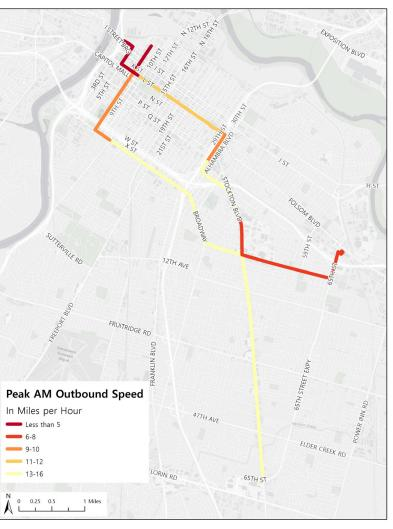
The total average speed is 10.9 miles per hour.

The slowest speed is 7.8 miles per hour on the 1:15/1:30pm trips traveling from Florin Towne Centre into Downtown.

The fastest speed is 16.6 miles per hour on the 6:20am trip from Downtown to Florin Towne Centre.

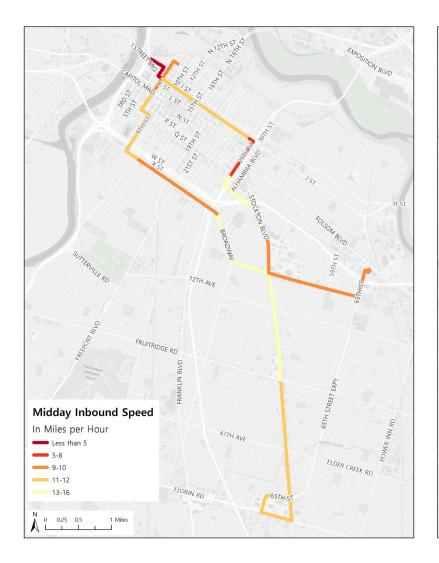
OPERATIONAL DATA - AVG SPEED Peak AM

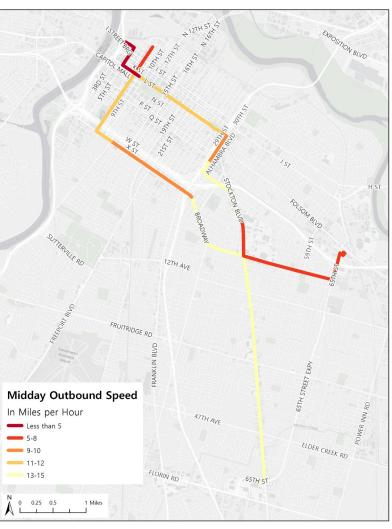




The fastest AM trips are between Florin Road and Broadway.

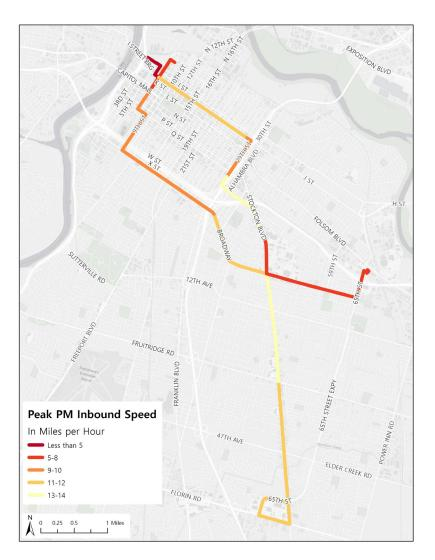
OPERATIONAL DATA - AVG SPEED Midday

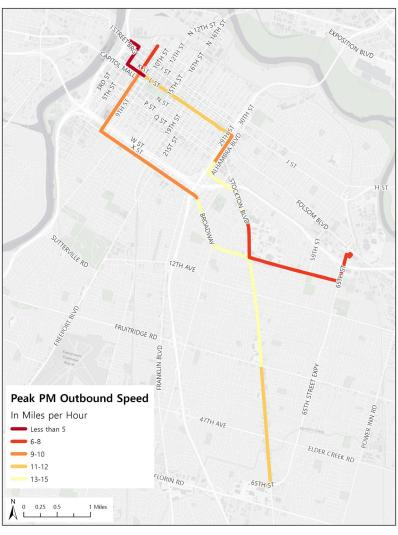




Inbound Midday speeds are slower between Florin Road and Fruitridge Road.

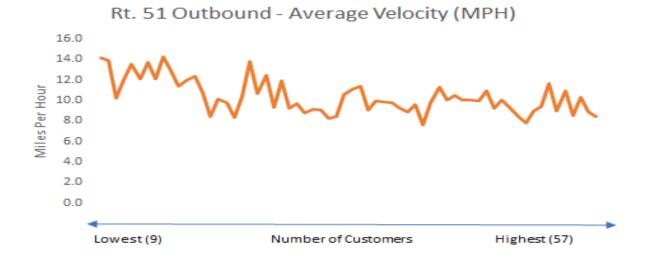
OPERATIONAL DATA - AVG SPEED Peak PM



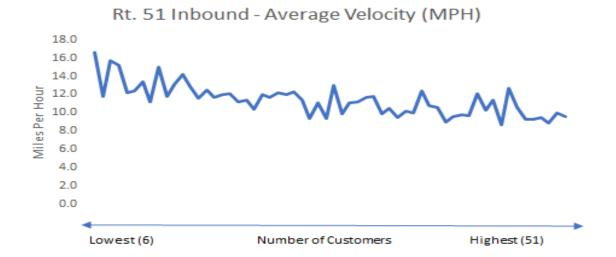


Inbound and Outbound Peak PM speeds are slowest between Florin Road and Fruitridge Road, and north of Broadway.

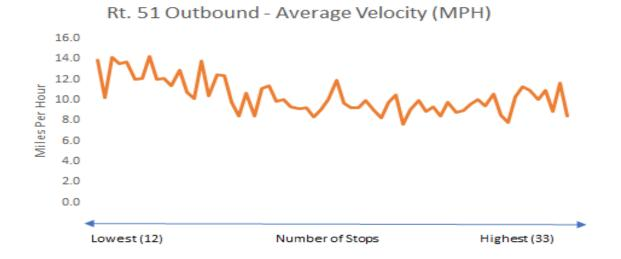
OPERATIONAL DATA - AVG SPEED BY RIDERSHIP LEVELS



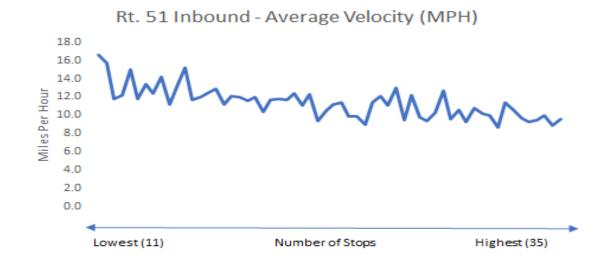
In general, both inbound and outbound speed decreases as ridership levels increase.



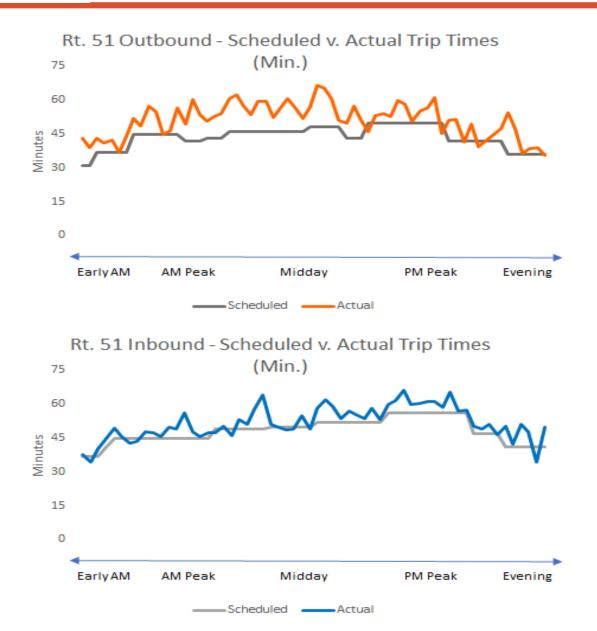
OPERATIONAL DATA - AVG SPEED BY NUMBER OF STOPS



Similarly, inbound and outbound speeds decrease as number of stops increase.



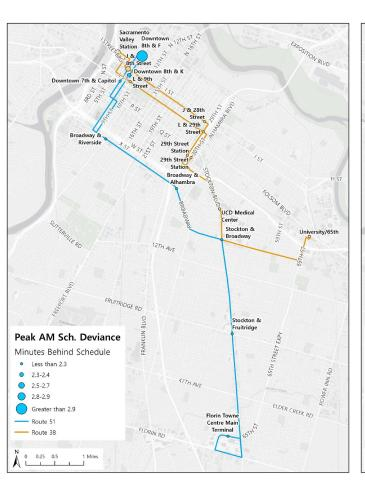
OPERATIONAL DATA - SCHEDULE DEVIATION BY TIME OF DAY

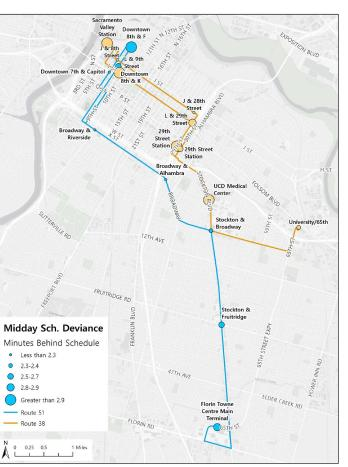


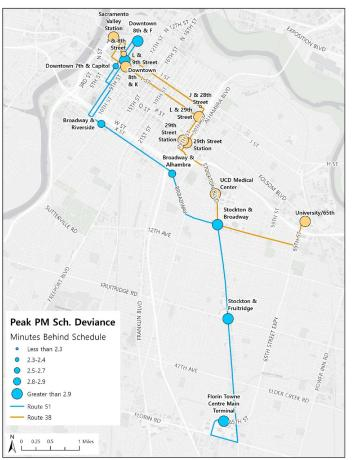
The greatest schedule deviations
– shown in the chart as the gap
between the gray and orange
lines – is during the Midday
period for Outbound trips.

Inbound trip schedule deviation is smaller overall than Outbound trip schedule deviation.

OPERATIONAL DATA - SCHEDULE DEVIATION BY TIME OF DAY

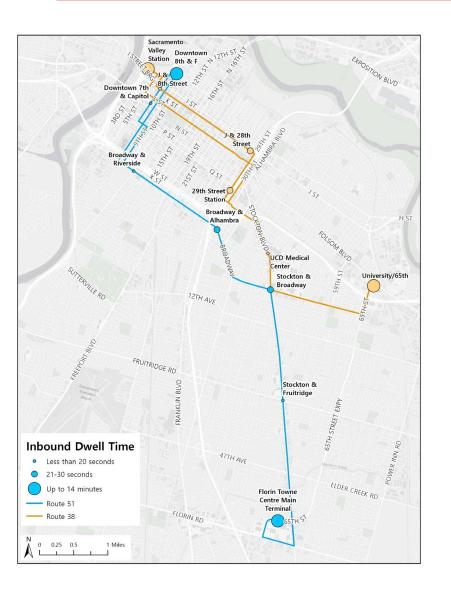


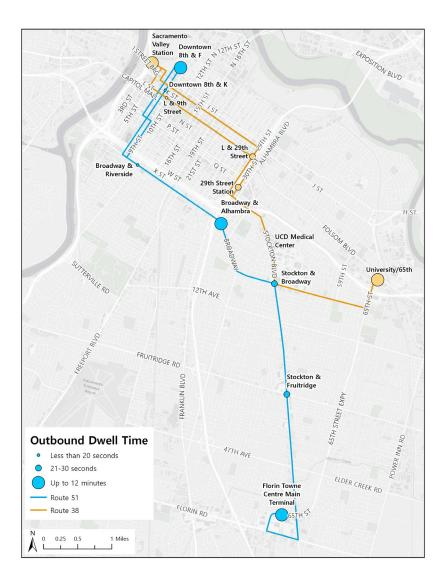




The greatest schedule deviations occur during the Peak PM time period.

OPERATIONAL DATA – Dwell Time



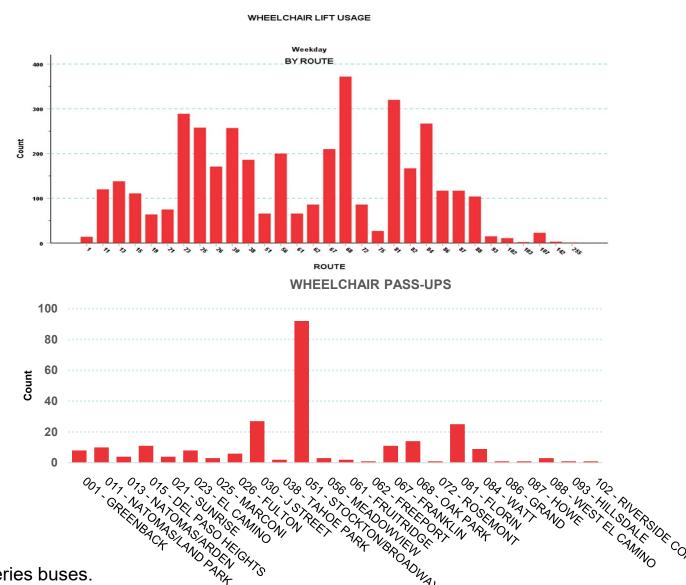


Florin Towne Centre Main Terminal has the longest dwell times along the corridor, followed by Stockton & Broadway.

CUSTOMERS WITH WHEELCHAIRS BOARDING ACTIVITY

Although data may be skewed due to type of bus operating on the route*, fewer customers using wheelchair lifts were recorded on Route 51 than Route 38 and many other routes in the network. Route 51 sees a higher number of pass-ups than other routes due to designated ADA areas being full.

- 66 customers with wheelchairs were recorded boarding Route 51 during the month of February; 18 pass-ups were reported during this period.
- 186 were recorded on Route 38, though many of those were recorded on portions of the route outside of the Stockton Blvd corridor; no pass ups were recorded during this period.

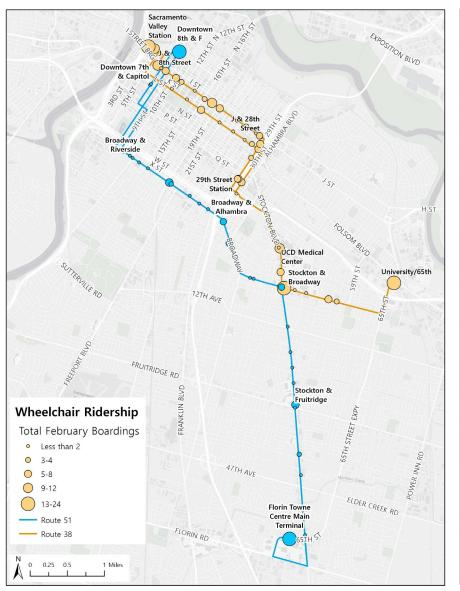


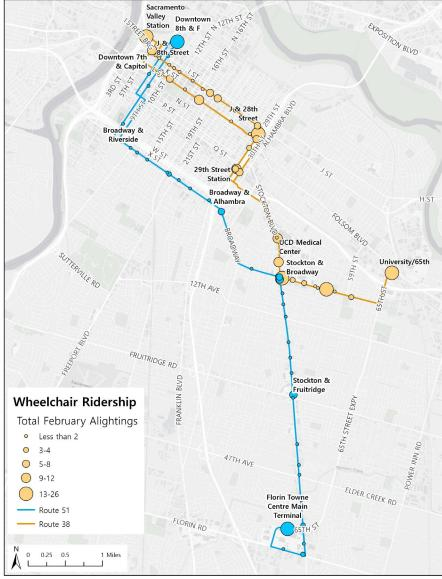
*Wheelchair lift usage may only be counted on the 1500 series buses.

Source: SacRT, Casey Courtright, 3/12/2020 (UTA), Pass-ups: Clever Devices

WHEELCHAIR ACTIVITY

UCD Medical Center, Stockton Boulevard, and Florin Towne Centre have the greatest wheelchair alightings and boardings.





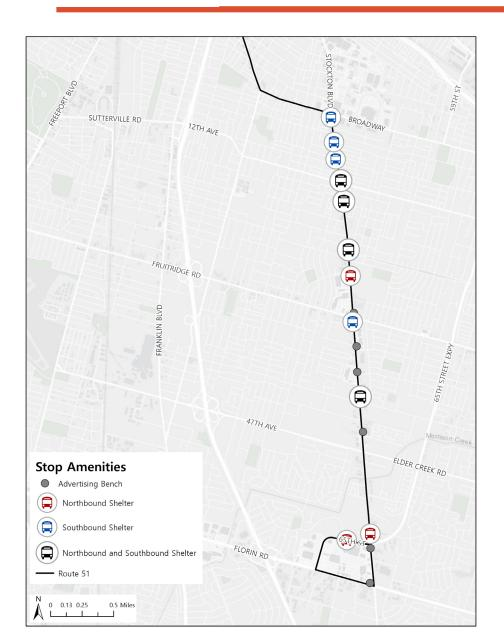
FARE USAGE

Only 15% of customers on the 51 bus pay for their trip in cash, while 2x as many pay using Connect Card taps. This indicates that there is likely less opportunity for SacRT to realize en route travel time savings related to fare payment or significant improvements from any future offboard payment investments.

Fare Type	Feb	% of
	Riders	Total
Connect Card Taps	24,112	30%
Students	17,864	22%
Cash	11,735	15%
Other Prepaid	7,747	10%
ZipPass	5,626	7%
Los Rios	3,845	5%
DHA	3,173	4%
Transfer	2,002	2%
Sr/Disable Monthly	1,321	2%
CSUS	993	1%
Daily pass Swipe	885	1%
Monthly Passes	556	1%
Discount Daily Pass	376	0.5%
Amtrak	139	0.2%
Total	80,374	

Source: SacRT, Casey Courtright, 3/12/2020

BUS STOP AMENITIES



SacRT currently has an advertising contract with Clear Channel for bus shelters and benches. SacRT provides locations for these amenities, and Clear Channel determines whether it will be an ad shelter or bench primarily based on ad salability.

Overall

- 23 bus stops (southbound); 8 have shelters
- 17 stops (northbound); 7 have shelters

Northbound & Southbound Shelters

- Stockton and 13th/14th Avenues
- Stockton and 17th Avenue/San Francisco Boulevard
- Stockton and Perry/21st Avenues
- Stockton and Lemon Hill Avenue

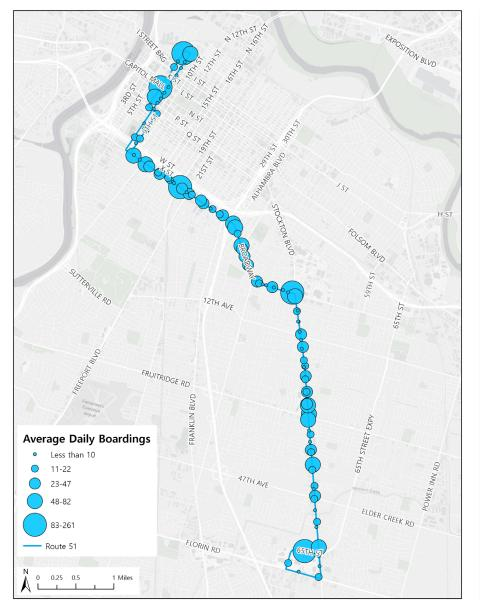
Northbound-Only Shelters:

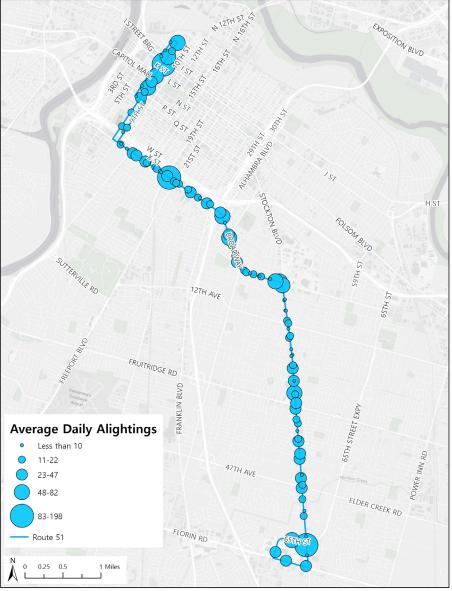
- 65th Street and Sky Parkway
- Stockton and 65th Street
- Stockton and Lawrence Drive

Southbound-Only Shelters:

- Stockton and Broadway
- Stockton and 9th Avenue
- Stockton and11th Avenue
- Stockton and Fruitridge Road

RIDERSHIP





The greatest average daily boardings and alightings along Stockton Boulevard occur at 65th Street & Sky Parkway, Stockton & 65th Street, Stockton & Broadway and Stockton & Fruitridge Road.

HIGH-LEVEL OPPORTUNITIES



The opportunities identified are designed to link mobility outcomes, transit service, and customer experience into a coordinated vision through partnership with the City of Sacramento and stakeholders in the corridor.

These opportunities align safety and infrastructure investments with City of Sacramento Vision Zero, while optimizing transit operational performance.

Opportunities are defined within a tiered investment strategy.

HIGH-LEVEL OPPORTUNITIES: TIERED INVESTMENT STRATEGY

Significant physical infrastructure improvements including construction in rights of way

Tier 3: Requires partner agreements with City or County, MPO, federal agencies to execute Requires environmental clearance

Major Capital Investments require long-term capital funding

Tier 2: Minor Capital

Physical infrastructure improvements including technology, signals, lighting, customer amenities, pavement markings, and safety improvements

Requires partner agreements with City or County to execute

Investments may require some mid-term capital programming or additional funding

Tier 1: Policy and Operations

Easy to implement
Influenced and driven by SacRT Staff
Decision making framework defined by SacRT
Fits within in current budget parameters
Strong opportunities for community collaboration, stakeholder engagement

Recommendations respond to customer feedback from field surveys and observation of physical and operating conditions of the corridor. This framework allows SacRT flexibility and adaptability to pursue strategies that build upon each other in a coordinated fashion to optimize limited resources creating objective triggers of performance and funding for pilots and long-term solutions.

HIGH-LEVEL OPPORTUNITIES

Tier 1: Policy and Operations Opportunities	
a. Establish corridor working group with City of Sacramento and community partners and stakeholders. Work towards mutually defined vision of success. Examples may include customer safety, pedestrian safety, and economic development.	g. Develop a comprehensive passenger access and amenities program.
b. Identify and develop operating and capital tactics around priorities defined by customers: Frequency; on-time performance; travel time; and span of service.	h. Evaluate and deploy stop spacing program, with special adherence to pedestrian safety vision of the City of Sacramento.
c. Improve quality of operator training to improve schedule adherence.	i. Develop partnerships with law enforcement, mental health, veteran affairs and ambassador programs for homeless and vagrant population.
d. Increase frequency to 10 minutes (peak or all day).	j. Enhance bus stop cleaning programming.
e. Update and enhance the transit amenity policy with greater objective criteria defining when and what amenities should be installed at bus stops.	k. Align bus stop and station design standards with City of Sacramento Vision Zero investments in the corridor.
f. Enforcement of on-street parking restrictions and turning movements.	I. Deploy skip stop service, minimal stops at: 65th, Fruitridge, Broadway, 21st, Capitol Mall, Downtown.

HIGH-LEVEL OPPORTUNITIES

Recognizing the ridership in the corridor, Stockton does have long term potential as a high capacity transit corridor. Care should be taken to collaborate with community partners to maintain the option for increased investment over time. As a strategy, SacRT should pursue investment strategies that build towards that scale in the future. The following table identifies infrastructure investments that could incrementally create capacity and direction towards arterial or bus rapid transit solutions over the next 20 to 30 years.

Tier 2: Minor Capital Investments	Tier 3: Major Capital Investments
a. Sidewalk and shelter amenity program	a. All-stop level boarding
b. Real time customer information resources at stops	b. All off-board fare collection
c. Improved street lighting at key stops and stations	c. Partial lane dedication
d. Rear door boarding, payment integration	d. Full corridor lane dedication
e. Super stops – level boarding, signage, and branding features at skip stops	
f. Transit Signal Priority	
g. Partial lane dedication in widened areas	
h. Queue by-pass	

CASE STUDY: ACCESSIBLE SHELTERS

Location: San Antonio, TX

Intervention: Covered shelters with comfortable

seating, sidewalk connections and ADA

accessibility

Actors:

VIA Metropolitan Transit
City of San Antonio
Texas DOT

Description:

VIA uses thresholds for ridership and wheelchair user activity to prioritize stop improvements—giving first priority to highest ridership stops without shelters, followed by stops without sidewalk access or a shelter. Because VIA coordinated bus stop changes with the DOT, shelter foundations and ADA improvements were included and paid for in planned roadway projects.

Cost: ~\$6,000 per shelter

Timeline: 3 years





Source: https://transitcenter.org/taking-bus-stops-from-sorry-to-superb/

Results: 1,000 shelters.
95% of trips now begin at an accessible stop.

CASE STUDY: BUS BULBS/PLATFORMS

Location: Los Angeles, CA

Intervention: Modular, recycled plastic elevated platforms.

Actors:

City of Los Angeles – Department of Transportation, Bureau of

Street Services

Description:

Modular bus platforms were installed on 2 intersections on First Street between Main and Spring in Downtown LA. The platforms allow buses to avoid merging with traffic after stopping and decrease boarding and alighting times.

Ramps were provided to share the platforms with an existing bike lane.

Cost:

Bus platforms: \$20,000 - \$50,000

Timeline: 6 months



Source: https://la.streetsblog.org/2017/10/18/eyes-on-the-street-bus-platform-pilot-on-first-street-in-dtla/

Immediate Opportunity

SacRT owns four (4) modular bus stops. SacRT could coordinate with the City of Sacramento to pilot the use of modular bus stops at one or more high-use stops, such as Stockton and Fruitridge. A pilot will allow observation and measurement of impacts on traffic and transit speeds, as well as feedback from customers, operators, and the general community.

CASE STUDY: BUS-ONLY LANE DURING PEAK PERIODS*

Location: Everett, MA

Intervention: AM peak bus-only lane pilot and permanent striping.

Actors:

City of Everett – Planning and Development Department, Public Works Department

MBTA

Pilot Description:

The City of Everett and MBTA created a temporary southbound, AM peak-hour bus lane on Broadway between Glendale Square and Sweetser Circle. Cones were installed from 4AM-9AM. Flashing signs and public work officers were used to enforce bus-only traffic. The pilot helped determine that 12' is an optimal width for a bus lane.

Permanent Lane:

After favorable results in the pilot, the bus-only lane was made permanent through striping and a Transit Signal Priority. Along with the bus-only lane, 2 modular, plastic boarding platforms were added to key intersections. A shared bike lane was included in the final design.

Cost:

Pilot: Labor

Permanent Lane: Striping Cost: \$130,000; Bus Platforms: \$50,000 each

Timeline: 1.5 months

*Based on Stockton Blvd data, PM Peak lanes would be recommended over AM Peak lanes.



Source: https://www.bostonglobe.com/metro/regionals/north/2016/12/21/everett-hails-bus-only-lane-broadway-success/9wDjozXVolbCkz2ziPf9IJ/story.html

Results: Travel time was reduced by 20-30% during first week of the pilot. Trips were made more consistent and public feedback was very favorable.

CASE STUDY: QUEUE JUMP LANES

Location: New York, NY

Intervention: Queue jump lanes are short bus lane segments

that allow buses to cut ahead of other traffic at signal

intersections.

Actors:

MTA

NYC DOT

Description: NYC DOT installed 3 queue jumps along 86th Street in Manhattan, served by route M86.



Source: https://nyc.streetsblog.org/2015/07/02/eyes-on-the-street-queue-jump-bus-lanes-await-delayed-m86-sbs/

Results: Travel time decreased by 10%. Ridership up by 7%.

CASE STUDY: OFF-BOARD FARE COLLECTION

Location: Chicago, IL

Intervention: Pre-paid bus boarding pilot during the afternoon

peak.

Actors:

CTA

Description:

To improve bus boarding time, the CTA started a pilot program to test off-board fare collection in 4 locations in Chicago. The CTA installed fencing to create a "paid" area, as well as a Ventra vending machine and mobile fare validators.

Cost:

\$77,000 (includes labor, Ventra vending machine, mobile barriers, sandwich boards) + annual costs to enforce fare

Timeline: 3-6 months



Source: <a href="https://activetrans.org/blog/prepaid-bus-boarding-pilot-program-expandsoverlay-contextblog-prepaid-bus-boarding

Results: 54% reduction in boarding times across the four pilots. 90% of customers who staff surveyed were satisfied with the prepaid process.

CASE STUDY: TRANSIT SIGNAL PRIORITY

Location: AC Transit - Oakland, CA

Intervention: Gives transit vehicles priority at traffic lights. Cost-effective method

to improve transit travel time and reliability.

Actors:

AC Transit

ACCMA

San Pablo SMART Corridor

Project Description:

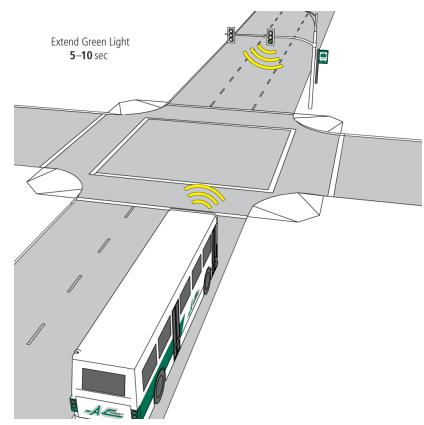
AC Transit installed emitters on 21 buses and ACCMA installed TSP at 62 intersections along San Pablo, a 14-mile corridor. Most bus stops were already far-side, but some were relocated to ensure TSP was utilized correctly.

Cost:

Emitter per bus: \$600

Intersection: \$35,000

Timeline: 18 months for total implementation



Source: http://www.actransit.org/?attachment_id=38122

Results: 9% Time Savings

CASE STUDY: CORRIDOR PREPARATION FOR BRT

Location: Indianapolis, IN

Intervention: Blue Line Bus Rapid Transit

Actors:

IndyGO

Indianapolis MPO

Central Indiana Regional Transportation Authority

Indianapolis Department of Public Works

Description:

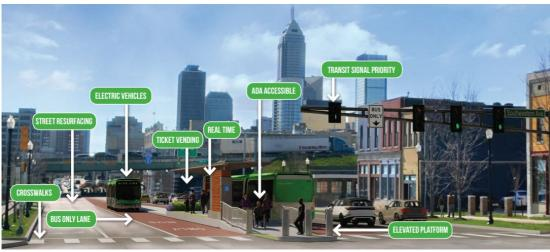
The Blue Line is a planned BRT project serving a 24-mile corridor that is currently served by IndyGO's highest ridership route. It will include increased frequency (every 10 minutes), level boarding, proof-of-payment fare collection, and 0.5-1 mile stop spacing. The corridor includes residential and commercial, with some auto-centric commercial portions. Transitioning of the corridor for BRT will be a 10+ year process.

Cost: \$200 million

Timeline:

Alternatives Analysis - 2013 5%-10% Design - 2018 30% Design – 2019 Estimated launch - 2025





Expected Results: As much as 30% reduction in travel times. Supports identified TOD nodes and economic development areas.

CASE STUDY: CORRIDOR PREPARATION FOR BRT

Location: Atlanta, GA

Intervention: Campbellton Road Bus Rapid Transit

Actors:

MARTA

City of Atlanta

Description:

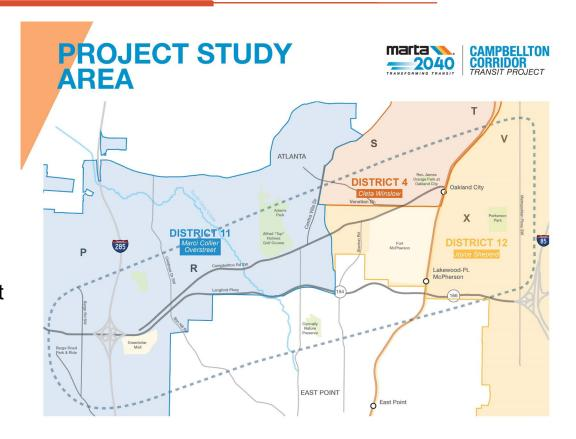
High-capacity transit improvements are planned for a 5.7-mile segment of Campbellton Road, a mixed residential and commercial corridor targeted for redevelopment efforts and currently served by one of MARTA's busiest routes. The project includes evaluation of transit-oriented development and joint-development strategies to spur economic development. MARTA increased frequency of local bus service in 2018 as a precursor to BRT.

Cost: \$125 million

Timeline:

Alternatives Analysis – 2020/2021

Estimated launch - 2031



Expected Results: Economic redevelopment, safety improvements, equity

CASE STUDY: CORRIDOR PREPARATION FOR BRT

Location: Detroit, MI

Intervention: Gratiot Avenue Bus Rapid Transit

Actors:

RTA of Southeast Michigan

Description:

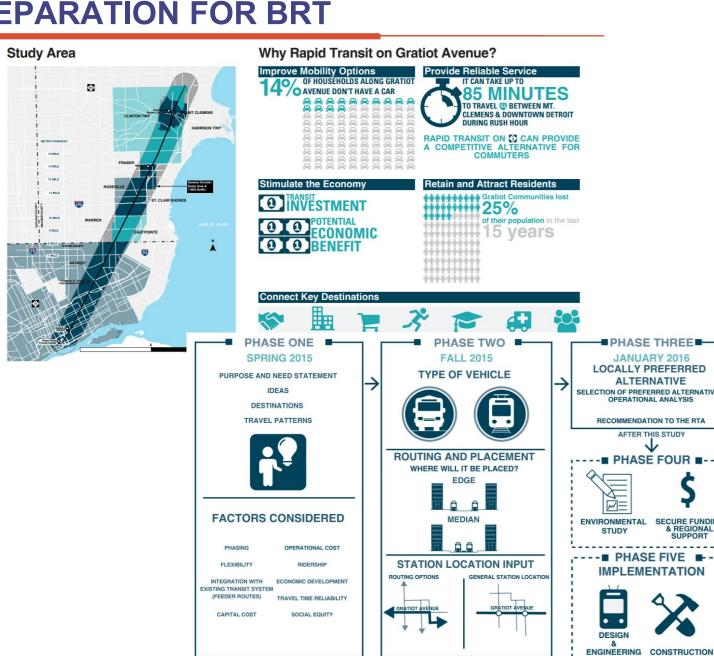
Gratiot Avenue is the 2nd highest priority corridor in the region for BRT and is planned to have increased frequency (10 minutes peak/15 minutes off peak), stations spaced 1-1.5 miles apart, and dedicated lanes. In the interim, they have been able to increase frequency in the corridor through interlining with SMART and DDOT, co-branded buses, skip stops, and expanded span of service. The corridor has experienced a spike in ridership as a result.

Cost: \$255 million (\$10 million-\$11 million per mile)

Timeline:

Planning - 2016

Estimated launch - TBD



IMPLEMENTATION



An initial opportunity for implementation brings SacRT's Stockton Boulevard strategy into alignment with the City of Sacramento's Vision Zero initiative for the corridor.

The City of Sacramento has conducted analysis to improve pedestrian safety along Stockton Boulevard. This moment creates an opportunity for collaboration with the City, promotes the safety of SacRT customers, and creates opportunities to make customer-focused service improvements.

SacRT should give attention to the recommendations and work in partnership to preserve opportunities for flexibility and future expansion through the relationship in this corridor.

HIGH-LEVEL OPPORTUNITIES – Vision Zero Collaboration

TransPro completed a review of a presentation developed by Nelson Nygaard for the City of Sacramento, which included options under consideration by the City for a segment of the Stockton Boulevard corridor selected for Vision Zero improvements. TransPro reviewed the information in the presentation and cross referenced it with Service and Design standards of SacRT. Following are observations that SacRT may wish to consider in determining its approach to aligning service and investment with the City's Vision Zero initiative on Stockton Boulevard. Resolution of conflicts in standards will give clarity to SacRT in its long-term approach to service in the corridor while working collaboratively with the goals of the City in this segment of Stockton.

Vision Zero Corridor Solutions Impacting SacRT

- **Driveway consolidation** this should have a positive impact on transit operations, with fewer opportunities for conflict or delays with other vehicles pulling in or out of driveways.
- Bus stop consolidation while this may be possible in some targeted areas, this was one of the lowest rated options by Route 51 customers for high-capacity corridor improvements.
- **Signal cycle changes and infrastructure -** this should be assessed for impact on transit operations, and to extent possible, accommodate priority for transit vehicles at key intersections.
- Additional pedestrian/bicyclist scale lighting while Route 51 customers were less likely to cite issues with lighting than other
 potential high-capacity corridor routes, these interventions would benefit SacRT customers, who primarily access the stops by walking.
- **More protected crossings** Route 51 customers cited unsafe crossings as their number one barrier to accessing bus stops, though the percentage reporting this as a barrier was lower than in other corridors.
- **Speed up transit at major intersections –** based on segments of high ridership and highest transit delay, the potential queue jumps at Broadway, 21st, Fruitridge, 47th appear to be in alignment with where SacRT would target improvements.
- Better bus stop amenities Route 51 customers rated benches and shelters at stops as a top priority and investments in permanency of stops can support longer-term high-capacity transit investments.

HIGH-LEVEL OPPORTUNITIES – Vision Zero Collaboration

In addition to overall considerations, a number of specific design-related observations are noted below. As the City of Sacramento makes final determinations regarding design and allocation of street space, it is important that the needs and implications for transit be fully understood.

Shared Bus/Bike Lanes

One of the City of Sacramento's options includes a 13' shared bike and transit facility. Due to the potential conflicts between buses and cyclists that could pose a risk to safety, this type of design should be carefully reviewed by SacRT Operations and Safety Divisions before final determinations made. The only shared lane bike and bus facility speculated in SacRT design guidelines is a shared cyclotrack in one concept of a mid-block bus stop configuration.

Lane Widths

SacRT design guidelines assume 12' lane widths, while the General Purpose (GP) lane width in the City's design work is 11'. Additional design configuration options assume a 10' lane width for various mid-block bus stop, but without a bike facility. This is an element that should also be reconciled before final design.

SacRT design guidelines have clear specifications about parking in lanes for right turn movements, which should be reflected in any City design recommendations.

Queue Jumps

SacRT has queue jump guidelines that require reconciliation with the City's designs on accel lane length, taper, near/far side location, specifications, safety and mobility objectives at each proposed instance. Our recommendation is that SacRT leverage the Complete Streets/Vision Zero opportunity to increase far side operation.

HIGH-LEVEL OPPORTUNITIES – Vision Zero Collaboration

The Vision Zero improvements also provide an opportunity for shared goals and investment in the Stockton Boulevard corridor. Below are opportunities of potential alignment on locations and the share of investment in infrastructure to execute:

- Alignment of SacRT's standard for midblock crossing with proposed instances by the City in the study area
- For future skip stop, ART-like service, or stops with all door boarding consider special branding of stop signage infrastructure (update standard accordingly)
- Potential alternative configuration for mid-block bus stop and bike/ped facility spacing
- Floating transit island between bus/GP lane and bike/ped facility appears to align with one of the City's proposed
 options with features for configurations with on-street parking
- Alignment of City's accommodations of parallel berth requirements for 40' & 60' vehicles

IMPLEMENTATION: POLICY AND OPERATIONS

Opportunity	Cost Range	Timeframe	Partners Needed	Potential Revenue Sources	Next Actions	Trigger Conditions
Establish a clear purpose and vision for Stockton Blvd. Corridor	<\$25,000	<6 months	City of Sacramento, SACOG, Sacramento County	General fund; 5307; STP Funds	Convene working group	Condition met
Define and prioritize corridor in the context of the SacRT network	<\$25,000	<6 months	City of Sacramento, SACOG, Sacramento County	General fund; 5307; STP Funds; CMAQ	Complete High- Capacity Transit Study	Capital ProgramPlanHigh-CapacityTransit Study
Prioritize customer and stakeholder tactics	<\$25,000	<6 months	City of Sacramento, corridor stakeholders	General fund	Develop tactics for addressing findings of Rt. 51 customer survey	 Customer Satisfaction Survey Results (ongoing)
Improve quality of operator training for schedule adherence	<\$25,000	<6 months	None	General fund	Meet w/ Ops staff to update training	Condition met
Increase frequency to 10 minutes (peak or all day)	\$140,000- \$380,000	<6 months	None	General fund; 5307; STP Funds	Continue to monitor customers per revenue hour	Several months of increased customers per revenue hour 58

IMPLEMENTATION: POLICY AND OPERATIONS

Opportunity	Cost Range	Timeframe	Partners Needed	Potential Revenue Sources	Next Actions	Trigger Conditions
Update and enhance the transit amenity policy with greater objectivity for amenities	<\$25,000	<6 months	City of Sacramento, corridor stakeholders	General fund; 5307; STP Funds	Review bus amenities policy in alignment with customer priorities	Condition met
Enforcement of on- street parking restrictions and turning movements	<\$25,000	Ongoing	City of Sacramento	N/A	Observe areas of corridor with highest delay to identify any enforcement issues; discuss with City	Ongoing
Deploy skip stop service, minimal stops at: 65th, Fruitridge, Broadway, 21st, Capitol Mall, Downtown	Varies – potential to be revenue neutral if reduce headways on non-skip stop trips	12-24 months	None	General fund; 5307; STP Funds	Develop list of priority stops for targeted boardings and alightings	Increases in proportion of customers traveling between major stops (or within .25 mile of major stops)

IMPLEMENTATION: MINOR CAPITAL

Opportunity	Cost Range	Timeframe	Partners Needed	Potential Revenue Sources	Next Actions	Trigger Conditions
Super stops – level boarding, signage, and branding features at skip stops	Modular bus platforms (free – already owned by SacRT)	6 months-1 year	City of Sacramento, corridor stakeholders	For additional stops: General fund; Capital Grants; 5339	Meet with City of Sacramento and corridor stakeholders to identify pilot location(s)	Condition met
Queue by-pass	\$2,000 - \$400,000 (if existing roadway can be re-purposed with signage and striping vs. completely new construction)	Pilot – 6 months Permanent – 1- 2 years	City of Sacramento	STP Funds; General fund; CMAQ	Meet with City of Sacramento and corridor stakeholders to identify pilot location(s) in conjunction with modular bus stops	 Conditions met for pilot Pursue permanent solution if pilot successful
Transit Signal Priority	Depending on technology Intersection: \$2,500- \$40,000 Bus: \$50-\$2,500	1-2 years	City of Sacramento	General fund; Capital Grants; 5339	Meet with City of Sacramento to discuss TSP priorities and SacRT Ops to discuss onboard vehicle technology needs	Peak hour bus volume of 10-15 buses/hour and/or 400-600 customers/hour 60

IMPLEMENTATION: MAJOR CAPITAL

Opportunity	Cost Range	Timeframe	Partners Needed	Potential Revenue Sources	Next Actions	Trigger Conditions
Partial lane dedication	\$50,000-\$100,000 per mile	Pilot – 6 months to 1 year Permanent – 2 years minimum	City of Sacramento	STP Funds; General fund; CMAQ; Small Starts (less competitive for partial lanes)	Work with City of Sacramento to pilot application in conjunction with modular bus stops	 Conditions met for pilot Pursue permanent solution if pilot successful
Full corridor lane dedication	\$50,000-\$100,000 per mile	5-10 years	City of Sacramento	STP Funds; General fund; CMAQ; Small Starts	See above	 Shared vision of BRT in the corridor Momentum on redevelopment that is transit-friendly

IMPLEMENTATION: MAJOR CAPITAL

Opportunity	Cost Range	Timeframe	Partners Needed	Potential Revenue Sources	Next Actions	Trigger Conditions
Off board fare collection	Fare collector/validator machines: \$25,000- \$35,000 per TVMs: \$3M-\$8M (total estimated for corridor)	1-2 years	City of Sacramento	STP Funds; General fund; CMAQ	Identify systemwide goals and strategy for offboard fare payment	Investment in "Super Stops" (see page 59)
Level boarding	Permanent bus bulbs: \$40,000- \$80,000 depending on site constraints and length and width of extension	1-2 years	City of Sacramento	STP Funds; General fund; CMAQ	Test location(s) and outcomes through pilot installation of modular bus stops	Successful pilot of modular bus stops

CONCLUSION

Partnerships and coordination are key to success in this corridor, with an opportunity for SacRT to shape decisions affecting the customer experience and greater community. As the entity with primary responsibility for right-of-way, the City of Sacramento is an especially critical partner in efforts to enhance transit service along Stockton Boulevard, and there is opportunity to leverage the shared interest in enhanced safety and mobility for users of the corridor. The following recommendations address the immediate opportunities for increased coordination between the City of Sacramento and SacRT.

- 1. Programmatic/Operating Agreement/Memorandum of Understanding This would formalize how SacRT and the City of Sacramento engage with one another as partners in the corridor. For example, this agreement could address standards for investment, how the City is engaged before SacRT makes major operational changes in this corridor, how SacRT would be engaged before the City makes major changes to the right-of-way, and other key elements affecting the corridor. Early and clear definitions of success for both partners will assure long-term success for safe mobility throughout the corridor.
- 2. Pedestrian Safety Enhancements Unsafe street crossings and lack of lighting were identified in the customer survey as barriers to customers accessing transit in this corridor, while safety waiting for the bus was one of the lowest rated areas of satisfaction. Customers also rated amenities like benches, Wi-Fi, and USB charging outlets as being most important to their experience. Improving the environment in the vicinity of major stops and crossings would benefit SacRT as well as support the City's Vision Zero goals. Recommended areas of focus and shared investment include:
 - Stockton and 65th St
 - Stockton and Broadway
 - Stockton and Fruitridge
- 3. Demonstration Project Opportunities As a high-ridership transit corridor, there are opportunities to test enhancements like bus bulbs and queue jumps as pilots, allowing the City and SacRT to evaluate whether any improvements to customer experience, mobility, or safety warrant further investment in more permanent solutions. SacRT has 4 modular bus stops ready to deploy. These could be deployed for several months at stops such as Stockton/Fruitridge and Stockton/Broadway. In general, data suggests that enhancements to the corridor between Stockton/Fruitridge and Florin Towne Centre would have the biggest impact on customers based on the combination of existing ridership levels and level of delay.

APPENDIX: POTENTIAL SEGMENTS FOR BUS-ONLY LANES

Location: Between Florin and Fruitridge

Purpose: To overcome peak delays, particularly in the afternoon, a dedicated lane in this segment will expedite bus travel time and boarding at key loading and unloading areas. This segment of the corridor experiences the most consistent amount of schedule deviation.

Potential Applications: SacRT and the City of Sacramento can collaborate on a full dedication of the segment or initially start with afternoon peak segments via a pilot using temporary lane marking, signage, and soft barriers.


Location: North of Broadway, in the Central Business District (CBD)

As Stockton links into the traditional grid of the CBD, bus speeds reduce significantly with increased stops, cross streets, traffic signals, and vehicular and pedestrian traffic. This segment offers SacRT the potential to explore lane dedication in downtown Sacramento and serve as a pilot for other vehicles operating in the downtown.

Potential Applications: Identifying one segment of the downtown routing on the 1-way pair of 8th and 9th Streets offer a highly visible pilot application to test and collect safety, speed and other relevant data to inform future bus only applications in the system.

Additional Benefits:

- Increase visibility of transit service in the corridor
- Influence calming of motorized vehicle traffic in the remaining general purpose lanes
- Expedite boarding and alighting at congested stops such as Stockton & Fruitridge and Stockton and Broadway
- Works best in tandem with signal priority or preemption. Initial lane dedication investment sets the stage for a higher tier infrastructure investment



Dedicated Curbside Bus Lane

Source: https://nacto.org/publication/urban-street-design-guide/street-design-elements/transit-streets/dedicated-curbside-offset-bus-lanes/



Source: https://nacto.org/publication/urban-street-design-guide/street-design-elements/transit-streets/dedicated-curbside-offset-bus-lanes/

RESOLUTION NO. 21-05-0049

Adopted by the Board of Directors of the Sacramento Regional Transit District on this date:

May 10, 2021

APPROVING THE HIGH CAPACITY BUS CORRIDOR STUDY

NOW, THEREFORE, BE IT HEREBY RESOLVED BY THE BOARD OF DIRECTORS OF THE SACRAMENTO REGIONAL TRANSIT DISTRICT AS FOLLOWS:

THAT, the Board hereby approves and adopts the High-Capacity Bus Corridor Study for the Capital Region, attached hereto as Exhibit A, as prepared by staff and directs staff to move forward with the recommendations presented in the report.

	STEVE MILLER, Chair
ATTEST:	
HENRY LI, Secretary	
By:	_
Cindy Brooks, Assistant Secretary	



High Capacity Bus Service Study

Task 3.5 - Final Report

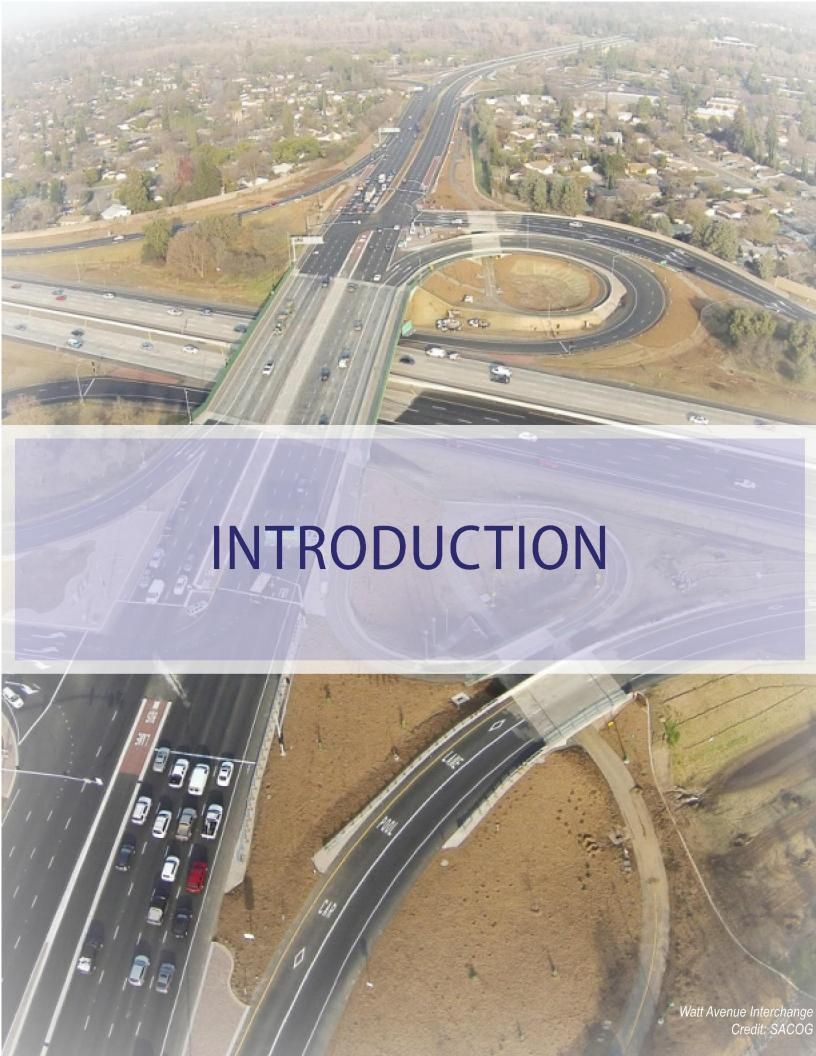
May 2021





Produced by





INTRODUCTION

Sacramento Regional Transit (SacRT) has been investing in initiatives to promote and improve transit throughout its service area. In 2018, Caltrans awarded SacRT with funding from the Sustainable Transportation Planning Grant Program to develop, prioritize and conceptually plan for an effective high capacity bus system in the Sacramento Region. Work funded through this award will be completed through the SacRT High Capacity Bus Service Study.

High capacity transit is characterized by fixed routes, higher frequency, faster speeds, limited stops, efficient operations, traffic signal prioritization, and branding infrastructure. When compared to light rail, high capacity transit is less infrastructure intensive, provides more flexibility and has lower capital and operating costs.

"Hi-Bus" and "Bus Rapid Transit" networks were prominently featured in SacRT's 2009 Transit Action Plan, and in Sacramento Area Council of Government's (SACOG) 2016 Metropolitan Transportation Plan/Sustainable Communities Strategy (MTP/SCS). In 2018, SacRT undertook a comprehensive look at the

existing transit system, which resulted in the SacRT Forward Network Plan and began implementation of recommendations in September 2019. This High Capacity Bus Service Study builds off existing policies, regulations, and findings from previous studies.

The following corridors have been identified for further examination in this study:

- Sunrise Boulevard
- Watt Avenue
- Florin Road
- Arden Way
- Stockton Boulevard¹

Which Corridors in the SacRT Service Area are Best Suited for High Capacity Bus Service?

Over the past decade, the Sacramento Region has developed a transit vision that includes enhanced bus service, as seen in the 2009 SacRT Transit Action Plan and the SACOG 2016 Metropolitan Transportation Plan/Sustainable Communities Strategy (MTP/SCS). Both plans contain a network of

¹ Stockton Boulevard, since it is part of a broader effort with the City of Sacramento Corridor Project, was taken out of this study and was analyzed through a separate review process in collaboration with the City of Sacramento.

corridors that are potential candidates for high frequency service and complementary capital investments to improve speed, reliability, and customer experience. There are **eleven corridors** that both the SacRT Transit Action Plan and the SACOG MTP/SCS identify as candidates for high-capacity improvements.

Screening Criteria

The eleven corridors were screened based on the following criteria:



Transit Supportive Land Uses:

Located in an area that can support high capacity transit – with higher residential or employment density, potential for future development, and major destinations along the corridor.



Transportation Network
Connectivity: Potential for
connection with existing high
capacity transit (e.g. light-rail) or
links to an existing transit center.



Existing SacRT Service: Corridor already supports 15-minute service or has existing transit service.



Geographic Distribution: Potential to serve different markets in SacRT service area. For example, the list of corridors should include a mix of north-south and east-west corridors and represent a mix of locations in the SacRT service area.

Table 1: Screening of the Corridors

		Orientation	Transit Supportive Land Use	Transportation Network Connectivity	Existing SacRT Service	Geographic Distribution
\Diamond	Watt Avenue	North-South				
\Diamond	Sunrise Boulevard	North-South	Ø	Ø	Ø	⊘
\triangle	Arden Way	East-West	Ø	Ø		O
	Bradshaw Road	North-South				
	Elk Grove Boulevard	East-West				
	Laguna Boulevard	North-South				
\Diamond	Stockton Boulevard [1]	East-West	②	Ø	Ø	⊘
\Diamond	El Camino Avenue [2]	East-West	•		Ø	
	Calvine Road	East-West		igoremsize		
	Fair Oaks Boulevard	East-West				
\Diamond	Florin Road	East-West	②	Ø	O	②

^[1] Stockton Boulevard is being studied as part of a separate effort, and thus is not included in this report. [2] El Camino Avenue was included as part of the study because it is close and parallel to Arden Way, even though it only has two check marks.

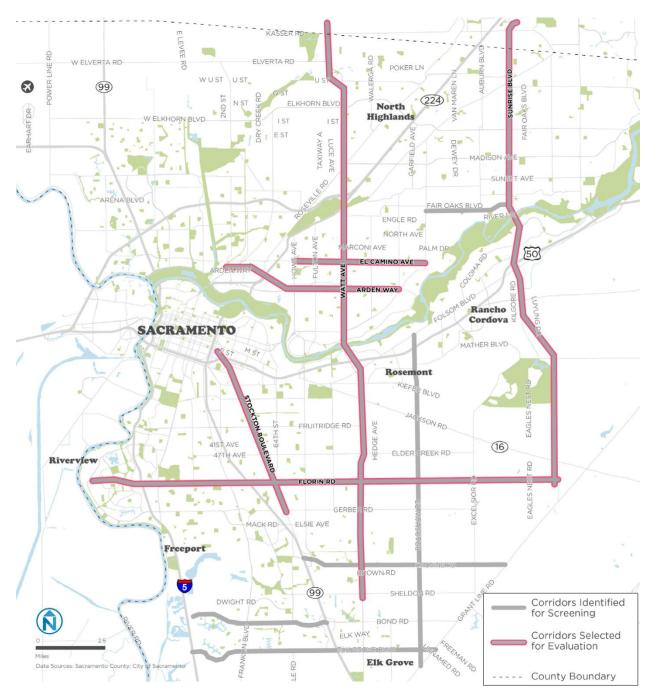


Figure 1: Corridors Identified for Screening and Selected as part of the Study

Key Findings

This study takes the high capacity bus corridors identified in the regional planning documents to the next step by identifying spot improvements, defining a long-term vision for High Capacity Bus Service (HCBS) in the corridors, and identifying potential partners for implementation.

Watt Avenue and Arden Way warrant improvements to existing service and spot improvements to increase transit speed and reliability in the short term. These two corridors could be good candidates for HCBS in the future as each corridor develops. Watt Avenue would be a particularly good candidate, as an increased number of projects and political support has been accelerating development along the corridor. Florin Road has bus service that would support HCBS but struggles to get political buy-in to move improvements forward. Sunrise Boulevard is a candidate for mid- and long-term investments in service and capital improvements, which would lay the foundation for HCBS. El Camino Avenue is wellpositioned for spot treatments to improve speed and reliability but would not support HCBS. Therefore, it was not carried forward into the recommendation stage of the study.

Report Organization

This report is separated into six sections:

 Corridor Review: This section gives an overview of the five corridors that were selected through the screening process. It highlights key opportunities and challenges for each corridor. This section

- summarizes *Technical Report 1: Existing Conditions*.
- Stakeholder Engagement: This section presents the key outreach activities that took place during the project. They include stakeholder interviews, on-board surveys, online surveys, and a virtual public workshop. This section summarizes Technical Report 2: Outreach.
- Corridor Evaluation: This section reviews the key elements that were evaluated to determine which corridors would support HCBS. This section summarizes Technical Report 3.1: Corridor Prioritization.
- Phasing and Improvements: This section recommends incremental improvements along each corridor to build faster, more direct, and more reliable service in order to prepare the corridor for HCBS. It also suggests multimodal improvements to make the corridor more accessible for pedestrians and cyclists. Finally, this section includes a long-term vision for each corridor, including potential transfer points, terminal points, and phasing for the future HCBS service. This section summarizes Technical Report 3.2: Development of Routes.
- Implementation Strategies: This section reviews capital and operating costs, potential funding sources, and partnership strategies.
- Next Steps: This section highlights actionable items that SacRT can do to implement the strategies and improvements recommended in this report.



CORRIDOR REVIEW

This section presents an overview of the corridors. For more information, please refer to *Technical Report Task 3.1: Existing Conditions* in the appendix. Each overview includes a summary of the corridor and a review of existing transit services. It also includes demographic data for employment² and housing³. A summary table of opportunities and challenges is also presented at the end of each corridor section. The five corridors reviewed include:

- Arden Way
- El Camino Avenue
- Florin Road
- Sunrise Boulevard
- Watt Avenue



Figure 2: Sunrise Boulevard



Figure 3: Arden Way at Arden Fair

² US Census Bureau – Workplace characteristics in Longitudinal Employment Household Dynamics Program 2017

³ U.S. Census Bureau, 2013-2017 American Community Survey 5-Year Estimates, Table B-01003

Arden Way

Overview

Length: 6.3 miles

Boundaries: Del Paso Road to Fair Oaks

Boulevard



Destinations

- Kaiser Permanente Sacramento Medical Center and Medical Offices (A)
- Howe Bout Arden Shopping Center Arden Fair Mall (B)
- Arden Fair Transit Center (C)
- Cal Expo Fairgrounds (D)
- Blue Line Arden/Del Paso Station

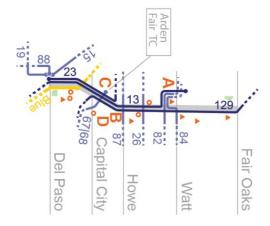


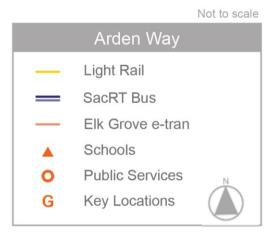
Transit Connections

- Bus 22, 23, 29, 67, 68, 13, 15, 19, 22, 23, 88, 129
- Blue Line

Community Characteristics:

	Corridor Total
Total Number of Jobs	48,131
Total Number of Residents	50,407





Note: El Camino Avenue and Arden Way serve similar markets since they are parallel corridors located one mile apart. This analysis will determine which one has the greatest potential of success.

Disadvantaged	Opportunity	Low-Income	Commercial	Smart	Transit
Communities	Zones	Communities	Corridors	Growth Street	Priority Area
			From Ethan Way to Watt		
			Avenue		

Existing Transit

	Weekdays	Saturdays	Sundays & Holidays
13	Every 45 minutes	Every 45 minutes	Every 45 minutes
	between 5:53 AM and 9:21 PM	between 8:01 AM and 8:55 PM	between 9:01 AM and 7:40 PM
23	Every 30 minutes	Every 30 minutes	Every 45 minutes
	between 5:12 AM and 11:15 PM	between 6:27 AM and 7:37 PM	between 8:43 AM and 8:08 PM
129	Every 30 minutes	No Service	No Service
	during peak hours		



Arden Way is an east-west roadway with high traffic flow (with an AADT of over 25,000) and transit volume.

Arden Fair Transit Center, located near the intersection of Arden Way and Heritage Lane, serves as a bus stop or terminal to Routes 22, 23, 29, 67, and 68. In addition, the Blue Line Arden/Del Paso Station serves as a transit hub, connecting Routes 13, 15, 19, 22, 23, 88, and the Blue Line. Within the study corridor, Arden Way is served by Routes 13 and 129, with a smaller portion also covered by Route 23.

SacRT Forward improvements rerouted a portion of Route 13, changing its path from North Market Boulevard to San Juan Road. A commuter route (Route 129) was introduced

during peak hours to provide service between Arden Arcade Area and Downtown Sacramento.

As for employment density, the portion between Del Paso Boulevard and Watt Avenue shows moderate to high employment density and the area east of Watt Avenue shows low employment density. It should be noted that Arden Way between Howe Avenue and Watt Avenue has a significantly higher concentration of commercial uses compared to adjacent east-west corridors.

Table 2: Arden Way Corridor Opportunities and Challenges

	Opportunities	Challenges
Existing Transit Service	 High level of combined frequency on Lines 13 and 23 Express bus to Downtown Sacramento with stops on Arden Way 	 Overlapping bus routes serving different parts of the corridor Most productive route (23-El Camino) does not travel the entire corridor Continuous route (13-Natomas/Arden) is infrequent and has low productivity
Network Connectivity	Connections to the Gold LineConnections to north-south bus lines	
Land Use	 Significant employment along corridor High employment density around Arden Fair Mall 	 Low residential density east of Watt Avenue Large parking lots between street and front of buildings
Pedestrian and Bicycle Environment	 Pedestrian amenities (shelters and benches) for transit riders at Del Paso/Arden Station 	Gaps in sidewalks and bike lanes along the corridor
Street Configuration	Wide street with median and turn lanes could increase feasibility of transit priority lanes (business access transit, queue jump or bus- only lanes)	Large intersections for pedestrian crossings
Equity	 High incidence of zero-car households 	
Stakeholder Support		Not mentioned in stakeholder interviews
Project Development	High traffic levels means that spot treatments such as traffic signal priority would be valuable time- savers	SACOG does not specify Arden Way projects that would allow HCBS in their 2020 MTP/SCS, showing a lack of political support for HCBS in this corridor

El Camino Avenue

Overview

Length: 4.7 miles

Boundaries: Howe Avenue to Fair Oaks

Boulevard



Destinations

Country Club Plaza (A)

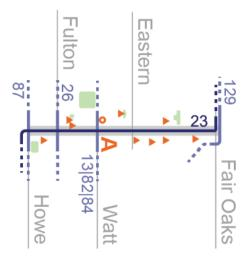


Transit Connections

Bus 87, 26, 13, 82, 84, 129

Community Characteristics:

	Corridor Total
Total Number of Jobs	10,756
Total Number of Residents	40,356



El Camino Avenue

Light Rail
SacRT Bus
Elk Grove e-tran
Schools
Public Services
G Key Locations

Note: El Camino Avenue and Arden Way serve similar markets since they are parallel corridors located one mile apart. This analysis will determine which one has the greatest potential of success.

Disadvantaged Communities	Opportunity Zones	Low-Income Communities	Commercial Corridors	Smart Growth Street	Transit Priority Area
	•	•	From Ethan Way to Watt Avenue		

Existing Transit

	Route 13
Weekdays	Every 45 minutes
-	between 5:53 AM and 9:21 PM
Saturdays	Every 45 minutes
_	between 8:01 AM and 8:55 PM
Sundays &	Every 45 minutes
Holidays	between 9:01 AM and 7:40 PM



Boardings

- 1,568 weekday
- 1,145 Saturday
- 674 Sunday

El Camino Avenue provides an east-west connection for the region, intersecting with major roads such as Watt Avenue and Howe Avenue. However, it does not connect to any light rail stations. Route 23 serves El Camino Avenue for its entire length. Route 23 can offer important connections between the

Sunrise Transit Center and the Arden/Del Paso Blue Line Station.

Small schedule improvements were made to Route 23 as part of the SacRT Forward Network changes.

Table 3: El Camino Avenue Opportunities and Challenges

	Opportunities	Challenges
Existing Transit Service	 Relatively productive route with 30-minute midday service Opportunity to improve frequency on Route 23 travels along El Camino between Ethan and Fair Oaks 	Below average on-time performance of Route 23
Network Connectivity	Connects with several north-south routes	No direct connection to light rail via El Camino Avenue; Route 23 connects with light rail at Arden Way
Land Use	 Mixed use land uses with commercial nodes at major intersections 	Low density residential land useAuto-oriented uses west of Ethan Way
Pedestrian and Bicycle Environment	Bike lanes and sidewalks along parts of El Camino	Gaps in sidewalks and bike lanes along the corridor
Street Configuration	 Center turn lane and frontage road could increase feasibility of transit priority treatments 	No on-street parking limits, opportunity for transit facilities (e.g., bus lanes, bulb-outs)
Equity	High incidence of low-income residents and zero-car households	
Stakeholder Support	 Stakeholders suggested that El Camino would likely be a better alignment than Arden due to its 15- minute service. 	
Project Development		SACOG does not specify EI Camino Avenue projects that would allow HCBS in their 2020 MTP/SCS, showing a lack of political support for HCBS in this corridor

Florin Road

Overview

Length: 11.7 miles

Boundaries: Riverside Boulevard to Bradshaw Road through Meadowview,

Parkway, Florin, I-5 and SR-99



Destinations

- Florin Towne Centre
- Riverfront
- Luther Burbank High School

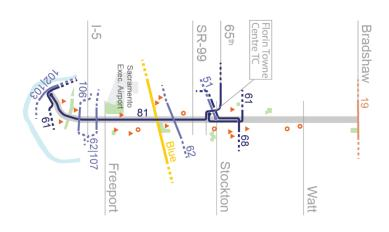


Transit Connections

- Florin Towne Centre Transit Center
- Bus: 51, 61, 68, 81
- Blue Line

Community Characteristics:

	Corridor Total
Total Number of Jobs	20,417
Total Number of Residents	106,447



		Not to scale
	Florin Road	
	Light Rail	
_	SacRT Bus	
	Elk Grove e-tran	
_	Schools	
0	Public Services	N
G	Key Locations	

Disadvantaged Communities	Opportunity Zones	Low-Income Communities	Commercial Corridors	Smart Growth Street	Transit Priority Area
		•	Between Franklin and Stockton Boulevard	•	⊘

Existing Transit

	Route 81	
Weekdays	Every 15 minutes	
-	between 5:19 AM and 11:00 PM	
Saturdays	Every 30 minutes	
•	between 6:18 AM and 8:48 PM	
Sundays &	Every 30 minutes	
Holidays	between 8:18 AM and 6:18 PM	



Boardings

- 2,466 weekday
- 1,087 Saturday
- 593 Sunday

Route 81 was the fourth most productive route in the SacRT system, and the third for 15-minute headways. Florin Towne Centre Transit Center located at the intersection of Florin Road and Stockton Boulevard serves as a bus stop for routes 51, 61, 68, and 81.

The land use along Florin Road varies from low-density residential to commercial and heavy-industrial to agricultural uses. Most parcels adjacent to the corridor are zoned for commercial and mixed-use uses east of 24th Street to the Florin Towne Centre.

Table 4: Florin Corridor Opportunities and Challenges

	Opportunities	Challenges
Existing Transit Service	 Continuous route (81-Florin) travels on Florin Road Existing high-frequency(15-minute) and high-ridership (over 25 BR/VH) service 	Weekday on-time performance is below system average and SacRT's goal
Network Connectivity	 Connection to the Blue Line LRT and to other bus lines, including frequent service on Route 51- Stockton 	
Land Use	Medium to high density planned east of Stockton Boulevard	 Mostly low-density residential or commercial west of Stockton Boulevard Parking lots between buildings and the street
Pedestrian and Bicycle Environment	 Continuous sidewalk west of Stockton Boulevard Safety improvement for pedestrians and bicyclists planned by Sacramento County between Franklin Boulevard and Power Inn Road 	 Non-continuous bicycle facilities Non-continuous sidewalk east of Stockton Boulevard Considered a "high-injury corridor" in Sacramento's Vision Zero Plan
Street Configuration	On-street parking gives the opportunity for transit facilities (e.g., bus lanes, bulb-outs) west of I-5	
Stakeholder Support	Multiple Disadvantaged Communities and a high minority population	Sense of a lack of safety and lack of amenities at stops due to homeless population along the route
Project Development	Corridor crosses one jurisdiction (City of Sacramento)	 City of Sacramento's focus is on implementing improvements on Stockton Boulevard, which is in the same vicinity Lack of political support

Sunrise Boulevard

Overview

Length: 18.7 miles

Boundaries: Douglas Boulevard in the City of Roseville to Grant Line Road in unincorporated Sacramento County through the cities of Citrus Heights and Rancho Cordova, and the community of Fair Oaks



Destinations

- Sunrise Mall Transit Center
- Oakridge Healthcare Center
- B. MED7 Urgent Care Center & Planned Parenthood – Roseville Health Center
- C. Sun Oak Senior Living
- Tempo Park
- Marketplace at Birdcage
- American River Trail Recreation Area



Transit Connections

- Louis Orlando Transit Center
- Bus: 25, 93, 193, 1, 23, 175, 177
- Gold Line

Community Characteristics:

	Corridor Total
Total Number of Jobs	52,327
Total Number of Residents	93,042



	Not to scale
5	Sunrise Boulevard
_	Light Rail
_	SacRT Bus
_	Rancho CordoVan
	Schools
0	Public Services
G	Key Locations

Disadvantaged	Opportunity	Low-Income	Commercial	Smart	Transit
Communities	Zones	Communities	Corridors	Growth	Priority Area
				Street	
			Near Folsom	Complete	
			Boulevard and	Street Project in	
			Fair Oaks	the City of	
			Boulevard	Citrus Heights	

Existing Transit

	Weekdays	Saturdays	Sundays & Holidays
21	Every 30 minutes between 5:52 AM and 10:48 PM	Every 45 minutes between 8:57 AM and 7:48 PM	Hourly Service between 6:58 AM and 9:52 PM
175*	Hourly Service	No Service	No Service
176*	Hourly Service	No Service	No Service

^{*} Operated by Rancho CordoVan Shuttle Service



Boardings (Route 21 only)

- 1,000 weekday
- 495 Saturday
- 302 Sundays

Route 21 is one of the least productive routes in the SacRT system for routes with 30-minute headways. The number of boardings per vehicle hour is lower than other bus routes with the same or higher frequency. However, Route 21 boardings are still significantly higher than other routes with 60-minute headways or lower frequencies⁴.

In September 2019, SacRT implemented systemwide changes based on findings from

the SacRT Forward Network Plan. The changes to Route 21 consist of:

- Operate all trips the full length of the route from Mather/Mills station to Louis Orlando transit center.
- Discontinue weekday trips beginning at Sunrise Mall at 4:41 AM, 5:11 AM, and 5:41 AM and leaving Mather station at 5:22 AM
- Operate at 45-minute frequency on Saturdays from approximately 10:00 AM to 7:30 PM and 60 minutes until approximately 10:00 PM
- Eliminate Saturday/Sunday trip beginning from Sunrise Mall at 6:12 AM

⁴ SacRT, Jarrett Walker + Associates, SacRT Forward Network Plan – Transit Choices Report, April 2018, p. 55

Table 5: Sunrise Corridor Opportunities and Challenges

	Opportunities	Challenges
Existing Transit Service	 Continuous route (21-Sunrise) travels most of the corridor Above average on-time performance 	Existing service is infrequent and has low productivity
Network Connectivity	Connections to the Gold Line LRT at Sunrise Station and Routes 1 and 23 at Sunrise Mall Transit Center	 Only connecting services are at Louis and Orlando/Sunrise Mall Transit Centers and Gold Line LRT- no other east-west routes connect with Sunrise
Land Use Pedestrian and	 Moderate to high residential density from the I-80 to the Gold Line Large office park (trip generator) south of the Gold Line Current plans to redevelop Sunrise Mall (100-acre property) TOD-friendly land uses mainly at Sunrise/Folsom Boulevard Access to the American River Park Proposed plan to redevelop Sunrise Mall into a high-density mixed use development 	Auto-oriented uses south of the Gold Line LRT (industrial, low-density residential development and large parking lot on façade) are not supportive of transit High appeads and 2 lance in each
Bicycle Environment	 Existing Class I bike path parallel to Sunrise Boulevard connecting to the Sunrise LRT Station Improvements done by the City of Citrus Heights on increasing safety on sidewalks and at bus stops 	 High speeds and 3 lanes in each direction along most of the corridor create an unfriendly pedestrian and bicycle environment Limited number of bike lanes cross the corridor Very few buildings have frontage on Sunrise Boulevard (walls and parking lots mainly)
Street Configuration	 4 to 6 lanes in most of the corridor could make transit priority lanes more feasible Complete Street Improvements in the City of Citrus Heights 	 High traffic speeds, especially south of Arcadia Drive (40-45 mph) Possible pinch points on Twin Oaks Lane where there are only 2 lanes
Stakeholder Support	 Support from the Cities of Citrus Heights, Roseville, and Rancho Cordova to improve service on Sunrise 	Corridor crosses multiple jurisdictions, could be difficult to get political support from multiple cities
Project Development	 Support from SACOG to create two enhanced bus corridors in the area, including articulated buses Redevelopment of the Sunrise Mall area, which would include higher- density and mixed-use development 	Stakeholders indicated that dedicated bus-only lanes would not be politically feasible

Watt Avenue

Overview

Length: 23.2 miles

Boundaries: Baseline Road in Placer County to Bond Road in unincorporated Sacramento County through the cities of Roseville and Sacramento



Destinations

- Gibson Ranch Country Park
- Aerospace Museum of California & McClellan Conference Center
- Del Paso Regional Park
- Powerhouse Science Center
- Del Paso Country Club
- American River Bike Trail
- Camden Park
- Elk Grove Regional Park
- Kaiser Permanente Morse Medical Center

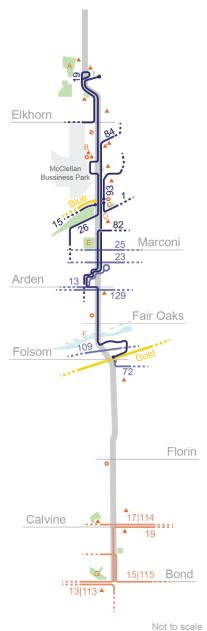


Transit Connections

- Bus:19, 26, 82, 84, 93, Elk Grove etran
- Gold Line and Blue Line

Community Characteristics:

	Corridor Total
Total Number of Jobs	39,838
Total Number of Residents	150,627



Watt Avenue

Light Rail

SacRT Bus

Elk Grove e-tran

A Schools

Public Services

Key Locations

Not to scale

Disadvantaged	Opportunity	Low-Income	Commercial	Smart	Transit
Communities	Zones	Communities	Corridors	Growth	Priority Area
				Street	
			Near McClellan		
			Airfield, El		
			Camino Avenue		
			and Arden Way		

Existing Transit

	Weekdays	Saturdays	Sundays & Holidays
26	Every 30 minutes	Every 30 minutes	Hourly Service
	between 5:16 AM and 8:00 PM	between 7:58 AM and 7:28 PM	between 7:58 AM and 9:19 PM
82	Every 30 minutes	Every 45 minutes	Every 45 minutes
	between 5:08 AM and 11:11 PM	between 8:08 AM and 7:47 PM	between 9:10 AM and 7:17 PM
84	Every 30 minutes	Every 30 minutes	Hourly Service
	between 5:38 AM and 8:26 PM	between 7:05 AM and 6:37 PM	between 7:05 AM and 9:14 PM



Watt Avenue, because of its central location, offers a significant number of routes and possible transfers within the SacRT system. The corridor is served by a variety of bus routes, including routes 19, 26, 82, 84, 93, as well as the Gold and Blue light rail lines. South of the Gold Line, there is a gap in service and this area is only served by the Elk Grove e-tran in the City of Elk Grove.

In September 2019, SacRT implemented systemwide changes based on findings from the SacRT Forward Network Plan, including:

 Route 84 was realigned, and service frequency was improved to 30 minutes from 6:00 A.M to 8:30 PM during the weekday. Saturday service was improved to a 30-minute headway between 7:00 AM and 6:00 PM New Sunday service with a 60-minute frequency was added beginning in both directions at 7:00 AM, with last trips in both directions beginning around 8:00 PM

- Route 82 was rerouted and the weekend frequency was improved to 45 minutes between 9:00 AM to 7:00 PM
- Route 26 was extended north, on Watt Avenue, to Elverta Road, and the service frequency on Saturdays was improved to 30-minute headways.

Table 6: Watt Avenue Corridor Opportunities and Challenges

	Opportunities	Challenges
Existing Transit Service	 Continuous route (84-Watt) travels most of Watt Avenue High transit mode share Route 84 frequency was improved to every 30 minutes in September, 2019 	 Below on-time performance on Route 84 Overlapping bus routes serve different parts of the corridor Most productive route (Route 82) only travels a short distance on Watt Avenue
Network Connectivity	 High level of service in some segments due to multiple routes Connection to the Blue Line LRT at the Watt I-80 Station and to the Gold Line LRT at Watt/Manlove Station 	
Land Use	 New development planned at the North end at Baseline Road Access to the American River Park (Transit to Parks) 	Industrial and low-density development south of Florin Road
Pedestrian and Bicycle Environment	Class II bike lanes in both directions of Watt Avenue; however, they are interrupted in some areas	Inconsistent sidewalksInconsistent bike infrastructure
Street Configuration	 Existing bus only lanes south of American River 4 to 6 lanes in most of the corridor could make transit priority lanes more feasible 	Possible pinch points where the road narrows from 4 to 2 lanes
Equity	Multiple Disadvantaged Communities	
Stakeholder Support	 Planning underway by other agencies for BRT on Watt Avenue Route 84 is the second busiest route 	 Corridor crosses multiple jurisdictions, could be difficult to get political support from multiple cities Poor OTP and peak-hour traffic conditions need to be addressed, as well as faster boarding and alighting for the large number of passengers in wheelchairs
Project Development	 Support from SACOG to create a HI Bus corridor, including articulated buses; BRT/HI Bus exclusive lanes; and capital funding for a BRT system The County recently replaced all signal Opticom GPS controllers for traffic signal priority 	Equipment for buses will need to be purchased in order to benefit from County's GPS controllers



STAKEHOLDER ENGAGEMENT



STAKEHOLDER ENGAGEMENT

Between December 2019 and December 2020, SacRT completed four major outreach efforts: a series of stakeholder interviews, an on-board survey, an online survey focused on HCBS strategies, and a virtual public workshop. Community members were also invited to submit comments via email at any

point throughout the study period. Outreach efforts generally sought to engage the public in the planning process, share project information, and gather feedback on HCBS priorities and opportunities. A brief summary of each of the outreach efforts is included below.

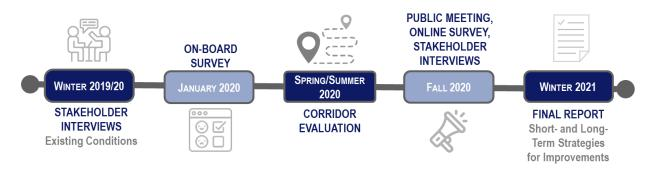


Figure 4: Stakeholder Engagement Timeline

Stakeholder Interviews

Stakeholder interviews were conducted in two rounds and targeted a variety of stakeholders located along the five study corridors (Arden Way, Florin Road, Stockton Boulevard, Sunrise Boulevard, and Watt Avenue). The questions sought to gather more detailed information on preferences, opportunities, concerns, and other considerations for HCBS. The first round of interviews was held from mid-December 2019 through March 2020 and focused on engaging neighborhood associations, business associations, and

community-based organizations. A total of eleven interviews were conducted, including two neighborhood associations, three business associations, and six community-based organizations. The second round of interviews were held during December 2020 and primarily focused on engaging additional neighborhood associations and transportation staff from school districts whose jurisdictions included a portion of at least one of the five corridors. A total of six additional interviews

were conducted, including three neighborhood associations and three school districts.

Key Takeaways

- Overall, major themes included transit reliability, system connectivity, safety, improved bus stop amenities, and accessibility for people with disabilities and older adults.
- Corridor-Specific Opportunities:
 - On Arden Way, major priorities included improved pedestrian and cyclist access to stops, connected sidewalk networks, and expanded transit services.
 - On Florin Road, major priorities included alleviating traffic congestion, bus stop maintenance and amenities, improved pedestrian and cyclist access to stops, and expanded infrastructure for microtransit.
 - On Stockton Boulevard, major priorities included access to fresh food and employment centers, decreased trip times, expanded evening service, and enhanced bicycle facilities.
 - On Sunrise Boulevard, major priorities included higher frequency bus service to alleviate congestion, improved access to fresh food, and closing first and last mile gaps.
 - On Watt Avenue, major priorities included improved multimodal connections (particularly bus and light rail), bus stop maintenance, and smoother bus loading and layovers.

On-Board Survey

The on-board transit survey was conducted between January 28, 2020 and February 1, 2020 aboard SacRT routes that serve the segments analyzed in this study. A total of 570 riders responded to the survey and

answers were collected from nine different bus routes.

Table 7: On-Board Surveys by Bus Route

Bus Route	Number of Answers
13	44
21	58
23	45
25	54
26	53
51	137
81	107
84	40
129	32
Total	570

The purpose of the survey was to:

- Identify travel patterns,
- · Learn about riders' priorities,
- Understand customer satisfaction with current service, and
- Challenges and barriers.

Key Takeaways

- Arden Way & El Camino Avenue: Riders have low satisfaction with bus on-time performance, bus frequency, and hours of operation. Riders are satisfied with travel times to get to their destination.
- Florin Road: Riders are generally satisfied with the service on Florin Road.
- Sunrise Boulevard: Riders have low satisfaction with the service on Sunrise Boulevard, especially with on-time performance, bus frequency, and hours of operation.
- Watt Avenue: Riders are somewhat satisfied with the service on Watt Avenue but are very satisfied with the hours of operation.

Online Survey

An online survey was developed in the fall of 2020 with the goal of identifying opportunities to improve bus service along congested corridors. The survey included a series of fourteen questions focused on understanding priorities for improved bus service, existing challenges with bus routes along congested corridors, and preferences for different types of high capacity strategies. The survey was distributed through the project website, enewsletters, and email communications to community partners along the five study corridors. In total, 120 responses were collected during the survey period, which began October 7, 2020 and ended November 20, 2020.

Key Takeaways

- Top priorities included higher frequency bus service, reliable schedules, and improving travel times while on the bus.
- Preferred types of improvements included dedicated bus lanes, traffic signal priority and short bus lanes, and route alignment/straightening.
- Additional comments included a desire for direct access to popular destinations (i.e. medical facilities, shopping, entertainment), accessibility for people with disabilities and older adults, improved service in low-income and Environmental Justice communities, and improved system connectivity.

Virtual Public Workshop

A public workshop for SacRT's High Capacity Bus Service Study was held via Zoom on Wednesday, October 21, 2020. The workshop was intended to increase knowledge and understanding of HCBS strategies; understand current barriers for using bus service and the types of improvements that would make it more attractive; and understand priority corridors and priority segments along those corridors. In total, there were 46 participants who represented a wide range of interests, including SacRT riders, local government agencies, and community organizations.

Key Takeaways

- Out of the five corridors, Watt Avenue and Stockton Boulevard received the most interest for HCBS improvements.
- Top considerations for improving bus service included frequency, reliability, and pedestrian access.
- Top priorities for improving the overall transit experience included bus shelters; separate, clearly designated HCBS stops; and accessibility, particularly for riders who have mobility disabilities or are blind or low-vision.

Email Submissions

Two community members submitted comments via email during the study period. The two comments were generally concerned with improving the study's process and methods, including consulting past studies by SacRT and conducting origin-destination survey research to improve route planning.



CORRIDOR EVALUATION

This section evaluates the corridors and identifies the corridors that have the highest potential for a successful HCBS based on information collected in the existing conditions task. HCBS is a form of corridor-based Bus Rapid Transit (BRT), which the Federal Transit Administration (FTA) defines as:

"Investments in a defined corridor as demonstrated by features that emulate rail including stations, traffic signals priority and short headway bidirectional services for a substantial part of weekdays."

Key information from the existing conditions report is summarized and organized by matching service types that are the most appropriate for the corridors based on several criteria:

- Existing bus service,
- Ridership,
- Roadway characteristics,
- Customer perceptions,
- · Travel markets, and
- Equity considerations.

This section also includes an analysis of the future projected land use and density along each corridor to determine which corridor's land use will best support HCBS.

This study and suggested improvements act as a prelude to a fully coordinated capital investment by SacRT and other jurisdictions in these corridors. This partnership can be a powerful tool for achieving local and regional land use, transportation plans, and multimodal transit corridors. High-frequency, high-quality transit service reduces dependence on automobiles, improves safety, increases access to opportunities, and attracts development that is aligned with active transportation modes. Investments that make transit trips faster and more reliable in these corridors will make transit a more attractive choice compared to cars. This includes not just rush hour commuter trips, but trips throughout the day and to a variety of destinations. In short, it is a way to make transit a more relevant lifestyle choice for many residents, not just commuters.

Transit use in high travel demand corridors can be increased substantially by offering service features such as:

- Consistent and reliable travel times,
- Faster travel times,
- Direct and simple routes,
- Frequent service all day, every day.

Enhancing connectivity between HCBS and other routes, as well as improving pedestrian and bicycle access to stops or stations, increases the reach of a high capacity transit

line's benefits to a wider area. An integrated network boosts the overall usefulness of transit services to the public by increasing the accessibility of origins and destinations.

This evaluation considered five corridors for near-term, multi-modal investments.

A range of transit improvements are considered in each corridor. These improvements can be divided into the following three categories:

- Streamline existing standard and express bus routes – Improve frequency, realign routes for continuous service on the arterial street, provide spot improvements for stops and transit prioritization
- Enhanced transit corridors Improve frequency, remove route diversions, relocate stops for speed/reliability and passenger access. <u>Implement</u> spot and near-term transit priority treatments such as queue jumps, traffic signal priority, right-turn-except bus, and business access transit lanes.
- High Capacity Bus Service Features such as raised boarding platforms at stations, transit-preferred treatments including traffic signal priority, off-board fare collection, and advanced bus technology.

Figure 5 shows the range of modes and right-of-way improvements. Streamlining existing bus services to provide more frequent and direct service, with limited improvements in the public right-of way, is relatively inexpensive and could be implemented more quickly than the other two categories. More intensive investments to achieve a HCBS are relatively more expensive and are likely to take longer to plan and implement. The

intermediate category is the Enhanced Transit Corridor concept.

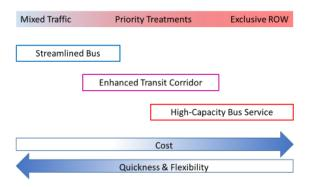


Figure 5: Improvement Levels and Modes

Evaluation Questions

This evaluation addresses eight overarching questions regarding the readiness of each corridor and segment for transit investments including:



1. How can improvements enhance the <u>existing service</u>?

How well is the corridor



2. integrated with multimodal networks?



What do <u>rider surveys and</u> **3.** <u>stakeholder outreach</u> indicate about HCBS?



What do current projects and **4.** political support indicate about HCBS?



Which corridor has the <u>physical</u>
 characteristics that could facilitate HCBS implementation?



6. Which corridor best addresses equity?



Which corridor has the largest
7. potential travel market and geographic value?



8. Which segment has <u>land use</u> that best supports HCBS?

Evaluation Summary

The following provides a summary of each segment's readiness according to the eight questions listed above.

How well does the existing service provide a foundation for HCBS?

Florin Road has the highest service level (15-minute headways for weekday service) and ridership among the five segments. Arden Way and El Camino have good ridership, but do not have 15-minute headways for weekday service. Watt Avenue and Sunrise Boulevard have relatively lower ridership and lower frequency.

How well is the segment integrated with multimodal networks?

Watt Avenue has the greatest number of connecting transit lines, including connection to two frequent LRT lines (Blue Line and Gold Line). Florin Road, Sunrise Boulevard, and Arden Way connect to one LRT line. Only the El Camino Avenue Corridor does not connect to LRT. Integration with active transportation modes varies. The Watt Avenue segment has the highest density of intersecting bike lanes. Florin Road has the best sidewalk coverage. Arden Way has the highest concentration of protected pedestrian crossings, but also the highest pedestrian collisions per mile.

What do rider surveys and stakeholder outreach indicate about HCBS?

Riders on Watt Avenue and Florin Road appear to be the most satisfied with current transit service based on on-board surveys on bus lines serving the segments. Stakeholder comments for each segment included: traffic safety concerns on Arden Way and El Camino Avenue; concerns about a lack of pedestrian and bicycle connections to transit stops on Florin Road; interest in increased bus service on Sunrise Boulevard; and concerns about personal safety, as well as need to serve affordable housing along Watt Avenue.

The online survey highlighted riders' demand for a higher frequency of buses, particularly during weekday rush hours; reliable schedules; and faster travel times along Sunrise Boulevard and Arden Way. They also indicated current challenges and barriers including wait times at stops, traffic, and congestion at stop lights and priorities for HCBS improvements to address these barriers, including dedicated bus lanes, improving pedestrian access, and signal priority at stop lights. Stakeholder interest along these corridors indicate buy-in for HCBS.

Stakeholder interviews indicated that there is development along the **Sunrise Boulevard** corridor that would be conducive to HCBS, including the Citrus Heights Sunrise Mall plan, which would increase the intensity of uses and encourage dense, mixed-use development

within the 100-acre area. Dense, transitoriented development is crucial to increase
the ridership that encourages HCBS.
stakeholder interviews indicated that
increased frequency from Rancho Cordova to
major employment centers during peak hours
was a priority and that signal prioritization and
real-time monitoring would improve service.
The corridor also has two projects that focus
on enhanced bus corridors, which would
support HCBS in the long term.

What do current projects and political support indicate about HCBS?

Watt Avenue has the greatest number of projects that would support HCBS according to the 2020 Sacramento Area Council of Governments (SACOG) Metropolitan Transportation Plan/Sustainable Communities Strategy. These include a BRT route that would serve CSUS Placer and Placer Vineyards to Watt/I-80 LRT station; exclusive BRT/HI Bus lanes along Watt Avenue; and a 12.5-mile HI bus corridor on Watt Avenue. This focus shows that there is political will to create HCBS for the community.

Which segment has street characteristics that could facilitate HCBS?

All five corridors have sufficient right of way – with four to six travel lanes and center turn lanes for a large portion of the corridor.

Sunrise Boulevard is the corridor that crosses the highest number of jurisdictions (5 for the corridor), which can make implementation of improvements more difficult as of El Camino Avenue and Arden Way are within the limit of the City of Sacramento. However, Sunrise Boulevard has characteristics that would

support HCBS, including improved traffic, pedestrian, and bicycle mobility; road rehabilitation; and aesthetic continuity thanks to the Citrus Heights Sunrise Boulevard Complete Streets project.



Which segment best addresses equity?

Arden Way and El Camino Avenue have the largest number of zero-car households and the largest concentration of residents earning less than 200% of the federal poverty level.

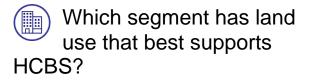
Florin Road has the largest concentration of minority residents, followed by Arden Way.

These numbers were compared to the system average.

Which segment has the largest travel market and geographic value?

On a per mile basis, **Arden Way** has the highest weekday person-trip density and by far the highest number of jobs within a quarter mile of the corridor. **El Camino Avenue** and **Florin Road** have the largest population within a quarter mile of the corridors closely followed by **Arden Way**. Overall, **Arden Way** ranks the highest in term of travel market.

In term of geographic value, **Watt Avenue** and **Sunrise Boulevard** are the corridors that serve a more diversified geographic location within the SacRT Service Area and creating a more regional network.



Arden Way and **Watt Avenue** have land use characteristics that best support HCBS now

and in the future. Current plans for redevelopment on **Sunrise Boulevard** may support high-capacity transit in this corridor.

Recommendations

Watt Avenue and Arden Way warrant improvements to existing service and spot improvements to increase transit speed and reliability in the short term. These two corridors could be candidates for HCBS in the future, as each corridor develops, particularly on Watt Avenue, where an increased number

of projects and political support is accelerating development. Florin Road has bus service that would support HCBS but struggles to get political buy-in to move improvements forward. Sunrise Boulevard is a candidate for mid- and longer-term investments in service and capital improvements, which would lay the foundation for HCBS. El Camino Avenue might be well-positioned for spot improvements to improve speed and reliability but not HCBS and should not be carried forward in the next phase of this analysis. Table 8 shows how each corridor fared for each of the eight questions.

Table 8: Corridor Evaluation Matrix

Evaluation Criteria	Arden Way	Florin Road	Sunrise Boulevard	Watt Avenue	El Camino Avenue		
Existing service	0	0	0	•	•		
Integration with multimodal networks	0	•	0		0		
Rider surveys and stakeholder outreach	0	•	0		0		
Current projects and political support	•	•	0		0		
Physical characteristics	•	•	0	0	0		
Equity	•		0	0	•		
Potential travel market and geographic value	0	0	0	•	0		
Land use	0	•	•		0		
Ranking: Low	Ranking: O Low Medium High						



PHASING AND IMPROVEMENTS



PHASING AND IMPROVEMENTS

Based on the evaluation presented in the previous section, the following four corridors were further analyzed to identify short-term improvements and to define a long-term vision:

- Arden Way
- Florin Road
- Sunrise Boulevard
- Watt Avenue

This section is separated into two subsections:

- Initial Focus or Pre-HCBS
 improvements reviews potential
 incremental improvements for each
 corridor to build faster, more direct, and
 more reliable service; to increase
 ridership; and to build right-of-way and
 multimodal improvements to get the
 corridor ready for HCBS.
- HCBS Vision includes a long-term vision for each corridor including potential transfer points, terminal points and phasing for future HCBS.

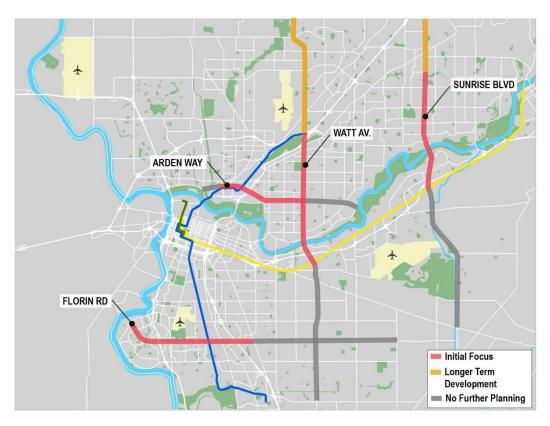


Figure 6: Recommendation and Phasing Map

Building for a Long-Term HCBS Vision

The pre-HCBS improvements to the existing service can make the service more direct, faster, and more reliable. It also includes ways to make the streets more welcoming for pedestrians and cyclists, transform the corridors into multimodal streets, and encourage more transit-oriented development. These improvements represent lower-cost, incremental steps toward the longer-term HCBS vision. These improvements can be considered along with other planning and design efforts for streets and properties along the corridor. They can be implemented in conjunction with land development and redevelopment along the corridors and as part of right-of-way improvements planned by other jurisdictions. Some of the improvements could be planned and completed within the next several years. It is also possible to develop low-cost, temporary "tactical transit" pilot projects to test and measure the impact of changes before committing funding for final design and construction. Partnerships between SacRT and jurisdictions that manage the public right-of-way can tie investments in transit service and facilities with mutually-supportive multimodal improvements in the street's right-of-way. The objective is to provide the tools needed to strengthen the corridors in the short term in order to prepare them for HCBS in the future.

The three levels of improvements identified during the study are shown in the table below. Each level of improvement builds upon the previous level and culminates in the longer-term creation of HCBS routes. Elements can be assembled in different combinations over time, with each element incrementally adding to service quality and increasing bus speeds and reliability.

Timeframe	Potential Improvements
Pre-HCBS	 Streamline existing bus routes Improve frequency Realign routes for continuous service on the arterial Make spot transit priority improvements (e.g., queue jumps, right-turn-except bus, traffic signal priority) Relocate stops for better speed/reliability and passenger access Enhanced transit corridors Improve pedestrian and bicycle access Provide transit priority treatments the length of the corridor (e.g., continuous bus lanes, business access transit lanes) Improve pedestrian access throughout the corridor, particularly to high-ridership stops Branding
нсвѕ	High-Capacity Bus Service (HCBS) Space stations farther apart at main intersections, key destinations Provide larger shelters, boarding platforms, other amenities at stations Use all-door bus boarding Use advanced bus technology, larger buses

Pre-HCBS Improvements

Pre-HCBS improvements represent lower-cost, incremental steps towards a long-term vision of HCBS along the four corridors. Each corridor was analyzed using the Swiftly software⁵ to evaluate bus operations. Data was analyzed for weekdays between October 1, 2019 – February 29, 2020. Swiftly provided statistical charts and maps of bus speeds by route segment, dwell times at stops, and on time performance by stop. This information was used to identify locations for potential incremental improvements along each route as initial steps toward full HCBS.

Methodology

Each corridor was reviewed to find the locations where implementing a HCBS tool (see sidebar) could provide the most benefit in the short/mid-term and prepare the corridor to move towards a full HCBS. Each corridor analysis is presented in the following order:

- 1. **Speed Map:** Review of slow segments along the corridor and a map summarizing the slow segments and long dwell times at bus stops.
- Improvements Map and Narrative:
 Divides each corridor into segments and identifies the toolkit techniques most appropriate for each segment.
- **3. Time Savings:** Presents the potential time savings from the improvements.

Some of the proposed improvement concepts could be tested using tactical transit before a

final decision is made to make a permanent change. This approach uses inexpensive, temporary materials and short-term tactics to implement projects in the short-term.

Developing Tools to Implement HCBS in the SacRT Service Area

As part of the study, a **High Capacity Bus Service Toolkit** was developed to identify key categories of improvements to prepare each corridor for HCBS. The toolkit addresses individual corridor needs The improvement categories are listed below:



Transit priority lanes provides quicker and more reliable service



Traffic control facilitates bus movements



Stop and station improvements provides better passenger amenities and a quicker service



Street design changes to enhance transit operations and the active transportation environment



Operational changes to streamline service

For each corridor, a combination of these improvements is identified to provide quicker, more reliable bus service and to improve the customer experience.

⁵Swiftly is a data analytics software package that summarizes GTFS data so it can be used to evaluate the speed, reliability, and on-time performance of bus routes.

Arden Way

The Arden Way corridor includes Route 13-Natomas/Arden between Del Paso Boulevard and Watt Avenue.

Speed Map

Figure 7 shows the weekday average speed map for Route 13. Many parts of the route have average speeds less than 15 miles per hour on weekdays. The slowest eastbound route segments are:

- Near the end of the route on Watt Avenue
- The left-hand turn from Arden Way onto Morse Avenue
- In front of the Arden Fair Mall

Westbound slow speeds include:

- In front of the Arden Fair Mall
- Along Arden Way between the Royal Oaks and Arden/Del Paso stations
- The loop going into the Arden/Del Paso Light Rail Station

The stops at the Arden Fair Mall and the Arden/Del Paso Station also see long dwell times, which could be due to the relatively large volume of passengers boarding and alighting at those locations. Both locations are timepoints; so, it is also possible that buses are holding at those locations because of early arrivals.

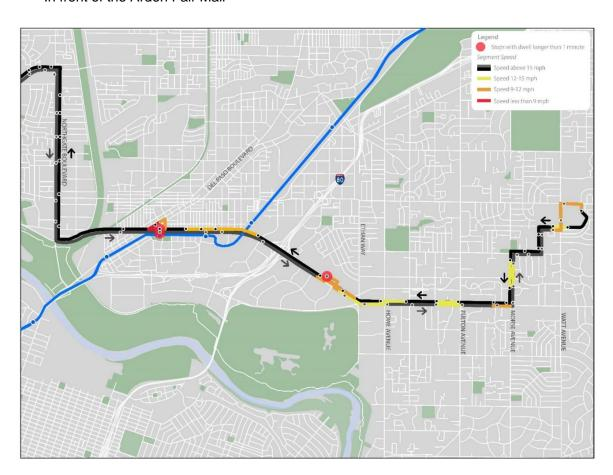


Figure 7: Arden Way Speed Map

Improvements

Suggested improvements for Arden Way are presented in Figure 8 below. The potential HCBS corridor is highlighted in yellow and the

existing Route 13 is the gray line. The route is divided into four segments and proposed applications of toolkit techniques are depicted with icons from the sidebar above for each of the four segments.

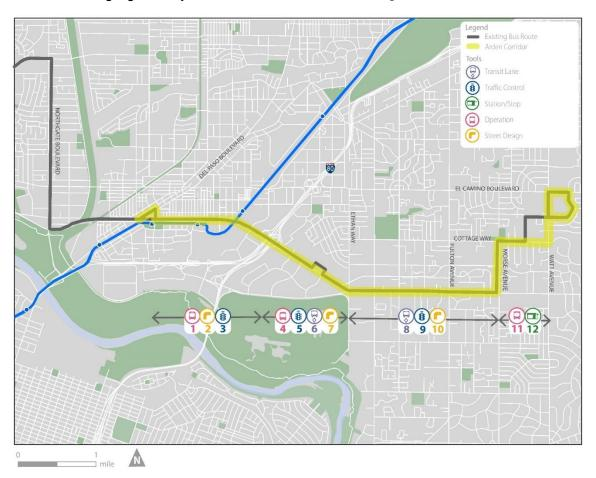


Figure 8: Arden Way Potential Improvements Map

Segment 1: Del Paso Boulevard to I-80

These improvements aim to increase safety and efficiency at the Del Paso LRT station. Route 13 currently deviates off of Arden Way and loops past the station in the eastbound direction due to a lack of a safe pedestrian crossing between the north side of Arden Way and the light rail station on the south side. The improvements will also offer a faster and more

reliable service through signalized intersections in this segment.

- 1. Streamline route: Keep through buses on Arden Way between Oxford and Del Paso.
- Improve pedestrian infrastructure:
 Provide a crosswalk between the new bus stop and Arden/Del Paso Station between Del Paso Boulevard and Oxford Street.

3. Transit signal priority: Add eastbound queue bypass lane/leading green signal at Evergreen and I-80 WB on-ramp; and build a westbound Right-Turn-Only Except Bus at Harvard Street and queue bypass lane/leading green signal at I-80 WB offramp.

Segment 2: I-80 to Ethan Way:

These improvements aim to reduce travel times for through passengers and to increase pedestrian access. Proposed route streamlining and infrastructure improvements will prepare the service for HCBS, reduce delays at unsignalized intersections, and increase speeds near the Arden Fair Mall.

- **4. Streamline route:** Remove loop though Arden Fair mall parking lot and keep eastbound buses on Arden Way.
- 5. Transit signal priority: Add signal and pedestrian crossing on I-80 EB off ramp. Add bus-only lane from I-80 to off ramp and add crosswalk and traffic signal on off-ramp. Convert right-hand eastbound through lane at Ethan Way to Right-Turn-Only-Except-Bus/leading green signal for buses.
- 6. Business access transit lanes: Add Business Access Transit (BAT) lane eastbound between Point Way West and Chase Bank driveway and westbound between Ethan Way and at the eastern mall driveway through Heritage Lane.
- 7. Pedestrian infrastructure: Improve crosswalks around Arden Fair Mall including new crosswalk on east side of Arden Way at Challenge Way and Heritage Lane intersections.

Segment 3 Ethan Way to Morse Avenue:

These improvements will decrease travel time, by prioritizing buses in congested areas, and

thus, increase bus speeds through the seven signalized intersections along this 1.8-mile stretch. Crosswalk improvements would increase pedestrian safety and access.

- 8. BAT lanes: Add BAT lanes between shopping center driveway and Bell Street, and between Fulton Avenue and Hilldale Road.
- Transit signal priority: Provide signal priority, queue bypass lanes, and rightturn-only-except-bus lane at signalized intersections.
- 10. Pedestrian infrastructure: Complete all four legs of the signalized intersections at shopping center driveways, west side of Bell Street/Arden Way, and east side of Professional Drive/Arden Way.

Segment 4: Morse Avenue to Watt Avenue:

These improvements will decrease travel time while still serving the Kaiser Medical Center by eliminating a diversion. There is also an opportunity to enhance mobility within the area by linking transit, active transportation, and micromobility options.

- **11. Streamline route:** Remove eastbound turn by using Cottage Way between Butano Drive and Watt Avenue.
- 12. Enhance network connectivity:

 Potential mobility hub in collaboration with the Kaiser Medical Center. This improvement also provides a tactical transit opportunity.

Time Savings

Current scheduled eastbound run times are 21 minutes (noon and 5PM) between the Arden/Del Paso Station and Kaiser Permanente Sacramento Medical Center. The

SacRT High Capacity Bus Service Study - Final Report

improvements listed below could save up to 3-4 minutes running time eastbound.

Streamlining the route at Arden Fair mall to stay on Arden Way instead of looping into the mall parking lot would save 2 of the 3-4 minutes (and 0.1 mile of route distance).

Other transit priority treatments could save up to 1-2 minutes (5-10% of the running time), for the total potential savings of 3-4 minutes eastbound.

Current westbound scheduled running times are 21 minutes (noon)-23 minutes (5 PM). Keeping westbound Route 13 buses on Arden Way at the Arden/Del Paso Station could save 3 minutes and 0.6 miles. Coupled with the other transit priority treatments, total westbound savings could be up to 4-5 minutes. Table 9 is a summary of potential travel time savings.

Table 9: Time Saving Estimation (in minutes) for Arden Way

Direction	Route Streamlining	Transit Priority Treatments	Total	Current Run Times*	Percent
Eastbound	2	1-2	3-4	21	14-19%
Westbound	3	1-2	4-5	21	19-24%
Round Trip	5	2-4	7-9	42	17-21%

^{*}Weekday noon

Florin Road

The Florin Road corridor analysis includes a review of Route 81, which travels between Riverside Boulevard and Stockton Boulevard.

Speed Map

Figure 9 below shows the weekday speed map for Route 81 on Florin Road.

There are a few parts of the route with speeds less than 15 miles per hour. The slowest eastbound route segments are around Franklin Boulevard, Stockton Boulevard, and near the Florin LRT Station at Indian

Lane/29th Street. Slow speeds could be due to signal delays, particularly for left turns into the Florin LRT Station and off Stockton Boulevard onto 65th Street (used by trips that end at Florin Town Centre). Westbound speeds exceed 15 miles per hour everywhere except for the part of the route off Florin Road at the Florin LRT Station.

Long dwell times exist at the Florin LRT Station and at the stop at 65th and Florin. Both locations are timepoints, buses could be holding at those locations due to early arrivals.



Figure 9: Florin Road Speed Map

Improvements

Figure 10 below presents key improvements for the Florin Road corridor. The potential HCBS corridor is highlighted in yellow and the

existing Route 81 is the gray line. The route is divided into three segments and proposed application of techniques from the toolkit are shown for each of the three segments.

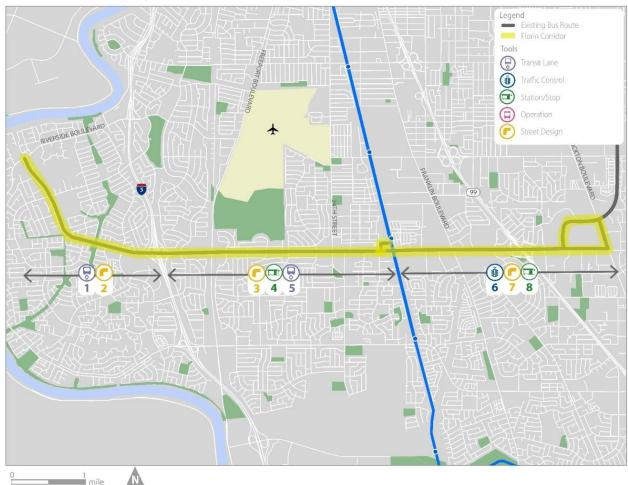


Figure 10: Florin Road Potential Improvements Map

Segment 1: Riverside Boulevard to I-5

These improvements would help reduce travel times by introducing right-turn-only-except-bus treatments at some signalized intersections and reducing queueing at lights before stops. They will also create a safe multimodal corridor by maximizing the utilization of the right-of-way for all users by filling gaps in crosswalks, sidewalks, and bicycle lanes.

- **1. Bus only turn lane:** Transit turn lane (ex.: Gloria Drive and Havenside Drive).
- 2. Pedestrian infrastructure and multimodal improvements: Safety and multimodal improvements including new crosswalk and protected bike lanes.

Segment 2: I-5 to Florin LRT Station

These improvements would help reach the City of Sacramento's Vision Zero goals by increasing safe access to the bus network and improving existing pedestrian and cycling infrastructure. They will also improve speeds along the corridor, particularly for eastbound buses along Indian Road, and into the LRT station.

- 3. Multimodal improvements: Close gaps in sidewalks, add new crosswalks, and ADA improvements (e.g., at Freeport Boulevard). Evaluate the possibility of using the parallel service lane between Ahmerst and Tamoshanter Way as a dedicated bike route.
- 4. Pedestrian infrastructure: In-lane bus stop to provide more space for riders at bus stops at Ahmerst Street, 17th Street, Cromwell Way, 21st Street and Tamoshanter (westbound only).
- 5. Bus only turn lane: Evaluate Transit Only Turn Lane at Indian Road to reduce delay for service at Florin Station or keep bus on Florin Road at the LRT Station with a new crosswalk at the intersection with the LRT tracks.

Segment 3: Florin LRT Station to Stockton Boulevard:

These improvements will decrease travel time. by prioritizing buses in congested areas, and increase bus speeds through the nine signalized intersections along this 1.6-mile stretch. They will also improve delays on the eastbound route for buses that short-turn at the Florin Town Centre and buses making a left-hand turn off of Florin and onto Stockton Boulevard. These improvements will also increase pedestrian safety and access by adding pedestrian crossings on both sides of the streets crossing Florin Road, and by widening sidewalks, particularly near bus stops. Finally, as longer-term plans are realized and Route 81 extends to 65th Street or stops at Florin Town Centre, this node

would be a prime location for a mobility hub – increasing connections in the area.

- **6.** Transit signal priority: Signal Priority Treatments to reduce bus delays (ex.: Franklin Boulevard, Stockton Boulevard.
- 7. Pedestrian infrastructure: Safety improvements at bus stops that could include restriping, pavement, and sidewalk improvements (ex.: 65th Street) to better define the areas. Crosswalk improvements at major intersections (e.g., 65th Street, Franklin Boulevard).
- 8. Enhance network connectivity:
 Potential mobility hub at Florin Towne
 Center in collaboration with local
 businesses.

SacRT High Capacity Bus Service Study - Final Report

Time Savings

Current scheduled running times eastbound are 23 minutes (noon) and 27 minutes (5 PM) between Soult Park Lane and the Florin Towne Centre Main Terminal. The improvements listed below could save a total of 4-5 minutes running time eastbound. Streamlining the route to stay on Florin Road at the Florin Station instead of looping into the station would save 3 of the 4-5 minutes (and 0.5 mile of route distance). Other transit

priority treatments could save an additional 1-2 minutes (5-10% of the running time), for a total savings of 4-5 minutes eastbound.

Current westbound scheduled running times are 19 minutes (noon)-23 minutes (2-5 PM). Keeping westbound Route 81 buses on Florin Road at the Florin Station would save 2 minutes and 0.5 miles. Coupled with the other transit priority treatments, total westbound savings could be 3-4 minutes. Table 10 is a summary of potential travel time savings.

Table 10: Time Saving Estimation (in minutes) for Florin Road

Direction	Route Streamlining	Transit Priority Treatments	Total	Current Run Times*	Percent
Eastbound	2	1-2	3-4	21	14-19%
Westbound	3	1-2	4-5	21	19-24%
Round Trip	5	2-4	7-9	42	17-21%

Sunrise Boulevard

The Sunrise Boulevard corridor analysis includes Route 21- Sunrise (currently Louis Lane and Orlando Transit Center to the Mather Field/Mills LRT Station) between the Roseville Transit Center and the Sunrise LRT station.

Speed Map

Figure 11 shows the speed map for the north end of the corridor between the Louis Lane and Orlando Transit Center and the Sunrise Mall. There are a few parts of the route with speeds less than 15 miles per hour. Slowdowns occur due to the route diversion off of Sunrise onto Arcadia Drive/Greenback Lane, particularly in the southbound direction. Long dwell times occur along this diversion at the Arcadia and Greenback Stop at the

Sunrise Mall. The long dwell at Arcadia and Greenback could be due to operators dwelling at this timepoint to meet the scheduled run time, although it is not a timepoint.

Figure 12 shows the speed map for the south end of the corridor between the Sunrise Mall and the Mather Field/Mills Light Rail Station. There are few segments with speeds less than 15 miles per hour. Northbound slowdowns occur near Trinity River Drive due to the left-hand turn onto Sunrise Boulevard and at the beginning of the route leaving the Mather Field/Mills Light Rail Station along Mills Station Road, Mather Field Road, and Folsom Boulevard in Rancho Cordova. Long dwell times occur southbound at the Fair Oaks and Sunrise Station.

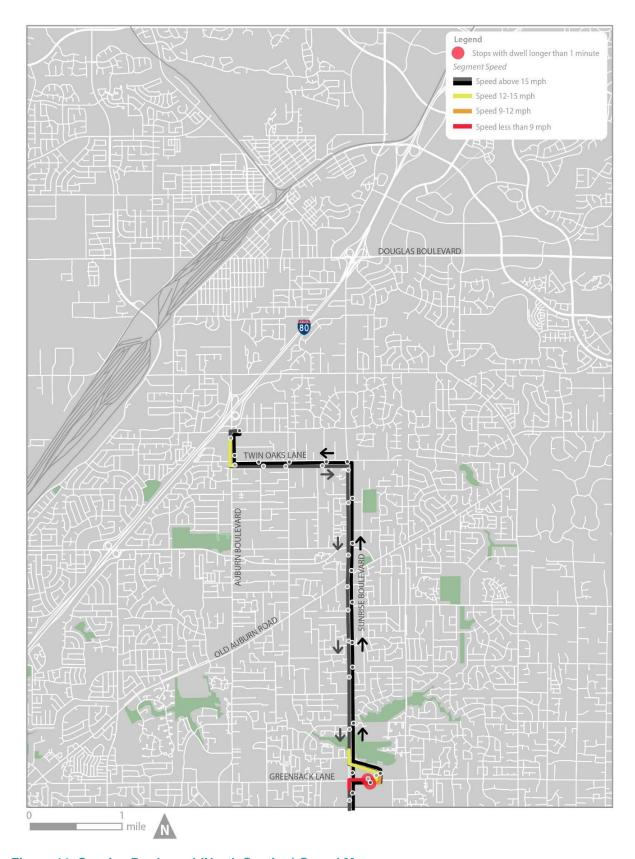


Figure 11: Sunrise Boulevard (North Section) Speed Map

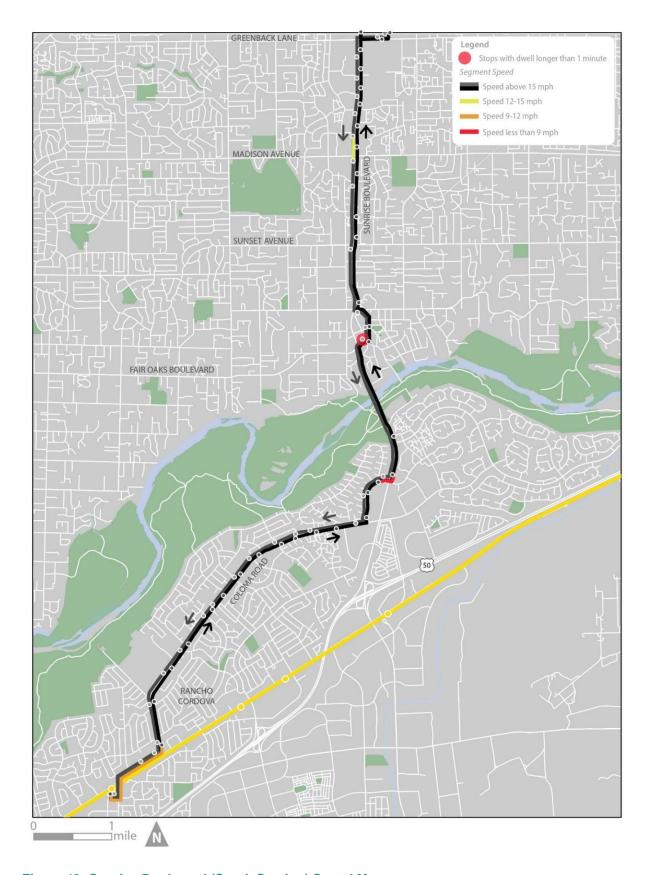


Figure 12: Sunrise Boulevard (South Section) Speed Map

SacRT High Capacity Bus Service Study – Final Report

Improvements

Figure 13 and Figure 14 present key improvements that are proposed for the Sunrise Boulevard corridor. The potential

HCBS corridor is highlighted in yellow and the existing Route 21 is the gray line. The route is divided into five segments and proposed application of techniques from the toolkit are shown for each of the five segments.

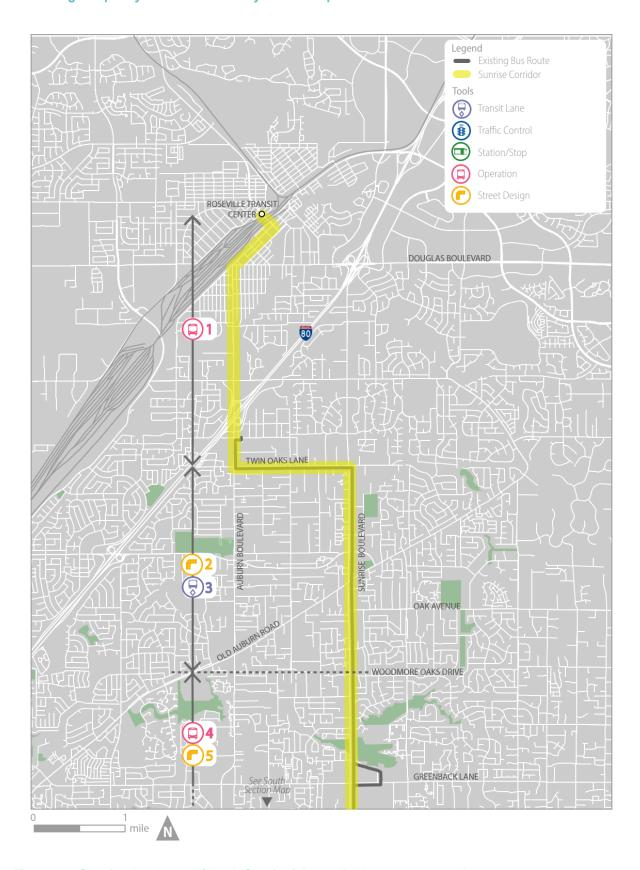


Figure 13: Sunrise Boulevard (North Section) Potential Improvements Map

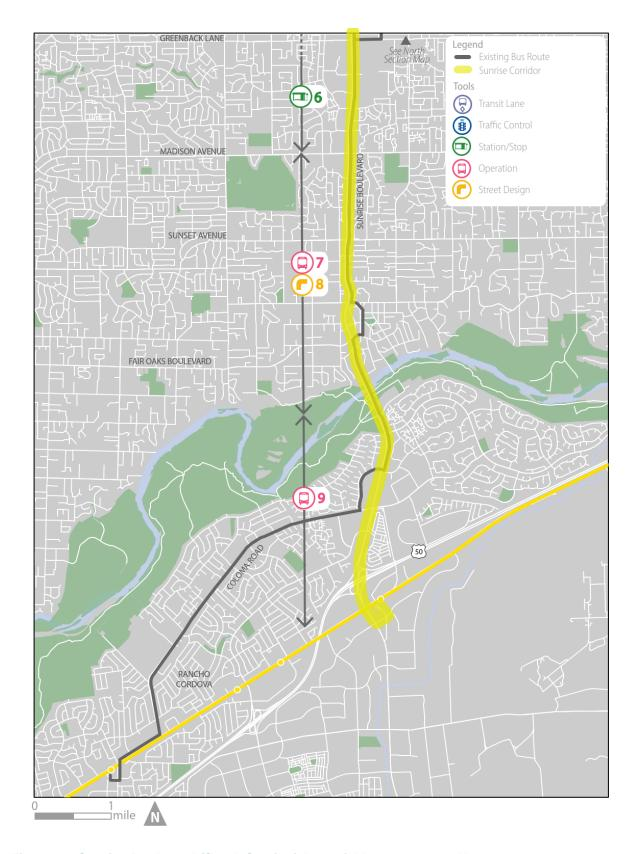


Figure 14: Sunrise Boulevard (South Section) Potential Improvements Map

Segment 1: Roseville Transit Center to Twin Oaks Avenue

These improvements would improve regional connectivity, as the Roseville Transit Center provides connections to Placer County Transit, Amtrak, and intercity bus services.

Route 21 currently runs on Twin Oaks Avenue between Sunrise and Auburn Boulevard to connect to the Louis and Orlando Transit Center. The available right-of-way of Twin Oaks Avenue is narrow with low-density developments. In the short term, service could remain on Twin Oaks Avenue. In the long term, as Route 21 move to HCBS, the limited right-of-way and existing land use could create a barrier to extend the service and might need to be re-routed. Multiple options are available, including moving service to Cirby Road to provide service to the new Kaiser Roseville Medical Center at the corner of Cirby Road and Riverside Boulevard in Roseville.

 Extend route: Extend service north to the Roseville Transit Center and/or the Roseville Kaiser Medical Center.

Segment 2: Twin Oaks Avenue to Woodmore Oaks Drive

These improvements would capitalize on the work from the Sunrise Boulevard Complete Streets project in Citrus Heights by providing more continuous pedestrian access. The improvements will also reduce traffic delays by using the turn-only lane to reach stops on the far side of the intersection.

- 2. Pedestrian infrastructure improvements: Close gaps in the sidewalk between the new ADA-compliant sidewalk improvements and accessible transit spots and shelters, improve pedestrian crosswalks and pedestrian amenities at bus stops.
- Bus only and turn lane: Evaluate bus only, bike, and turn lane at intersections (ex.: Oak Avenue, Sungarden Drive, and Woodmore Oaks Drive.

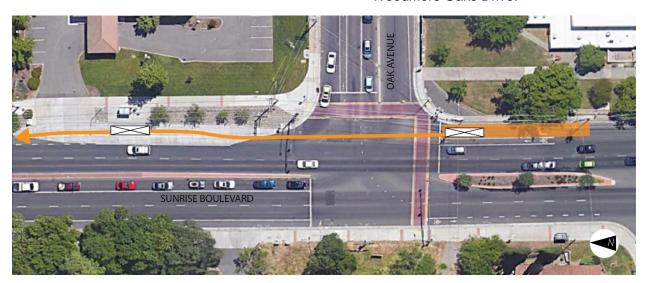


Figure 15: Example of potential Use of the Turn Lane for Quicker Access to Farside Stops

Segment 3: Woodmore Oaks Drive to Madison Avenue

These improvements would increase speeds and reduce delays by streamlining the route and removing three turns northbound along the route; create a more multimodal environment; and increase connectivity between modes.

- 4. Streamline route: Eliminate the diversion at Arcadia Drive and Greenback Lane and realign the bus route on Sunrise Boulevard. Collaborate with the City of Citrus Heights for the implementation of the transit center at the Sunrise Mall redevelopment.
- 5. Multimodal improvements: Safety improvements at major intersection such as new island to reduce length of crossing (ex.: Greenback Lane and Madison Avenue) and improve side street bicycle network to access Sunrise Boulevard (ex.: Greenback Lane, Madison Avenue). This improvement will enhance bike connectivity to adjacent neighborhoods and make the intersections between major arterials accessible for pedestrians, as these wide streets with long exposure times, multileg crossings, and large corner radii make the area unattractive for pedestrians.
- 6. Enhance network connectivity: Collaboration with the City of Citrus Height for potential mobility hub in conjunction with Sunrise Mall redevelopment to link key transportation modes, including transit, active transportation, and smart mobility.

Segment 4: Madison Avenue to the American River

These improvements would decrease travel times by eliminating two turns and streamlining the route; would enhance

pedestrian access to bus stops; and would improve safety at the intersections of Sunrise Boulevard with Winding Way, California Avenue, and Fair Oaks Boulevard.

- Streamline route: Eliminate the diversion on Winding Way/Fair Oaks Boulevard and realign the bus route on Sunrise Boulevard.
- 8. Improve pedestrian infrastructure:

 Multimodal improvements between

 Winding Way and Fair Oaks Boulevard to accommodate new bus stops including better sidewalk and pedestrian crossing.

Segment 5: American River to Sunrise LRT Station

There is an opportunity to streamline service along the southern portion of Sunrise Boulevard. Current service deviates from Sunrise to serve Rancho Cordova. New service could continue on Sunrise Boulevard to connect to the Sunrise LRT Station. This would increase efficiency of the route and allow passengers to have direct access to the LRT station. A local route could serve Coloma Road through Rancho Cordova. New stops could be added along Sunrise Boulevard and SacRT could use existing stops from the discontinued Route 28 at Coloma Road and Zinfandel Drive to serve the mobile home park.

 Streamline route: New terminal point at the Sunrise LRT Station with connection to local service to Rancho Cordova and new stops along Sunrise Boulevard.

For Sunrise Boulevard, cross sections showing existing and proposed lane configuration were developed to demonstrate the potential use of the right-of-way. These are presented on the following pages.

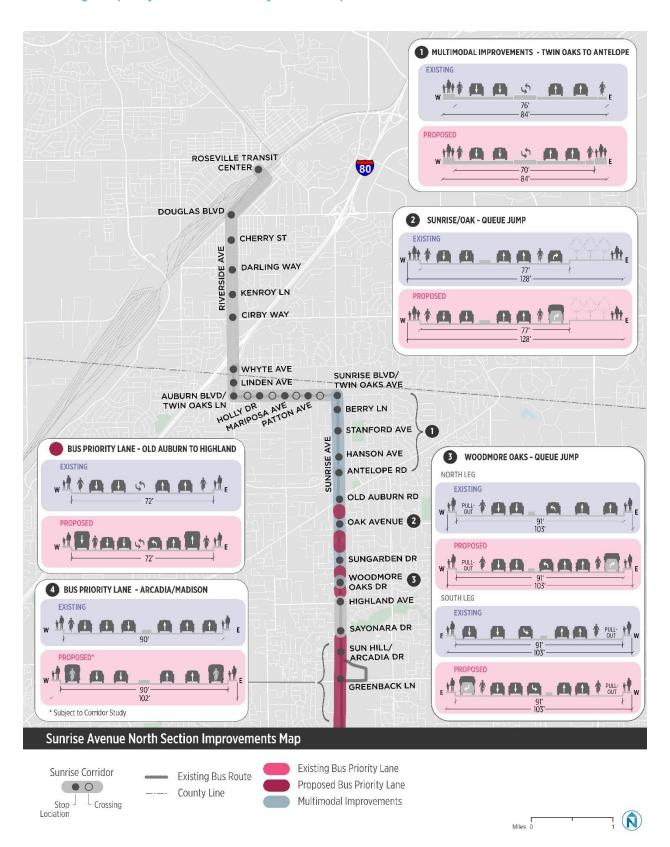


Figure 16: Sunrise Boulevard (North Section) Cross Sections Map

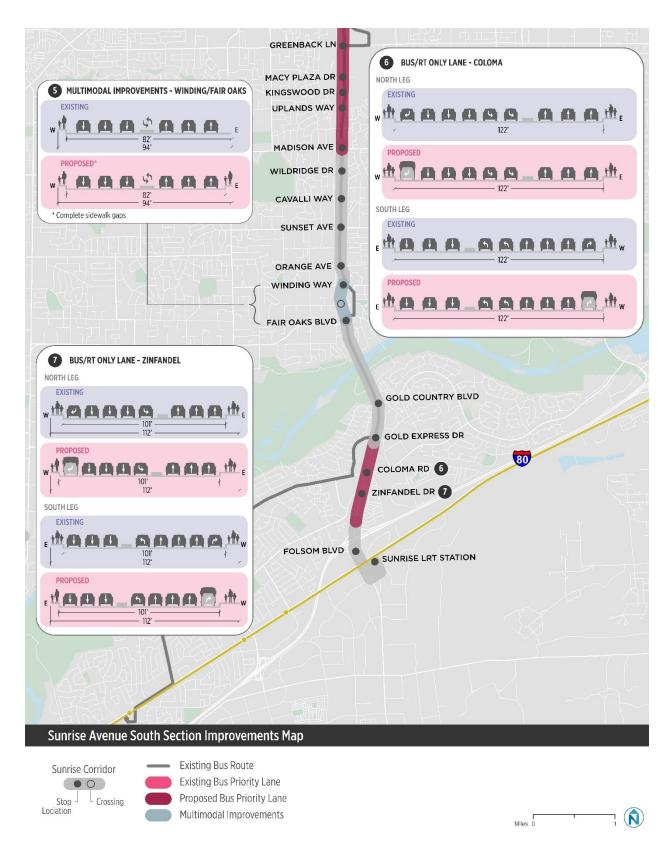


Figure 17: Sunrise Boulevard (South Section) Cross Sections Map

Time Savings

Current southbound scheduled run times between Louis and Orlando Transit Center and Mather Field/Mills Station are 49 minutes (noon)-51 minutes (5 PM). Northbound running times are 46 minutes (noon) and 49 minutes (5 PM). Keeping Route 21 buses on Sunrise Boulevard, instead of the diverting at

Arcadia and Greenback Lane, Fair Oaks
Boulevard and Coloma Road would save 9
minutes and 3.4 miles northbound and 6
minutes and 2.7 miles southbound. Coupled
with the other transit priority treatments, total
roundtrip savings could be 19-24 minutes.
Table 11 below is a summary of potential
travel time savings.

Table 11: Time Saving Estimation (in minutes) for Sunrise Boulevard

Direction	Route Streamlining	Transit Priority Treatments	Total	Current Run Times*	Percent
Southbound	6	2-5	8-11	49	16-22%
Northbound	9	2-4	11-13	46	24-28%
Round Trip	15	4-9	19-24	95	20-25%

^{*} Weekday noon between Louis & Orlando and Mather Field/Mills

Watt Avenue

The primary route in the Watt Avenue corridor is Route 84, which operates between Elverta Road and Watt/Manlove Station and includes diversions off of Watt Avenue in Antelope, Arden-Arcade, and Rosemont. Other routes along Watt include 26-Fulton between Elverta Road and James Way and between Peacekeeper Way and Auburn Boulevard. Routes 13 and 82 also serve short stretches of Watt Avenue.

Speed Map

Figure 18 shows the speed map for the north portion of the corridor between Baseline Road and the I-80/Watt LRT Station. There are only a couple of slowdowns – one after I-80 in the northbound direction and one after the Watt/I-80 Station in the southbound direction. The I-80 LRT station is the only location with average weekday dwells longer than a minute. This dwell is not scheduled and could be due to volume of passengers boarding and alighting at the light rail connection point.

Figure 19 shows the speed map for the south portion of the Watt Avenue corridor between I-80/Watt LRT Station and Watt/Manlove LRT Station. There are more slowdowns in the south portion of the corridor, compared to the north. Northbound slowdown locations include the left-hand turn onto Arden Way from Watt Avenue and the left turn from Butano Avenue onto Watt Avenue after serving the Kaiser Medical Center. Southbound slow speeds are evident in front of Kaiser Hospital on Morse Avenue. Significant delays also occur around the Watt/Manlove Station.

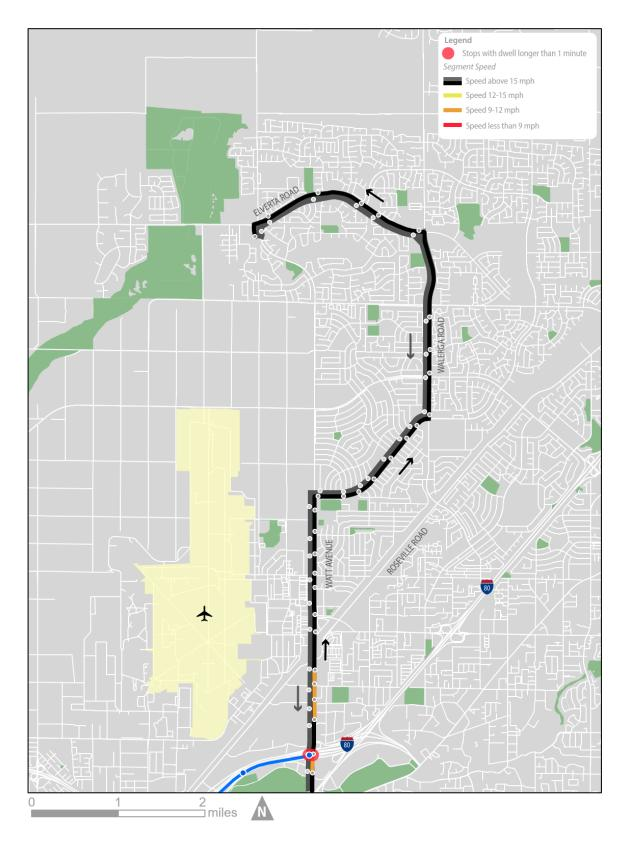


Figure 18: Watt Avenue (North Section) Speed Map

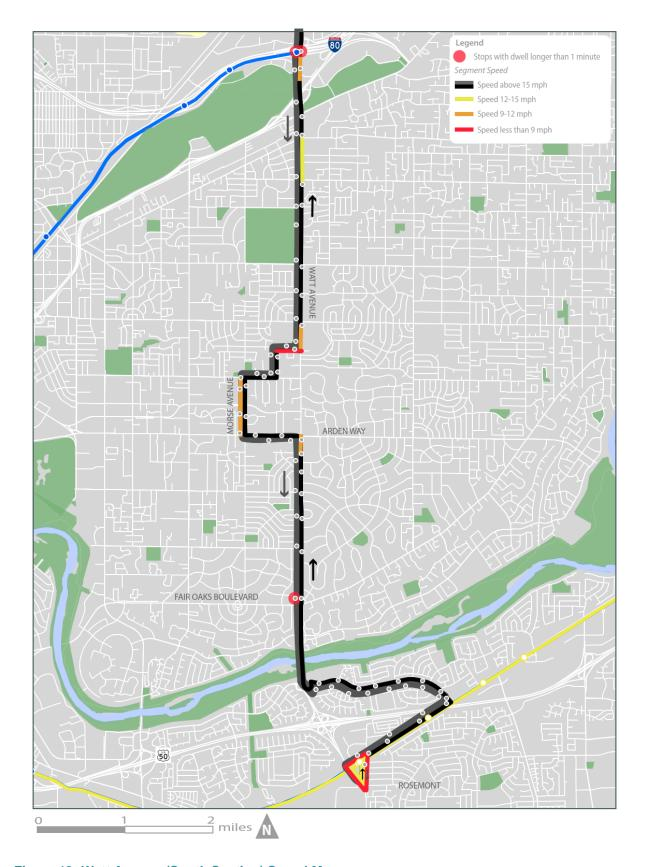


Figure 19: Watt Avenue (South Section) Speed Map

SacRT High Capacity Bus Service Study – Final Report

Improvements

Figure 20 and Figure 21 present key improvements that are proposed for the Watt Avenue corridor. The potential HCBS corridor

is highlighted in yellow and the existing Route 84 is the gray line. The route is divided into seven segments and proposed application of techniques from the toolkit are shown for each of the seven segments.

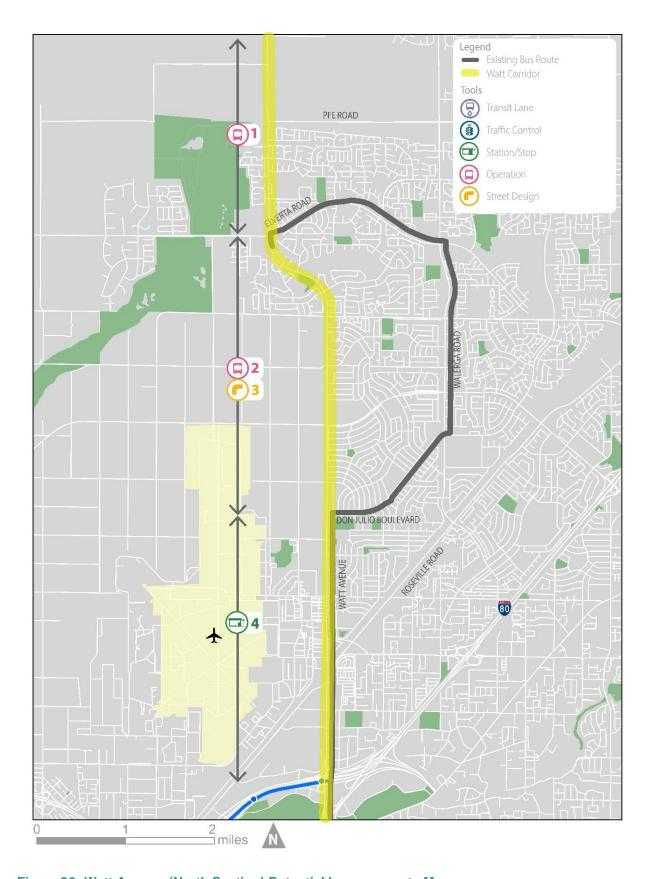


Figure 20: Watt Avenue (North Section) Potential Improvements Map

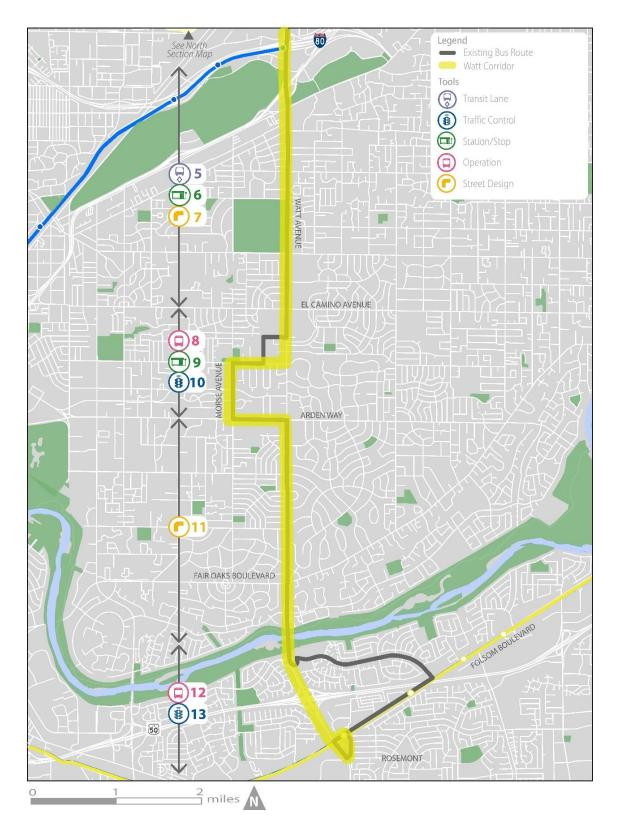


Figure 21: Watt Avenue (South Section) Potential Improvements Map

Segment 1: Baseline Road to Elverta Road

This improvement would increase regional connectivity and serve new developments in the area, including future development at Placer Vineyards on Baseline Road, and the current development between Elverta Road and PPE Road.

1. Extend service to Placer County:
Provide direct connection to Placer
County by extending Route 84 north.

Segment 2: Elverta Road to Don Julio Boulevard

These improvements would increase the intuitiveness of service in the Watt Avenue corridor and increase multimodal access to stops. Keeping service on Watt Avenue for Route 84, while using Route 26 to cover local service, would prepare Watt Avenue for HCBS. Providing multimodal improvements will increase access for active transportation, increase safety, and passenger amenities.

- 2. Straighten service along Watt Avenue: provide continuous service along Watt Avenue by integrating service on Route 84 with Route 26. Route 84 would continue along Watt Avenue to Elverta Road, while Route 26 would continue to run as a local route and cover service on Don Julio Boulevard and Walgera Road.
- 3. Multimodal improvements: Multimodal improvements including evaluating multimodal lane through restriping, closing gaps in the sidewalk, and improving pedestrian crossing; evaluate using the parallel service lane as a dedicated bike route.

Segment 3: Don Julio Boulevard to I-80 LRT Station

This improvement would reduce travel time and provide more consistent run times along the corridor by consolidating stops. SacRT could focus on the reduced number of stops and install extra amenities such as shelters and benches. Figure 22 shows an existing stop at the intersection of Myrtle Avenue and Watt Avenue without any shelter or bench.

4. Stop consolidation: Consolidate stops and improve stop amenities in this segment of Watt Avenue.



Figure 22: Existing bus stops on Watt Avenue (Northbound) at the intersection with Myrtle Avenue

Segment 4: I-80 LRT Station to Cottage Way

These improvements would reduce bus delays, improve amenities for passengers, and provide better access to bus stops. Furthermore, as multiple routes travel on this segment (Route 26, 84 and 93) there is an opportunity to increase safety and comfort for riders for multiple routes. Evaluate a Complete Streets option, including multimodal lanes, enhancing sidewalks, and improving pedestrian crossings to better access bus stops. It would also create a more pleasant experience for riders and potentially attract more riders if there were more amenities at stops.

- Right turn only except bus: Right turn only except bus lane at northbound at Auburn Boulevard and southbound at El Camino Avenue to reduce delays at intersections.
- 6. Stop consolidation: consolidate stops and provide better amenities at stops. This would reduce stopping and going and provide more consistent run times.
- Multimodal improvements: Evaluate complete street options including a multimodal lane, enhancing sidewalks, and pedestrian crossing to better access bus stops.

Segment 5: Cottage Way to Arden Way

These improvements will speed up the service, prepare the corridor for HCBS, and make it more attractive to riders. It includes improving multimodal access and inter-modal travel, streamlining the route, evaluate potential locations for signal priority treatments, and enhance network connectivity.

Mobility hubs showcase the connections among different transportation modes by linking transit, active transportation, micromobility and other transportation services (ex.: carshare) at a specific location. They can be combined with other amenities such a community gathering place for nearby employees, residents, and visitors.

8. Streamline route: Remove deviation on Butano Drive and straightening the route along Cottage Way. SacRT would decrease travel time while continuing service to the Kaiser Medical Center.

9. Enhance network connectivity: Evaluate implementation of a mobility hub in partnership with the medical center, other local businesses and the City, including connection with the Arden Way Services to provide a more seamless

transition between routes.

10. Transit signal priority: Evaluate signal priorities on Watt to speed up service at the diversion. Signal timing adjustments, bus detection or queue jump lanes could be used in the Arden-Arcade area to reduce the amount of time that buses wait to make left turns, further speeding up service and making it more attractive to riders.

Segment 6: Arden Way to American River

This section is characterized by residential areas, fewer traffic lanes, and slower speeds. However, it is not pedestrian friendly, as there are gaps in the sidewalks and bicycle lanes and a lack of crosswalks. The improvements aim to make the corridor safer and more inviting for passengers. Improving pedestrian access would also improve bus access. For example, some stops don't have any sidewalks, which makes the bus stop relatively unsafe and inaccessible for persons with disabilities..



Figure 23: Bus Stop at San Ysidrio Way and Watt Avenue

SacRT High Capacity Bus Service Study - Final Report

11. Street design: Pedestrian and multimodal improvements, including closing gaps in the sidewalk to improve access to transit and restripe to use bike and parking lane to create multimodal lanes for transit and bikes.

Segment 7: American River to Watt/Manlove LRT Station

These improvements will prepare the corridor for HCBS and reduce travel times. An express service could be provided with peak overlay service on Watt Avenue and continued service on La Riveria Drive in order to meet local service needs. Transit signal priority will address the left-turns delays into the Watt/Manlove Station from Watt Avenue. In addition, it would use the existing bus only lane to speed up time at the intersection and to create direct bus access to the light rail.

- 12. Streamline route: Provide Express
 Service to the Watt/Manlove Station by
 removing the Route 84 diversion onto La
 Riviera Drive and continue directly to the
 Watt/Manlove LRT Station.
- **13. Transit signal priority:** Signal priority to access the Watt/Manlove Station using the bus only lane.

For Watt Avenue, cross sections showing existing and proposed lane configuration were developed to demonstrate the potential use of the right-of-way. These are presented on the following pages.

SacRT High Capacity Bus Service Study – Final Report

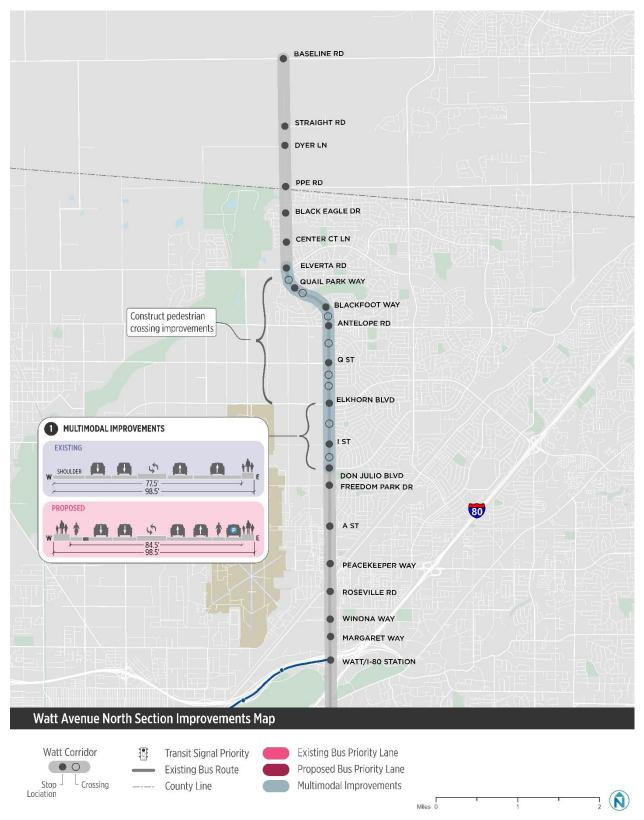


Figure 24: Watt Ave (North Section) Cross Sections Map

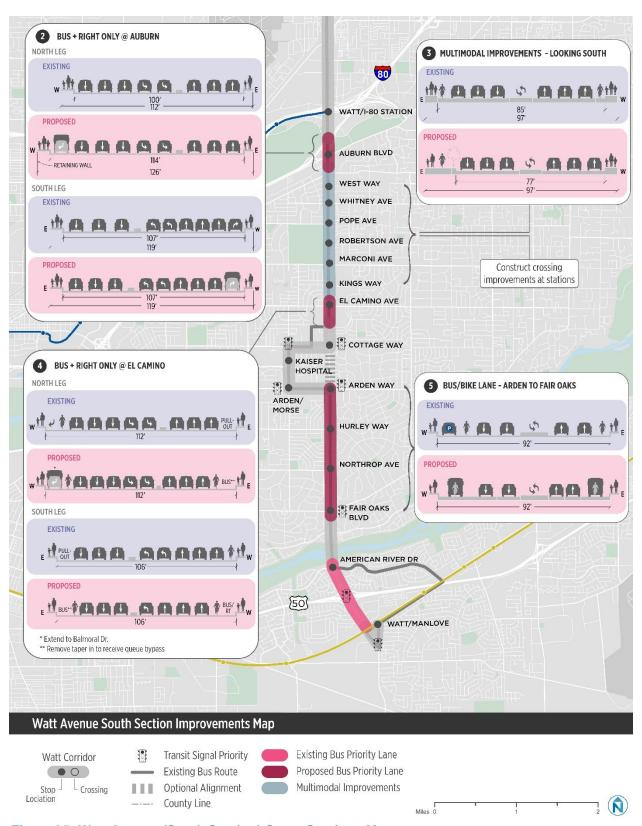


Figure 25: Watt Avenue (South Section) Cross Sections Map

Time Savings

Current southbound scheduled running times are 67 minutes (noon) – 65 minutes (5 PM). Northbound run times are 66 and 78 minutes, at noon and 5 PM Keeping northbound and southbound Route 84 buses on Watt Avenue instead of the deviations at Don Julio

Boulevard, Cottage Way and La Riviera Drive would save 17 minutes southbound and 4.8 miles. It would save 12 minutes and 4.6 miles northbound. Coupled with the other transit priority treatments, total southbound savings could be 20-23 minutes; northbound savings could be 15-19 minutes. Table 12 below shows a summary of potential travel time savings.

Table 12: Time Saving Estimation for Watt Avenue

Direction	Route Streamlining	Transit Priority Treatments	Total	Current Run Times*	Percent
Southbound	17	3-6	20-23	67	30-34%
Northbound	12	3-7	15-19	66	23-29%
Round Trip	39	6-13	35-42	133	26-32%

^{*} Weekday noon between Watt & Elverta and Watt/Manlove

Long-Term Vision

As transit speed, reliability, and service improve in each corridor and as streets become multimodal through the incremental improvements proposed, HCBS (which involves higher capital cost improvements) will become a more viable option. Starting with baseline, incremental improvements towards HCBS will allow SacRT to seek funding through FTA Small Starts. FTA guidelines requires the following elements:

- The route must have <u>defined stations</u> that comply with the Department of Transportation standards for buildings and facilities under the Americans with Disabilities Act, offer shelter from the weather, and provide information on schedules and routes.
- 2. The route must provide <u>faster</u> <u>passenger travel times</u> through congested intersections by using active signal priority in a separated guideway, if it exists, and either queue-jump lanes or active signal priority in a non-separated guideway.
- 3. The route must provide short
 headways and bidirectional service
 for at least a fourteen-hour span of
 service on weekdays. Short headway
 service on weekdays consists of either
 (a) fifteen-minute maximum headways
 throughout the day, or (b) ten-minute
 maximum headways during peak
 periods and twenty-minute maximum
 headways at all other times.
- The provider must apply a separate and consistent <u>brand identity to</u> stations and vehicles.

In addition to the transit priority and access improvements described above, HCBS includes more widely-spaced stations, including main intersections, transfer connections, key destinations, and other highneed locations; larger shelters, boarding platforms, other amenities at stations; all-door bus boarding; and advanced bus technology and larger buses.

Service Standards

The following service standards are based on FTA guidelines and should be the minimum service requirement for a successful HCBS:

- Bi-directional service
- 15-minute all day service (weekday)
- Minimum 14-hour span of service

Terminal Points and Stop Locations

For the four corridors, there is an opportunity to consolidate stops since most (50%+) of the ridership is concentrated among a small number of stops. By removing some of the stops along the route, the riders will get faster and more reliable travel times. SacRT could then focus on providing better amenities and access at the remaining stops.

The maps below identify the potential alignment of HCBS on the four corridors with key connection points to other services or transit centers. The maps do not show all stops along the route but stops should be located at connecting points to other transit lines, major trip generators, or in a location with high transit needs.

SacRT High Capacity Bus Service Study – Final Report

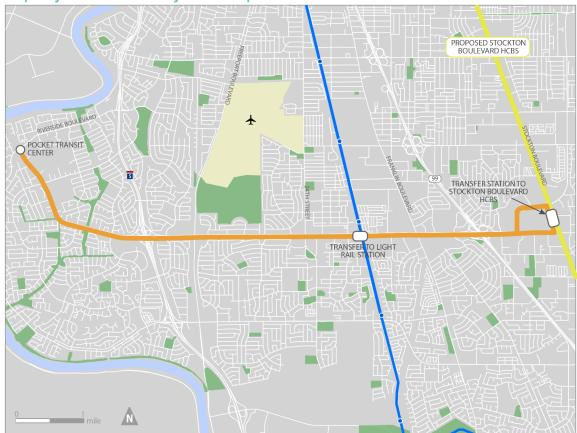


Figure 26: Proposed HCBS Alignment for Florin Road

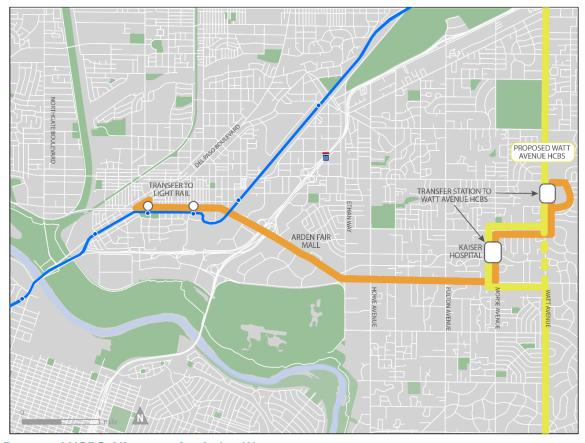


Figure 27: Proposed HCBS Alignment for Arden Way

There is an opportunity to introduce HCBS on Sunrise Boulevard in two distinct phases:

- Phase 1: Louis and Orlando Transit Center to Sunrise Light Rail Station
- Phase 2: Louis and Orlando Transit Center to Roseville Transit Center

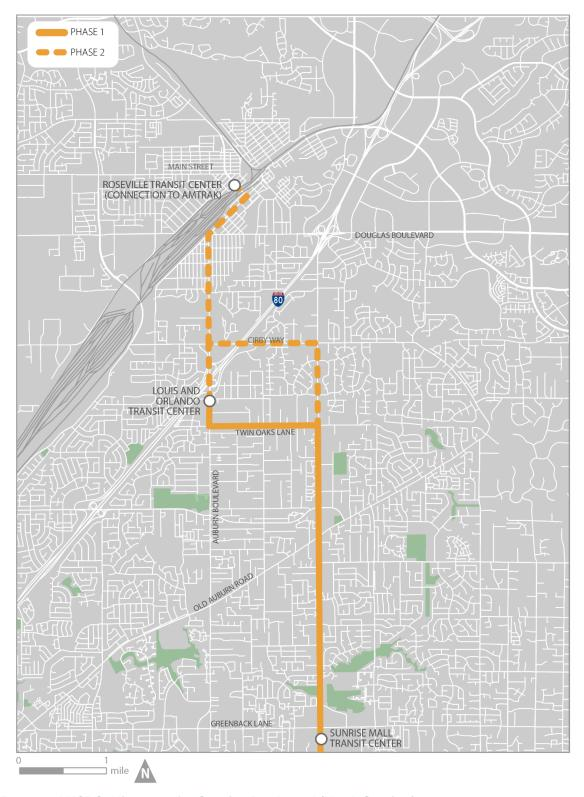


Figure 28: Proposed HCBS Alignment for Sunrise Boulevard (North Section)

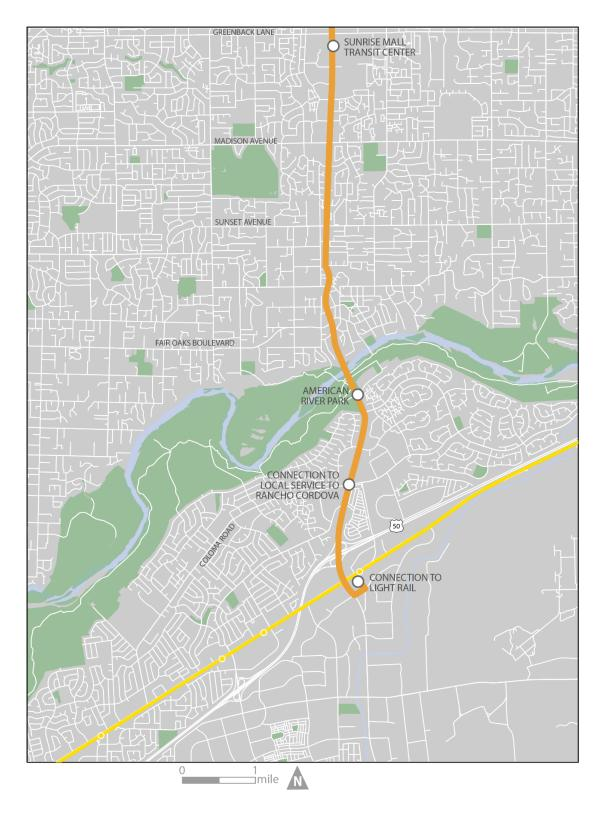


Figure 29: Proposed HCBS Alignment for Sunrise Boulevard (South Section)

There is an opportunity to introduce HCBS on Watt Avenue in three phases:

- Phase 1: I-80/Watt Light Rail Station to Watt/Manlove Light Rail Station
- Phase 2: Elverta Road to I-80/Watt Light Rail Station
- Phase 3: Elverta Road to Baseline

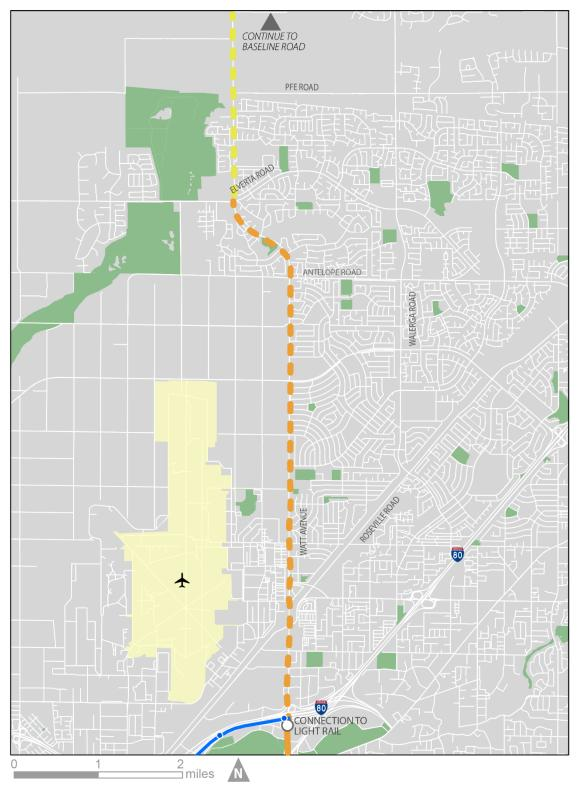


Figure 30: Proposed HCBS Alignment for Watt Avenue (North Section)

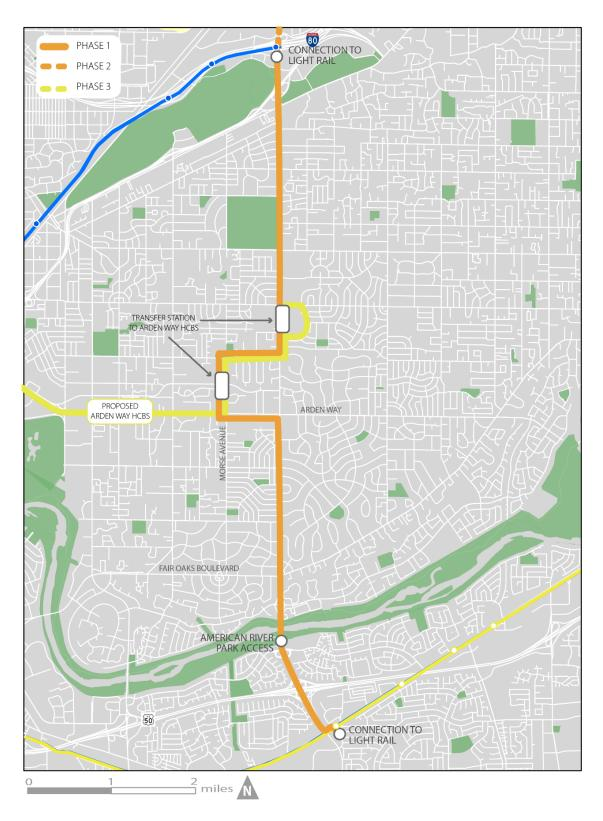



Figure 31: Proposed HCBS Alignment for Watt Avenue (South Section)





IMPLEMENTATION STRATEGIES

Implementing the recommendations for HCBS in the four corridors identified would require financial resources and both internal and external coordination. These requirements will vary from one corridor to another depending on the jurisdictions they traverse, on-going planning efforts, and political support. The following section estimates the operating and capital costs for implementation of HCBS in each corridor, suggests potential funding strategies, and provides sources that SacRT could use for implementation.

Operating Costs for HCBS

Operating costs for HCBS were calculated using the software Remix. The operating costs are based on the alignments presented in the previous section with the following assumptions:

- Hourly operating cost of \$155⁶,
- 15-minute headways,
- All day service between 6 AM and 10 PM (unless the previous service began earlier),
- Minimum layover set at 18 percent of one-way run time, and
- 10 percent savings in addition to the Remix run time based on the

proposed alignments of the route to account for stop spacing and various transit priority treatments.

Table 13: Annual Operating Costs for HCBS

Route	Vehicle Count	Operating Cost (\$/year)
Arden Way	4	3,309,638
Florin Road	5	4,155,098
Sunrise Boulevard Phase 1	6	5,087,035
Sunrise Boulevard Phase 2	7	6,167,373
Watt Avenue Phase 1	5	3,643,792
Watt Avenue Phase 2	7	6,104,592
Watt Avenue Phase 3	9	7,325,511

Capital Costs

An order-of-magnitude HCBS capital cost for each corridor was calculated based on the cost per mile for other bus rapid transit projects. The costs assume no land acquisition or other situations that could increase costs (e.g., contaminated soils, utility relocation). Recent BRT project costs per

⁶ Sacramento Regional Transit District, FY 2020 – Key Performance Report, September 2019, https://sacrt.com/documents/Performance/KPR0919.pdf

SacRT High Capacity Bus Service Study - Final Report

mile, which includes buses, have averaged over \$11 million per mile in 2020 dollars. Costs can vary widely depending on local situations and the extent of improvements. The proportion of total costs needed to purchase buses also varies depending on the number of buses needed and the cost of right-of-way and other improvements.

Table 14 assumes an average cost, including buses, of \$15 million per mile, about 30% higher than the \$11 million. This is appropriate at this early stage of the planning process given the wide variation in each corridor, and the uncertainty around the locations, types and levels of improvements, and the varying complexity of right-of-way. These cost estimates can be refined as planning for each corridor advances.

Table 14: High-Level Capital Cost Estimates for HCBS

Corridor	Extent	Length (in miles)	Total Cost (in millions)
Arden Way	Del Paso Boulevard to Watt Avenue	5.6	\$84
Florin Road	Riverside Boulevard to Stockton Boulevard	6.9	\$104
Sunrise Boulevard Phase 1	Louis and Orlando Transit Station to Sunrise LRT Station	9.7	\$146
Sunrise Boulevard Phase 2	Louis and Orlando Transit Station to Roseville Transit Center	2.3	\$35
Sunrise Boulevard (Total)	Roseville Transit Center to Sunrise LRT Station	12.0	\$180
Watt Avenue Phase 1	Watt/I-80 LRT Station to Watt/Manlove LRT Station	6.7	\$101
Watt Avenue Phase 2	Watt/I-80 LRT Station to Elverta Road	5.0	\$75
Watt Avenue Phase 3	Elverta Road to Baseline Road	2.5	\$38
Watt Avenue (Total)	Baseline Road to Watt/Manlove LRT Station	14.2	\$213

Funding Strategies

For implementation of the first phase of the long-term vision – which includes HCBS on Arden Way, Florin Road, Sunrise Boulevard (Phase 1) and Watt Avenue (Phase 1) - SacRT must identify \$433 million in grants to fund one-time capital needs and \$16.2 million in annual operations funding. The following strategies were identified to close the funding gap and are discussed in further details below:

- Seek additional state and regional funding
- Pursue federal grant funding and financing
- **3.** Use farebox for operating costs
- **4.** Partner and coordinate with local jurisdictions through on-going projects along the corridor
- **5.** Implement tactical transit solutions that require low capital costs

1. Seek Additional State and Regional Funding

State Funding

The State of California funding programs administered by Caltrans, the California State Transportation Agency (CalSTA), or the California Transportation Commission (CTC) that could support the Project include:

California Transportation Development Act (TDA)

The TDA funds a wide variety of activities, including planning, pedestrian and bicycle facilities, community transit services, public transportation, and bus and rail projects.

SacRT could rely on TDA funds to pay the

operating costs associated with express bus services once implemented.

Cap-and-Trade Program

The Transit and Intercity Rail Capital Program (TIRCP), supported by the cap-and-trade program, funds transformative capital improvements to reduce emissions of greenhouse gases by reducing congestion and vehicle miles traveled throughout California.

The Low Carbon Transit Operations Program (LCTOP), also funded by the cap-and-trade program, supports transit projects and operations that reduce GHG emissions.

Caltrans' Sustainable Transportation Planning

Caltrans' Sustainable Transportation Planning Grant includes two pathways for potential funding. The Sustainable Communities Grants are intended to advance projects that align with goals established in the Regional Transportation Plan Guidelines and can vary in focus from year to year. The Strategic Partnerships Grants are focused on statewide, interregional, or regional transportation deficiencies, and include a sub focus on transit planning projects to address multimodal transportation deficiencies. Projects funded by these sources are generally limited to planning studies and cannot include engineering design or capital infrastructure activities.

Regional Funding

The Sacramento Area Council of Governments (SACOG) is the region's Metropolitan Planning Organization (MPO) and the Council of Governments. SACOG is an association of local governments in the six-county Sacramento region. Its members include the counties of El Dorado, Placer, Sacramento, Sutter, Yolo, Yuba and the 22 cities within the region.

SACOG provides transportation planning and funding for the region and serves as a forum for the study and resolution of regional issues.

Congestion Mitigation and Air Quality Improvement Program (CMAQ)

SACOG is responsible for sending Caltrans a "Congestion Mitigation and Air Quality Improvement Program (CMAQ) Implementation Plan," as required by the Federal Highway Administration (FHWA). This plan documents how SACOG's CMAQ funded projects support reaching Statewide CMAQ performance targets set by Caltrans. The CMAQ fund

2. Pursue Federal Grant Funding and Financing

FTA Mobility for All Pilot Program

This program aims to improve mobility options through the innovative coordination of transportation strategies and builds partnerships to enhance mobility and access to vital community services for older adults, individuals with disabilities, and low-income individuals.

FTA Discretionary Grant Programs

FTA also offers discretionary grant programs, such as FTA 5307 Urbanized Area Formula Grants for transit capital and operating assistance in urbanized areas and for transportation-related planning or FTA 5310 Enhanced Mobility for Seniors and Persons with Disabilities Program to improve the mobility of seniors and individuals with disabilities by removing barriers to transportation services and expanding the transportation mobility options available.

3. Use Farebox for Operating Costs

This strategy focuses on applying user fees such as transit fares as a funding source for covering operating costs of increasing services in the proposed corridors. Unfortunately, transit has significantly increased costs and has experienced revenue losses because of COVID-19. An economic analysis determined a \$23.8 billion funding shortfall through the end of 2021, in addition to the \$25 billion allocated for public transportation in the CARES Act. This is mainly due to losses of ridership caused by the statewide shelter-in-place. As economy reopens, travel patterns might change which create opportunities for some corridors in the service area to provide shorter trips such as Sunrise and Watt.

⁷ American Public Transportation Association, "American Public Transportation Association Urges Lawmakers and Administration to Provide Additional COVID-19 Emergency Response and Recovery Funding" https://www.apta.com/news-publications/press-releases/releases/american-public-transportation-association-urges-lawmakers-and-administration-to-provide-additional-covid-19-emergency-response-and-recovery-funding/">https://www.apta.com/news-publications/press-releases/releases/american-public-transportation-association-urges-lawmakers-and-administration-to-provide-additional-covid-19-emergency-response-and-recovery-funding/

4. Partner and Coordinate with Local Jurisdictions through On-Going Projects Along the Corridor

Some of the local jurisdictions have implemented improvements to their right-of-way that benefits SacRT. It is the case of the City of Citrus Heights, through its Sunrise Boulevard Complete Street Project, has implement safety improvements at bus stops and closed gaps in the sidewalk. Other win-win partnerships include the Stockton Boulevard Corridor Study that evaluates complete street designs in Stockton.

Other opportunities for partnerships include Vision Zero efforts by the City of Sacramento on Florin Road; a proposed Complete Streets project on Watt Avenue near Roseville Road in unincorporated Sacramento County; and the Arden Way Complete Streets project programmed in the 2021 MTP.

There are also opportunities to partner with developers. An example includes the Sunrise Mall redevelopment project on Sunrise Boulevard. The redevelopment will include a new transit center for Route 21, among others. There is the opportunity to improve the right-of-way for all modes at this location by partnering with local jurisdictions.

5. Implement Tactical Transit Solutions that Require Low Capital Costs

Tactical transit projects use lower-cost, temporary materials and short-term tactics to pilot, test, or expedite projects while longerterm planning occurs. Tactical transit projects:

- Are implemented within 1 to 2 years;
- Use impermanent or low-cost materials;
- Have a smaller budget (often less than \$100,000) than a typical capital project;
- Are short-duration projects, but are part of a larger or longer-term effort; and
- Accelerate the implementation of permanent infrastructure.

Benefits from tactical transit projects include:

- Speed & Reliability: Faster and more reliable bus travel times
- Access & Safety: Improved access to stops for pedestrians, disabled individuals, and bicycles
- Rider Experience: Enhanced sense of place around transit stops.⁸

This funding strategy aims to test concepts within the region before dedicating more funding and allows SacRT to monitor the results of the project. It will provide quickly-realized results without doing long-term planning and seeking large amounts of funding. This allows for greater flexibility.

⁸ National Academies of Sciences, Engineering, and Medicine 2019. Fast-Tracked: A Tactical Transit Study. Washington, DC: The National Academies Press.

Monitoring Results

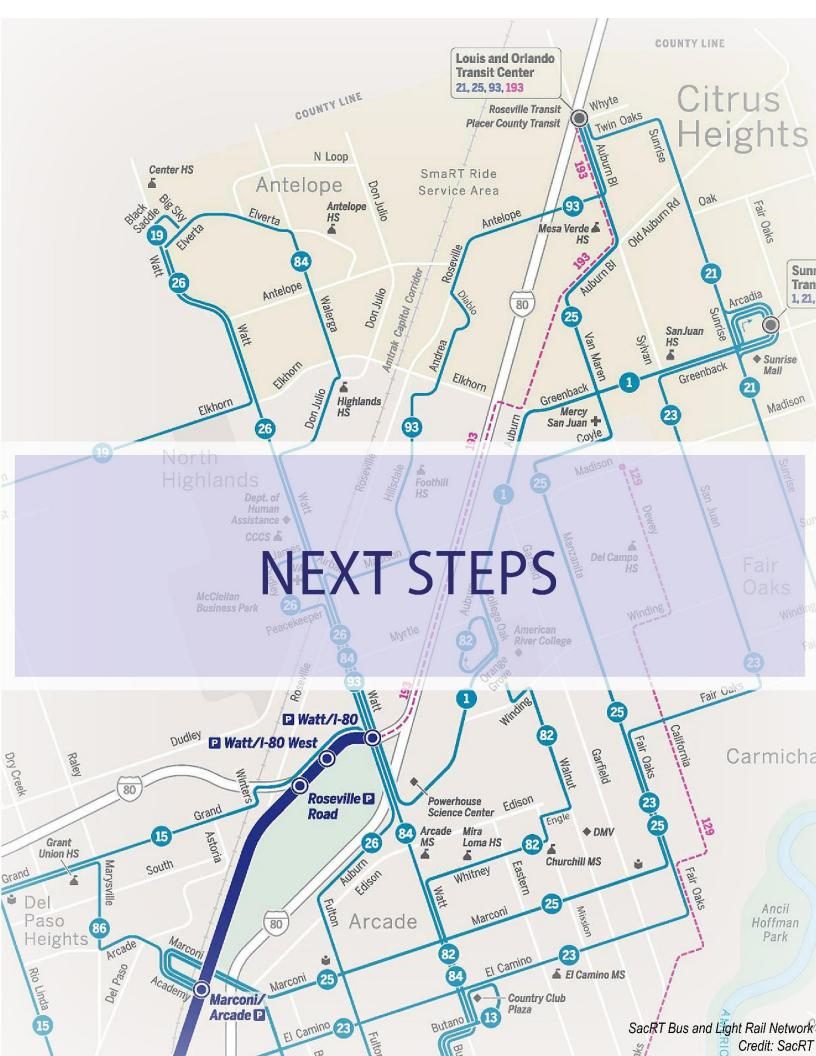
The following performance metrics are recommended for regular evaluation of the initial focus improvements. Baseline data points for each metric should be established prior to the launch of new service – post-implementation metrics will be compared to pre-service levels where data is available.

SacRT's Operations and Customer Service teams will undertake the regular evaluation of operations and productivity of the proposed new service. The following metrics will be examined on schedule defined in Table 15.

Staff will need to monitor and be prepared to scale or adjust service levels and other factors as appropriate. If improvements fail to meet desired outcomes, staff may need to consider ways to adjust the service to maintain cost effectiveness. This includes reducing service frequency, span, or adjusting other operation levels that affect the cost to run the service. SacRT should seek to stay nimble in adjusting service design and levels based on how the service performs against the stated goals of the service and against the performance metrics.

Table 15: Performance Monitoring

Metric	Success Criteria	Reporting Schedule	Source
On-Time Performance	Increased OTP	Monthly	SacRT Operations
Cost per passenger	Stable	Monthly	SacRT Operations
Farebox Recovery	Stable	Monthly	SacRT Operations
Route Ridership	Increased	Monthly	SacRT Operations
Customer Feedback	Positive customer feedback to staff, customer service	Monthly	SacRT Customer Service
	Positive customer feedback on on-board surveys	Annually	On-Board Survey



NEXT STEPS

This study takes the high capacity bus corridors identified in regional planning documents to the next phase by identifying focused improvements, defining a long-term vision for HCBS in the corridors, and highlighting potential partners for implementation. The following can help guide next steps:

- Work with regional partners and agencies. Regional support is critical for successful implementation of the longterm vision, as most of the corridors cover multiple jurisdictions. Developing synergies with other transportation authorities and transit providers in the region, such as Placer County, will be key to building support and pursuing potential grant funding for implementation.
- Develop partnerships with local jurisdictions. SacRT will have to connect with local jurisdictions in order to understand projects in their pipeline for these specific corridors; to identify potential common interest areas; and to develop funding strategies. For example, SacRT could leverage the City of Sacramento's Vision Zero efforts to improve bus stop amenities and pedestrian and bicycle safety on Florin Road.
- Implement tactical urbanism solutions.
 These small, low-cost spot improvements are a simple way to demonstrate efficacity of improvements to safety and transit reliability.

- Implement spot improvements to build ridership over time. Use incremental improvements for each corridor to build a faster, more direct, and more reliable service. These improvements will capture more riders and prepare for HCBS.
- Launch Pilot Enhanced Bus Service on Watt Avenue between I-80 LRT and Manlove LRT station. Watt Avenue is a key corridor to prioritize for spot improvements to reduce bus delays, increase frequency, and streamline the route to provide a more direct connection between key destinations.
- Work with the cities and Caltrans to develop a plan for signal priorities along corridors. Using this report, SacRT can identify slow transit segments and start having discussions with local jurisdictions and Caltrans regarding transit signal priorities at key locations.
- Create a more detailed funding strategy. A more detailed funding strategy for each corridor will be needed to leverage State and federal funds. General funding strategies have been identified, but they will need more detailed plans for capital and operating improvements and refined cost estimates.
- Adjust service as needed. As
 development and travel patterns change,
 partnerships materialize, or funding
 sources become available, priorities might
 change. Developing the HCBS network
 will require ongoing adjustments based on
 real-world experiences and changing
 mobility needs.

DRAFT

Produced by







STAFF REPORT

DATE: May 10, 2021

TO: Sacramento Regional Transit Board of Directors

FROM: Carmen Alba, VP, Bus Operations

SUBJ: AMENDING AND RESTATING THE BYLAWS OF THE MOBILITY

ADVISORY COUNCIL (MAC)

RECOMMENDATION

Adopt the Attached Resolution.

RESULT OF RECOMMENDED ACTION

Approving revisions to the Bylaws of the Mobility Advisory Council will update the procedures for the election of officers and MAC Standing Committees.

FISCAL IMPACT

There is no fiscal impact that will result from this action.

DISCUSSION

Sacramento Regional Transit District's (SacRT) Mobility Advisory Council (MAC) was formed in 2005 as a voluntary advisory body comprised of representatives from key agencies and organizations, as well as member of the general public, who are transit users and/or recognized for their advocacy and community service on behalf of the senior and disabled communities. The object and purpose of the MAC is to advise SacRT on system accessibility features and improvements, provide a communication link between SacRT and key stakeholder groups whose interests are representing persons with disabilities and seniors, and represent public transportation interests for persons with disabilities and seniors.

The 2021 MAC Work Plan includes a Performance Objective to amend the Mobility Advisory Council (MAC) Bylaws Part IV to define specific procedures for the election of officers and the MAC Standing Committees. In consultation with staff, the MAC Executive Committee developed proposed Bylaw revisions, which were presented to the full MAC at its April 1, 2021 meeting, and endorsed by an action of the MAC. Attachment 1 contains draft revisions of the Bylaws, with all new language underlined and language proposed for removal stricken; a clean copy of the Bylaws is attached to the Resolution as Exhibit A.

Some of the key changes are summarized below:

Article VII- Other Committees Section 1. <u>Standing Committees</u> – was revised by deleting "The Chair and Vice Chair of each Standing Committee will be elected after the expiration of a two-year term by nominations from the floor and a majority vote by the Committee."

An additional modification is that the Standing Committee Membership is changed so that in each odd numbered year, each member of the MAC will be allowed to volunteer to serve a two-year term on at least one Standing Committee of their choice. The term will begin immediately after selection with no term limits. Committee selection will be made prior to a vote for Chair and Vice-Chair of the Standing Committee.

Additionally, the election of the Chair and Vice-Chair of the Standing Committee is modified so that each will be elected for a two-year term during the January meeting of the full MAC of each odd numbered year. Nominations will be made by members of each Standing Committee and only members of the respective Standing Committee may vote for Chair and Vice-Chair of the Standing Committee. There are no term limits for the Chair and Vice-Chair of each Standing Committee.

The Bylaws were also modified to define the duties of the MAC Chair and Vice-Chair and the duties of each Standing Committee. One change of note is that the Vice-Chair who, in the absence or inability of the Chair to serve, will have all of the powers of the Chair and may perform all of the Chair's duties.

The Bylaws were also modified to be gender-neutral. To effectuate this change, throughout the bylaws he/she or his/her has been replaced with 'their' to include all people.

The proposed changes are shown in Attachment 1.

Staff recommends approval of the revisions to the Bylaws of the MAC.

Sacramento Regional Transit District Mobility Advisory Council BYLAWS

ARTICLE I - NAME

The name of this organization shall be MOBILITY ADVISORY COUNCIL, hereinafter referred to as the "MAC" or "Council."

ARTICLE II – MISSION AND PURPOSE

In accordance with Sacramento Regional Transit District's (SacRT) commitment to compliance with the Americans with Disabilities Act (ADA) and mobility for persons with disabilities and seniors, the mission and purpose of the MAC, organized as an advisory council, shall be to:

- 1. Advise on system accessibility features and improvements;
- 2. Provide a communication link between SacRT and key stakeholder groups whose interests are representing persons with disabilities and seniors; and,
- 3. Represent public transportation interest areas for persons with disabilities and seniors.

The MAC will annually review and adopt a work plan to achieve the mission and purpose set forth above.

ARTICLE III - MEMBERSHIP

Section 1. <u>Maximum Membership</u>. The membership of the Council is limited to seventeen representatives.

Section 2. <u>Membership Categories</u>. Representation will be composed of the following categories

- A. Nine "Agency or Organizational Representatives," who have direct affiliations with established agencies or organizations whose primary purpose is providing services or advocacy for persons with disabilities and seniors. The composition of Agency or Organizational Representatives should reflect a balance across various types of disabilities and organizations representing seniors.
- B. Eight "At-Large Representatives," of which four are representatives of seniors and four are representatives of persons with disabilities. At-Large

Representatives who serve as representatives of persons with disabilities should reflect a balance across various types of disabilities.

In selecting representatives, SacRT and the Council will strive to achieve balanced representation of service and advocacy interests as well as diversity in race, ethnicity, and gender. Preferably, Agency or Organizational Representatives and At-Large Representatives will be users of the RT fixed-route or paratransit systems.

Section 3. Membership Nomination and Selection Process. SacRT staff will obtain membership nominations as necessary to fill terms and vacancies and present them to the SacRT General Manager/CEO for confirmation. Nominations will be made through the recommendations of established agencies and organizations representing seniors or persons with disabilities throughout the SacRT service region. Such agencies and organizations will be identified on the MAC agency and organization representation list maintained and modified as needed by SacRT staff and approved by the SacRT General Manager/CEO. Individuals may nominate themselves as At-Large Representatives; however, letters supporting the nomination from established agencies or organizations as described above are encouraged. Employees of SacRT and its contractors directly involved in the provision of public transit services may not be members of the MAC.

If membership positions remain unfilled, the SacRT General Manager/CEO may direct that open Agency or Organizational Representative positions be filled by At-Large Representatives. The Council may also take action to recommend to the SacRT General Manager/CEO that open Agency or Organizational Representative positions be filled by At-Large Representatives.

The selection process for all confirmed nominees will include the review of written applications and, at the discretion of the SacRT General Manager/CEO, an oral interview. The interview panel will include the MAC Chair, Vice Chair, and the SacRT Staff Liaison to the MAC. Other MAC members may be included in the interview panel by the SacRT General Manager/CEO at his or her discretion. SacRT staff will compile the interview panel's recommended nominee list and present it to the SacRT General Manager/CEO. The SacRT General Manager/CEO will make the final selection of membership.

Section 4. Attendance Policy.

- A. MAC members are expected to attend a majority of all Regular and Special MAC meetings as well as their respective Standing Committee meetings each calendar year. Attendance is defined as being present for more than half the meeting. A phone call, email or voicemail message prior to the meeting to SacRT staff, MAC Chair, or when appropriate, Standing Committee Chair, anticipating an absence from the meeting constitutes an excused absence.
- B. SacRT staff and the Executive Committee will evaluate members' attendance as needed. SacRT staff will provide attendance records to the Executive Committee for their review.
- C. Attendance patterns of MAC members that are cause for review and subject to removal from the MAC by the discretion of the SacRT General Manager/CEO

include two consecutive unexcused absences and missing three or more meetings, whether excused or unexcused, in a six month period. Such attendance patterns will also result in the Executive Committee initiating a letter to the member requesting written reaffirmation, within ten business days, of his or her commitment to meeting attendance expectations.

D. The Executive Committee may make a recommendation to the SacRT General Manager/CEO that a member be removed from the MAC if the member: (1) does not respond to the Executive Committee's letter or indicates that he or she cannot meet the meeting attendance expectations or (2) reaffirms his or her commitment to the meeting attendance expectation, but has an additional absence, whether excused or unexcused, within a six month period. The SacRT General Manager/CEO has the ultimate discretion for removing a member from the MAC.

Section 5. Resignations. Any member may resign by filing a written resignation with the SacRT General Manager/CEO.

Section 6. <u>Term of Membership</u>. The term of each member shall typically be for four years. Terms will begin on January 1 and end on December 31, four years' later. The General Manager/CEO will set terms, however, so that no more than one-half of the terms expire each year. Members may be considered for re-appointment through the established nomination and appointment process.

ARTICLE IV – OFFICERS

Section 1. Officers and Duties. The Officers of the MAC will be a Chair and a Vice Chair. These Officers will perform the duties prescribed by these Bylaws and by the parliamentary authority adopted by the MAC. The Officers may serve as liaisons to other SacRT advisory bodies and the SacRT Board of Directors.

- A. Chair. The MAC will elect from its membership a Chair who will preside at all meetings of the MAC. The MAC Chair or his or her designee will act as the primary spokesperson for the MAC and will perform such other duties applicable to the office as prescribed by the parliamentary authority adopted by the Council.
- B. Vice-Chair. The MAC will elect from its membership a Vice Chair who, in the absence or inability of the MAC Chair to serve, will have all of the powers of the Chair and will perform all of those duties. The MAC Vice-Chair will perform such other duties from time to time as may be requested by the MAC Chair.

Section 2. Nomination Procedure, Time of Elections.

A. Nominations. The Nominations Committee will be established biennially at the odd-year September meeting and will consist of three MAC members. The MAC Chair will appoint the Chair of the Nominations Committee at this meeting. The Chair of the Nominations Committee will then appoint two additional MAC members to serve on the Nominations Committee. The Nominations Committee serves a single purpose, is not perpetual, and will be dissolved once its specific task is completed.

The Nominations Committee is responsible for creating a slate of proposed Officers (MAC Chair and Vice-Chair) from the MAC membership, one per position. The Nominations Committee will poll each MAC member as to his or her interest in running for the MAC Chair or Vice-Chair or recommending another MAC member to be considered as a nominee for an Officer position. Nominees selected for the slate must agree to accept the nomination.

The Nominations Committee will create a slate according to the following:

- 1. If the nominee for the MAC Chair is a disability representative, then the nominee for the MAC Vice-Chair must be a senior representative. If the nominee for the MAC Chair is a senior representative, then the nominee for the MAC Vice-Chair must be a disability representative.
- 2. Each nominee must have been a member of the MAC for at least twelve consecutive months prior to his or her nomination.

The Nominations Committee will report its proposed slate of Officers at the MAC's odd-year October meeting and/or in the November meeting agenda package.

B. Elections. The election of the Officers will be held at the odd-year November meeting. The MAC members at this meeting may also make nominations from the floor for any of the offices. If the elected MAC chair is a disability representative, then the elected Vice-Chair must be a senior representative. If the elected MAC Chair is a senior representative, then the elected Vice-Chair must be a disability representative. The elected Officers will begin their term of office at the January meeting of the following even-year.

Section 3. <u>Ballot Election, Term of Office</u>. The MAC Chair and Vice-Chair will be elected by an accessible ballot to serve for two years, or the balance of their MAC membership if less than two years. Those elected may serve beyond two years if successors have not been elected. The intent of the Council, when practicable, is to alternate the category of the member (senior or person with a disability) in the MAC Chair and MAC Vice-Chair each election, except when a current officeholder is eligible and willing to run for a second two-year term in the same position.

Section 4. Office Holding Limitations. The MAC Chair and Vice-Chair will not be eligible to serve for more than two consecutive two-year terms in the same office except that the SacRT General Manager/CEO may, in his or her discretion, allow a MAC Chair or Vice-Chair to serve one additional term. Individuals who have served two consecutive terms may be re-elected to office after a one-year absence from office.

Section 5. <u>Removal</u>. The MAC Chair or Vice-Chair can be removed from office upon a vote of two-thirds of the Council membership present at a Regular or Special meeting. The removal vote will be by an accessible ballot.

ARTICLE V – MEETINGS

Section 1. Regular Meetings. Regular Council meetings will be held monthly. Times and locations of Regular meetings will be set by resolution adopted by the MAC. A Regular meeting may be canceled by the MAC Chair or a majority vote of the MAC membership. The MAC's annual cycle of meetings will begin with the January meeting and conclude with the December meeting each year. The January meeting will include review of the annual work plan. SacRT staff will develop the annual work plan in consultation with the MAC.

Section 2. <u>Standing Committee Meetings</u>. All Standing Committee meetings will be scheduled and held as needed, but not less than once each calendar year for each committee. Times and locations of Standing Committee meetings will be set by the SacRT Staff Liaison in consultation with the Standing Committee Chairs. A scheduled Standing Committee meeting may be canceled by the Standing Committee Chair.

Section 3. <u>Special Meetings</u>. Special meetings may be called at any time by the MAC Chair or by a majority vote of the MAC membership. SacRT staff will provide written notice required for all Special meetings, with such notice posted at least 72 hours before the meeting.

Section 4. Meetings Open to the Public. MAC meetings will be conducted in public to the extent required by the Ralph M. Brown Act (Government Code §54950 et seq.). For meetings open to the public as required by the Ralph M. Brown Act, meeting agendas will be posted by SacRT staff in a public place and distributed to all members at least 72 hours before the meeting.

Section 5. <u>Quorum</u>. A majority of the members must be present at a meeting to constitute a quorum for the purposes of conducting business.

Section 6. Voting. Each member of the MAC has a single vote.

Section 7. <u>Actions</u>. All actions of the MAC will be by motion passed by a majority of the members present and voting.

Section 8. <u>Adjournment</u>. The MAC may adjourn any meeting to a time and place specified in the motion of adjournment.

ARTICLE VI - EXECUTIVE COMMITTEE

Section 1. <u>Committee Composition</u>. The Officers of the MAC, immediate past MAC Chair, and the Chair of each MAC Standing Committee will constitute the Executive Committee. In the absence of the Chair of a Standing Committee, the Vice Chair of that Standing Committee will serve on the Executive Committee, subject to availability. The immediate past MAC Chair will serve on the Executive Committee for one year following the end of his or her term of office in an advisory capacity. The Executive Committee will include the SacRT Staff Liaison, who will serve as Secretary to the Committee.

Section 2. Executive Committee's Duties. The Executive Committee will have general supervision of the affairs of the MAC between regular meetings, make recommendations to the MAC, and perform such other duties as specified in these Bylaws. The Executive Committee will lead the development of the monthly meeting agendas. The Executive Committee will recommend ad-hoc committees and Special meetings as needed to carry out the annual work plan. The Executive Committee will be subject to the direction of the MAC, and the Executive Committee will not take any action that conflicts with actions taken by the MAC, or the annual work plan. The Executive Committee will meet every month on a day to be established by the Executive Committee and additionally as needed.

ARTICLE VII – OTHER COMMITTEES

Section 1. <u>Standing Committees</u>. Two Standing Committees will be established and will report to the MAC as a whole. The scope of work for the Standing Committees will be guided by the annual work plan for the MAC. The "Access/Infrastructure Standing Committee" will address physical access to SacRT services for persons with disabilities and seniors and the "Training, Communications, and Policies Standing Committee" will address program access to SacRT services for persons with disabilities and seniors. **Delete text**-The Chair and Vice Chair of each Standing Committee will be elected after the expiration of a two-year term by nominations from the floor and a majority vote by the Committee. End deleted text Standing Committees may recommend ad-hoc committees, task forces, and Special meetings to the Executive Committee as needed to carry out the annual work plan. These ad-hoc committees and task forces will be charged with investigating, addressing, and making recommendations on specific emergent or critical specialty issues as needed. Ad-hoc committees and task forces will sunset immediately after their charge is completed. Each MAC member will serve on at least one Standing Committee.

Section 2. <u>Standing Committee Insert text Membership End text, Chairs and Vice-Chairs: .Delete text The Standing Committees' Chair and Vice-Chair will be elected for a two-year term by nominations from the floor and a majority vote by the Committee: End deleted text</u>

Insert text A. Standing Committee Membership: At the January meeting of odd numbered years, each member of the MAC will volunteer to serve a two-year term on at least one Standing Committee of their choice. The term of membership will begin immediately after a MAC member makes their selection. There are no term limits. Committee selection will be made prior to a vote for Chair and Vice-Chair of the Standing Committee.

B. Election of the Chair and Vice-Chair: The Chair and Vice-Chair of each Standing Committee will be elected for a 2-year term during the January meeting of the full MAC of each odd numbered year. Nominations will be made by members of each Standing Committee and only members of the respective Standing Committee may vote for Chair and Vice-Chair. There are no term limits for Chair and Vice-Chair. End text

<u>C. Insert text Duties of the End text</u> Standing Committee Chair...: Each Standing Committee Delete text Delet text will elect from its membership a End deleted text

Chair **Delete text** who **End deleted text** will preside at all of its meetings. The Standing Committee Chair, or their his or her designee, will act as the primary spokesperson for the respective MAC subcommittee and will perform such other duties applicable to the office as prescribed by the parliamentary authority adopted by the Council.

A Insert text D. Duties of the End inserted text Standing Committee Delete text Vice-End deleted text Chair—: Each Standing Committee Delete text will elect from its membership a End deleted text Vice- Chair who, in the absence or inability of the Chair to serve, will have all of the powers of the Chair and may perform all of the Chair's duties. The Standing Committee Vice Chair will perform other duties from time to time as may be requested by the Standing Committee Chair.

Delete text-Section 3. Nominations Committee. A Nominations Committee will be established biennially in odd years to coincide with the expiration of the terms of the MAC Chair and Vice-Chair. This committee will be responsible for reviewing and recommending Officers of the MAC as set forth in Article IV, Section 2. End deleted text

Section 4. Other Committees; Chair's Ex-Officio Committee Membership. Other committees, standing or ad-hoc, may be appointed by the MAC Chair, or the Standing Committee Chair(s), as the MAC or the Executive Committee may from time to time deem necessary to carry on the work of the MAC. The MAC Chair will be an ex-officio member of all committees except the Nominations Committee. The MAC Chair and Vice-Chair must not be a member of the Nominations Committee.

ARTICLE VIII – LIAISON WITH SACRT

There shall be an ongoing liaison between SacRT staff and the MAC. The SacRT General Manager/CEO will designate an SacRT staff person to serve as liaison. The liaison will prepare meeting notices, agendas, and minutes as required. The liaison will provide information, technical assistance, and facilitation assistance during all the MAC meetings.

ARTICLE IX - PARLIAMENTARY AUTHORITY

The rules contained in the current edition of Robert's Rules of Order Newly Revised will govern the MAC in all cases to which they are applicable and in which they are not inconsistent with these Bylaws and any special rules of order the MAC may adopt.

ARTICLE X – AMENDMENT OF BYLAWS

These Bylaws may be amended or repealed at any time by majority vote of the SacRT Board of Directors after consultation with, or by recommendation of, the MAC. A recommendation to the SacRT Board of Directors for amendment of these Bylaws is achieved by a two-thirds vote of the MAC members present at any Regular MAC meeting, provided that notice of such proposed amendment has been presented in substance or

completed text in writing to the MAC Chair and read by the Chair or his or her designee at a Regular MAC meeting prior to the time the proposed amendment is voted upon.

ARTICLE XI – TERM OF COUNCIL

The	MAC	will	remain	in	existence	until	discharged	by	action	of	the	SacRT	Board	of
Dire	ctors.						_	•						

Date Amended2/26/18

RESOLUTION NO. 21-05-0050

Adopted by the Board of Directors of the Sacramento Regional Transit District on this date:

May 10, 2021

AMENDING AND RESTATING THE BYLAWS OF THE MOBILITY ADVISORY COUNCIL (MAC)

NOW, THEREFORE, BE IT HEREBY RESOLVED BY THE BOARD OF DIRECTORS OF THE SACRAMENTO REGIONAL TRANSIT DISTRICT AS FOLLOWS:

THAT, the amended and restated Bylaws of the Mobility Advisory Council (MAC), as set forth in Exhibit A, are hereby approved.

		STEVE MILLER, Chair
АТТ	ΓEST:	
HEN	RY LI, Secretary	
Ву:	Cindy Brooks, Assistant Secretary	_

Sacramento Regional Transit District Mobility Advisory Council BYLAWS

ARTICLE I - NAME

The name of this organization shall be MOBILITY ADVISORY COUNCIL, hereinafter referred to as the "MAC" or "Council."

ARTICLE II - MISSION AND PURPOSE

In accordance with Sacramento Regional Transit District's (SacRT) commitment to compliance with the Americans with Disabilities Act (ADA) and mobility for persons with disabilities and seniors, the mission and purpose of the MAC, organized as an advisory council, shall be to:

- 1. Advise on system accessibility features and improvements;
- 2. Provide a communication link between SacRT and key stakeholder groups whose interests are representing persons with disabilities and seniors; and,
- 3. Represent public transportation interest areas for persons with disabilities and seniors.

The MAC will annually review and adopt a work plan to achieve the mission and purpose set forth above.

ARTICLE III - MEMBERSHIP

Section 1. <u>Maximum Membership</u>. The membership of the Council is limited to seventeen representatives.

Section 2. <u>Membership Categories</u>. Representation will be composed of the following categories

- A. Nine "Agency or Organizational Representatives," who have direct affiliations with established agencies or organizations whose primary purpose is providing services or advocacy for persons with disabilities and seniors. The composition of Agency or Organizational Representatives should reflect a balance across various types of disabilities and organizations representing seniors.
- B. Eight "At-Large Representatives," of which four are representatives of seniors and four are representatives of persons with disabilities. At-Large

Representatives who serve as representatives of persons with disabilities should reflect a balance across various types of disabilities.

In selecting representatives, SacRT and the Council will strive to achieve balanced representation of service and advocacy interests as well as diversity in race, ethnicity, and gender. Preferably, Agency or Organizational Representatives and At-Large Representatives will be users of the RT fixed-route or paratransit systems.

Section 3. Membership Nomination and Selection Process. SacRT staff will obtain membership nominations as necessary to fill terms and vacancies and present them to the SacRT General Manager/CEO for confirmation. Nominations will be made through the recommendations of established agencies and organizations representing seniors or persons with disabilities throughout the SacRT service region. Such agencies and organizations will be identified on the MAC agency and organization representation list maintained and modified as needed by SacRT staff and approved by the SacRT General Manager/CEO. Individuals may nominate themselves as At-Large Representatives; however, letters supporting the nomination from established agencies or organizations as described above are encouraged. Employees of SacRT and its contractors directly involved in the provision of public transit services may not be members of the MAC.

If membership positions remain unfilled, the SacRT General Manager/CEO may direct that open Agency or Organizational Representative positions be filled by At-Large Representatives. The Council may also take action to recommend to the SacRT General Manager/CEO that open Agency or Organizational Representative positions be filled by At-Large Representatives.

The selection process for all confirmed nominees will include the review of written applications and, at the discretion of the SacRT General Manager/CEO, an oral interview. The interview panel will include the MAC Chair, Vice Chair, and the SacRT Staff Liaison to the MAC. Other MAC members may be included in the interview panel by the SacRT General Manager/CEO at their discretion. SacRT staff will compile the interview panel's recommended nominee list and present it to the SacRT General Manager/CEO. The SacRT General Manager/CEO will make the final selection of membership.

Section 4. Attendance Policy.

- A. MAC members are expected to attend a majority of all Regular and Special MAC meetings as well as their respective Standing Committee meetings each calendar year. Attendance is defined as being present for more than half the meeting. A phone call, email or voicemail message prior to the meeting to SacRT staff, MAC Chair, or when appropriate, Standing Committee Chair, anticipating an absence from the meeting constitutes an excused absence.
- B. SacRT staff and the Executive Committee will evaluate members' attendance as needed. SacRT staff will provide attendance records to the Executive Committee for their review.
- C. Attendance patterns of MAC members that are cause for review and subject to removal from the MAC by the discretion of the SacRT General Manager/CEO

include two consecutive unexcused absences and missing three or more meetings, whether excused or unexcused, in a six-month period. Such attendance patterns will also result in the Executive Committee initiating a letter to the member requesting written reaffirmation, within ten business days of their commitment to meeting attendance expectations.

D. The Executive Committee may make a recommendation to the SacRT General Manager/CEO that a member be removed from the MAC if the member: (1) does not respond to the Executive Committee's letter or indicates that they cannot meet the meeting attendance expectations or (2) reaffirms their commitment to the meeting attendance expectation, but has an additional absence, whether excused or unexcused, within a six-month period. The SacRT General Manager/CEO has the ultimate discretion for removing a member from the MAC.

Section 5. Resignations. Any member may resign by filing a written resignation with the SacRT General Manager/CEO.

Section 6. <u>Term of Membership</u>. The term of each member shall typically be for four years. Terms will begin on January 1 and end on December 31, four years' later. The General Manager/CEO will set terms, however, so that no more than one-half of the terms expire each year. Members may be considered for re-appointment through the established nomination and appointment process.

ARTICLE IV – OFFICERS

Section 1. Officers and Duties. The Officers of the MAC will be a Chair and a Vice Chair. These Officers will perform the duties prescribed by these Bylaws and by the parliamentary authority adopted by the MAC. The Officers may serve as liaisons to other SacRT advisory bodies and the SacRT Board of Directors.

- A. Chair. The MAC will elect from its membership a Chair who will preside at all meetings of the MAC. The MAC Chair or their designee will act as the primary spokesperson for the MAC and will perform such other duties applicable to the office as prescribed by the parliamentary authority adopted by the Council.
- B. Vice-Chair. The MAC will elect from its membership a Vice Chair who, in the absence or inability of the MAC Chair to serve, will have all of the powers of the Chair and will perform all of those duties. The MAC Vice-Chair will perform such other duties from time to time as may be requested by the MAC Chair.

Section 2. Nomination Procedure, Time of Elections.

A. Nominations. The Nominations Committee will be established biennially at the odd-year September meeting and will consist of three MAC members. The MAC Chair will appoint the Chair of the Nominations Committee at this meeting. The Chair of the Nominations Committee will then appoint two additional MAC members to serve on the Nominations Committee. The Nominations Committee serves a single purpose, is not perpetual, and will be dissolved once its specific task is completed.

The Nominations Committee is responsible for creating a slate of proposed Officers (MAC Chair and Vice-Chair) from the MAC membership, one per position. The Nominations Committee will poll each MAC member as to their interest in running for the MAC Chair or Vice-Chair or recommending another MAC member to be considered as a nominee for an Officer position. Nominees selected for the slate must agree to accept the nomination.

The Nominations Committee will create a slate according to the following:

- 1. If the nominee for the MAC Chair is a disability representative, then the nominee for the MAC Vice-Chair must be a senior representative. If the nominee for the MAC Chair is a senior representative, then the nominee for the MAC Vice-Chair must be a disability representative.
- 2. Each nominee must have been a member of the MAC for at least twelve consecutive months prior to their nomination.

The Nominations Committee will report its proposed slate of Officers at the MAC's odd-year October meeting and/or in the November meeting agenda package.

B. Elections. The election of the Officers will be held at the odd-year November meeting. The MAC members at this meeting may also make nominations from the floor for any of the offices. If the elected MAC chair is a disability representative, then the elected Vice-Chair must be a senior representative. If the elected MAC Chair is a senior representative, then the elected Vice-Chair must be a disability representative. The elected Officers will begin their term of office at the January meeting of the following even-year.

Section 3. <u>Ballot Election, Term of Office</u>. The MAC Chair and Vice-Chair will be elected by an accessible ballot to serve for two years, or the balance of their MAC membership if less than two years. Those elected may serve beyond two years if successors have not been elected. The intent of the Council, when practicable, is to alternate the category of the member (senior or person with a disability) in the MAC Chair and MAC Vice-Chair each election, except when a current officeholder is eligible and willing to run for a second two-year term in the same position.

Section 4. Office Holding Limitations. The MAC Chair and Vice-Chair will not be eligible to serve for more than two consecutive two-year terms in the same office except that the SacRT General Manager/CEO may, in their discretion, allow a MAC Chair or Vice-Chair to serve one additional term. Individuals who have served two consecutive terms may be reelected to office after a one-year absence from office.

Section 5. <u>Removal</u>. The MAC Chair or Vice-Chair can be removed from office upon a vote of two-thirds of the Council membership present at a Regular or Special meeting. The removal vote will be by an accessible ballot.

ARTICLE V – MEETINGS

Section 1. Regular Meetings. Regular Council meetings will be held monthly. Times and locations of Regular meetings will be set by resolution adopted by the MAC. A Regular meeting may be canceled by the MAC Chair or a majority vote of the MAC membership. The MAC's annual cycle of meetings will begin with the January meeting and conclude with the December meeting each year. The January meeting will include review of the annual work plan. SacRT staff will develop the annual work plan in consultation with the MAC.

Section 2. <u>Standing Committee Meetings</u>. All Standing Committee meetings will be scheduled and held as needed, but not less than once each calendar year for each committee. Times and locations of Standing Committee meetings will be set by the SacRT Staff Liaison in consultation with the Standing Committee Chairs. A scheduled Standing Committee meeting may be canceled by the Standing Committee Chair.

Section 3. <u>Special Meetings</u>. Special meetings may be called at any time by the MAC Chair or by a majority vote of the MAC membership. SacRT staff will provide written notice required for all Special meetings, with such notice posted at least 72 hours before the meeting.

Section 4. Meetings Open to the Public. MAC meetings will be conducted in public to the extent required by the Ralph M. Brown Act (Government Code §54950 et seq.). For meetings open to the public as required by the Ralph M. Brown Act, meeting agendas will be posted by SacRT staff in a public place and distributed to all members at least 72 hours before the meeting.

Section 5. <u>Quorum</u>. A majority of the members must be present at a meeting to constitute a quorum for the purposes of conducting business.

Section 6. Voting. Each member of the MAC has a single vote.

Section 7. <u>Actions</u>. All actions of the MAC will be by motion passed by a majority of the members present and voting.

Section 8. <u>Adjournment</u>. The MAC may adjourn any meeting to a time and place specified in the motion of adjournment.

ARTICLE VI – EXECUTIVE COMMITTEE

Section 1. <u>Committee Composition</u>. The Officers of the MAC, immediate past MAC Chair, and the Chair of each MAC Standing Committee will constitute the Executive Committee. In the absence of the Chair of a Standing Committee, the Vice Chair of that Standing Committee will serve on the Executive Committee, subject to availability. The immediate past MAC Chair will serve on the Executive Committee for one year following the end of their term of office in an advisory capacity. The Executive Committee will include the SacRT Staff Liaison, who will serve as Secretary to the Committee.

Section 2. Executive Committee's Duties. The Executive Committee will have general supervision of the affairs of the MAC between regular meetings, make recommendations to the MAC, and perform such other duties as specified in these Bylaws. The Executive Committee will lead the development of the monthly meeting agendas. The Executive Committee will recommend ad-hoc committees and Special meetings as needed to carry out the annual work plan. The Executive Committee will be subject to the direction of the MAC, and the Executive Committee will not take any action that conflicts with actions taken by the MAC, or the annual work plan. The Executive Committee will meet every month on a day to be established by the Executive Committee and additionally as needed.

ARTICLE VII – OTHER COMMITTEES

Section 1. Standing Committees. Two Standing Committees will be established and will report to the MAC. The scope of work for the Standing Committees will be guided by the annual work plan for the MAC. The "Access/Infrastructure Standing Committee" will address physical access to SacRT services for persons with disabilities and seniors and the "Training, Communications, and Policies Standing Committee" will address program access to SacRT services for persons with disabilities and seniors. Standing Committees may recommend ad-hoc committees, task forces, and Special meetings to the Executive Committee as needed to carry out the annual work plan. These ad-hoc committees and task forces will be responsible for investigating, addressing, and making recommendations on specific emergent or critical specialty issues as needed. Ad-hoc committees and task forces will sunset immediately after their charge is completed. Each MAC member will serve on at least one Standing Committee.

Section 2. Standing Committee

- A. Standing Committee Membership Chairs and Vice-Chairs: At the January meeting of odd numbered years, each member of the MAC will volunteer to serve a two-year term on at least one Standing Committee of their choice. The term of membership will begin immediately after a MAC member makes their selection. There are no term limits. Committee selection will be made prior to a vote for Chair and Vice-Chair of the Standing Committee.
- B. Election of the Chair and Vice-Chair: The Chair and Vice-Chair of each Standing Committee will be elected for a 2-year term during the January meeting of the full MAC of each odd numbered year. Nominations will be made by members of each Standing Committee and only members of the respective Standing Committee may vote for Chair and Vice-Chair. There are no term limits for Chair and Vice-Chair.
- C. Duties of the Standing Committee Chair-Each Standing Committee Chair will preside at all its meetings. The Standing Committee Chair, or their designee, will act as the primary spokesperson for the respective MAC subcommittee and will perform such other duties applicable to the office as prescribed by the parliamentary authority adopted by the Council.

D. Duties of the Standing Committee Vice Chair_Each Standing Committee Vice- Chair who, in the absence or inability of the Chair to serve, will have all the powers of the Chair and may perform all the Chair's duties. The Standing Committee Vice Chair will perform other duties from time to time as may be requested by the Standing Committee Chair.

ARTICLE VIII - LIAISON WITH SACRT

There shall be an ongoing liaison between SacRT staff and the MAC. The SacRT General Manager/CEO will designate an SacRT staff person to serve as liaison. The liaison will prepare meeting notices, agendas, and minutes as required. The liaison will provide information, technical assistance, and facilitation assistance during all the MAC meetings.

ARTICLE IX - PARLIAMENTARY AUTHORITY

The rules contained in the current edition of Robert's Rules of Order Newly Revised will govern the MAC in all cases to which they are applicable and in which they are not inconsistent with these Bylaws and any special rules of order the MAC may adopt.

ARTICLE X – AMENDMENT OF BYLAWS

These Bylaws may be amended or repealed at any time by majority vote of the SacRT Board of Directors after consultation with, or by recommendation of, the MAC. A recommendation to the SacRT Board of Directors for amendment of these Bylaws is achieved by a two-thirds vote of the MAC members present at any Regular MAC meeting, provided that notice of such proposed amendment has been presented in substance or completed text in writing to the MAC Chair and read by the Chair or their designee at a Regular MAC meeting prior to the time the proposed amendment is voted upon.

ARTICLE XI – TERM OF COUNCIL

The MAC will remain in existence until discharged by action of the SacRT Board of Directors.

Date Amended: May 10, 2021



STAFF REPORT

DATE: May 10, 2021

TO: Sacramento Regional Transit Board of Directors

FROM: Brent Bernegger, VP, Finance/CFO

SUBJ: APPROVAL TO JOIN PUBLIC RISK, INNOVATION, SOLUTIONS AND

MANAGEMENT (PRIMS) INSURANCE GROUP AND BIND EXCESS

WORKERS' COMPENSATION INSURANCE COVERAGE

RECOMMENDATION

Adopt the Attached Resolution.

RESULT OF RECOMMENDED ACTION

SacRT will join PRISM Insurance Group and bind excess workers' compensation insurance through this program in an amount not to exceed \$225,000.00.

FISCAL IMPACT

Total FY21-22 Operating Cost to bind PRISM excess workers' compensation insurance not to exceed: \$225,000.00.

DISCUSSION

For the last eleven years, SacRT has purchased excess workers' compensation coverage through United States Specialty Underwriters (USSU) in the amount of \$25,000,000.00 with a self-insured retention rate of \$2,000,000.00. SacRT's total premium for coverage for fiscal year 2021 was \$184,632.00, which represented a 16% increase from fiscal year 2020 due primarily to SacRT's growth. When renewing the insurance for FY 2022 (assuming our insurance levels are increased to the statutorily required limits), the cost is anticipated to increase by \$151,858, which is 82% more than the prior year's premium amount.

As a result, Staff recommends that SacRT join PRISM Insurance Group and obtain excess workers' compensation insurance coverage through this insurance pool . PRISM Insurance Group, formerly known as CSAC Excess Insurance Authority, is a member driven Joint Powers Authority (JPA) insurance pool formed in 1979 with the sole purpose of finding cost-effective insurance solutions and risk management services. PRISM membership is comprised of 95% of California's counties, 70% of California's cities, 26 California transit agency districts, and 27 other Joint Powers Authorities. The excess workers' compensation program consists of 181 public entity members comprising \$36 billion of payroll, making it one of the largest and financially secure insurance pooling groups in the nation.

SacRT has traditionally carried excess workers' compensation insurance in the amount of \$25,000,000.00. Staff recommends increasing this coverage amount to the statutory limits. Statutory limits refer to the amount of liability under the excess policy which is capped at the maximum allowed by statute. This recommendation is based on the continued growth of the agency and expansion of service. Additionally, some of SacRT's contracts require us to carry workers' compensation coverage to the statutory limits.

In addition to providing SacRT with the best rate on workers' compensation coverage, PRISM membership includes access and utilization of programs and services not available through the incumbent provider including but not limited to:

Claims Audits
 Actuarial Analysis Subsidy
 ISO Index Reporting Services
 Crisis Incident Counseling Services
 eLearning Management System
 Employer Pull Notice Program

PRISM excess workers' compensation coverage also includes a coverage limit increase for Employer's Liability of \$5,000,000 compared to a \$1,000,000 limit through the incumbent provider. Employer's liability insurance covers legal defense costs when negligence is alleged for an employment related work injury or illness.

The following chart provides a cost comparison of insurance premiums between the incumbent provider USSU and PRISM Insurance Group.

2021-2022 Excess Workers' Compensation Premium Cost Comparison

	Insur						
\$2M (SIR)	Prior Year (20-2021)	25	,000,000 Limit (21-2022)	St	atutory Limit (21-2022)	Employer's Liability Limit	
PRISM	(N/A)	\$	225,000.00	\$	225,000.00	\$5M	
	\$						
USSU	184,632.00	\$	187,409.00	\$	336,490.00	\$1M	

To join PRISM and bind excess workers' compensation through this program, SacRT must execute a Joint Powers Agreement and Excess Workers' Compensation Memorandum of Understanding (MOU) and adopt the attached Resolution.

The MOU is entered into by member public agencies to jointly develop and fund insurance programs as determined. PRISM's Board of Directors consist of one member from each county and ten directors from other public entity members. The Board of Directors will exercise all powers and conduct all business of PRISM including electing officers and appointing staff, adopting annual operating budgets of PRISM, and approving insurance program premiums.

As PRISM is an insurance pooling group, program premiums are determined differently than prior workers' compensation excess placements. PRISM insurance program premiums and any surplus funding adjustments are assessed and based on actuarial analysis that determines necessary funding rates. This premium amount will be collected

from members at the beginning of the policy period and actual payroll for the period will be determined after completion of the policy period with adjustment to each member's pool contribution for the difference between the estimated and actual payroll.

Per the MOU, excess workers' compensation program assessments and contributions could be collected or returned after the completion of the policy period depending on positive or negative payroll actual results.

However, risk of an assessment should not be a major concern where District's participation in PRISM's excess workers' compensation program is concerned. PRISM's excess workers' compensation program is in a stable financial position and is funded at an 86% confidence level and rising consistently over the last 7 years. PRISM has used reinsurance in this program to limit uncertainty since 2012 and has fully funded its limited retained risk each year. This program continues to add new members each year and has strong relationships with a number of insurance partners. PRISM's EWC program is in a very healthy position and there is really not a reason for assessment to be a concern for this program.

Although there is no assessment risk for the program currently due to the strong financial position, it does help to know how PRISM would assess the members if it came to that last resort option. Assessments are determined based on pool contributions over the last 10 years since pool contributions (premium) are a function of the members' retention and losses contributed to the pool. SacRT would have a very small portion of any assessment due to several factors: time in the program and pool premium size. Based on the SacRT's SIR of \$2M, we would contribute a smaller share of premium than members with lower retentions. Hypothetically, if PRISM were to declare an assessment following the first year of participation in the program, conservatively, SacRT would be liable for no more than 0.05% of the overall assessment.

Each member must appoint an officer or employee to be responsible for the risk management function for that member and to serve as a liaison between the member and PRISM for all matters relating to risk management.

After becoming a participant in any PRISM insurance program, a member may withdraw from that program at the end of a policy year, and by providing PRISM at least sixty (60) days advance written notice of such action.

In order for Sacramento Regional Transit District to join PRISM Insurance Group, the following documents must be executed:

- 1.) Adopt the attached Resolution;
- 2.) Approve the Joint Powers Agreement authorizing District to join the PRISM JPA;
- 3.) Approve the Excess Workers' Compensation Memorandum of Understanding; and
- 4.) Approve Authorization to Obtain Loss Data Form.

It should be noted that Alliant serves as the broker for both SacRT and PRISM. SacRT approached Alliant and directed Alliant to pursue membership with PRISM on behalf of SacRT. Alliant complied with our request and also sought premium quotes from our current excess insurer. If SacRT elects to join PRISM, Alliant will receive financial remuneration from PRISM due to the addition of a new member to the pool. Neither SacRT's broker fees nor the quote for workers' compensation coverage will be impacted

by SacRT's decision to join PRISM. SacRT's broker fee is determined by the current five-year contract between SacRT and Alliant. The PRISM premium costs are determined by PRISM's board of directors. If SacRT choses to join PRISM, SacRT will be one of approximately fifteen (15) California transit agency members who maintain excess workers' compensation through PRISM. The following transit agencies were listed as members of PRISM's workers' compensation program as of 2020:

Amador Transit
Gold Coast Transit District
Golden Empire Transit District
Humboldt Transit Authority (HTA)
Kings County Area Public Transit Agency
Monterey Salinas Transit
Morongo Basin Transit Authority
Omnitrans
Riverside Transit Agency
San Luis Obispo RTA (SLORTA)
Santa Barbara Metropolitan Transit District
Santa Cruz Metro Transit District
South County Area Transit
Tahoe Transportation District

In addition to these transit members, there are approximately one thousand five hundred (1500) non-transit public entity members.

RESOLUTION NO. 21-05-0054

Adopted by the Board of Directors of the Sacramento Regional Transit District on this date:

May 10, 2021

RESOLUTION OF THE BOARD OF DIRECTORS OF THE SACRAMENTO REGIONAL TRANSIT DISTRICT TO JOIN PUBLIC RISK INNOVATION, SOLUTIONS, AND MANAGEMENT

WHEREAS, Article 1, Chapter 5, Division 7, Title 1 of the California Government Code (Section 6500 et seq.) permits two or more public agencies by agreement to exercise jointly powers common to the contracting parties; and

WHEREAS, the Sacramento Regional Transit District desires to join together with the members of the Public Risk Innovation, Solutions, and Management (PRISM) for the purpose of jointly funding and/or establishing excess and other insurance programs as determined; and

WHEREAS, PRISM has determined that it is necessary for each member of PRISM to delegate to a person[s] or position[s] authority to act on the member's behalf in matters relating to the member and PRISM;

NOW THEREFORE, BE IT RESOLVED BY THE BOARD OF DIRECTORS OF THE SACRAMENTO REGIONAL TRANSIT DISTRICT AS FOLLOWS:

- **THAT,** the Board hereby approves becoming a member of the Public Risk Innovation, Solutions, and Management (PRISM) group.
- **THAT,** the Board hereby authorizes the General Manager/CEO to execute the Public Risk Innovation, Solutions. And Management Joint Powers Agreement, between Sacramento Regional Transit District and PRISM.
- **THAT,** the Board hereby delegates authority to the General Manager/CEO to execute and submit to PRISM and Alliant any and all forms, applications, agreements, or necessary documents to effectuate SacRT's membership in the workers' compensation pool managed by PRISM.

	•	st be approved by the Board of Directors, the d to act in all matters relating to the member
		STEVE MILLER, Chair Sacramento Regional Transit District Board of Directors
ΑТ	TEST:	
HEN	IRY LI, Secretary	
Ву:	Cindy Brooks, Assistant Secretary	_



STAFF REPORT

DATE: May 10, 2021

TO: Sacramento Regional Transit Board of Directors

FROM: Devra Selenis, VP, Communications and Partnerships

SUBJ: COMMUNITY PRESENTATION: CALTRANS COMPREHENSIVE

MULTIMODAL CORRIDOR PLAN

RECOMMENDATION

No Recommendation — For Information Only.

RESULT OF RECOMMENDED ACTION

Caltrans District 3 staff will update the SacRT Board and stakeholders about the various Comprehensive Multimodal Corridor Plans (CMCP) for different state highway system corridors in the Sacramento region, including Interstate 5, Interstate 80, Highway 50, and State Route 99.

FISCAL IMPACT

None as a result of this action.

DISCUSSION

The goal of a Comprehensive Multimodal Corridor Plan (CMCP) is to develop a strategy and identify a list of transportation projects that will reduce traffic congestion, reduce greenhouse gas emissions, and improve livability through operational improvements, technological advancements, and increased mobility options along key transportation corridors.

These plans will guide Caltrans project and regional priorities for funding and delivery, and allow SacRT's projects and needs to be addressed by state competitive funding programs. Prior to the enactment of Senate Bill 1 (Beall, Chapter 5, Statutes of 2017), which infused billions of tax revenues to the state's transportation system, SacRT staff partnered with Caltrans and local agencies to identify competitive funding that improved regional infrastructure and public transportation.

Senate Bill 1 created the Solutions for Congested Corridors Program, which continuously appropriates \$250 million annually for projects that make specific performance improvements and are part of a comprehensive corridor plan designed to reduce congestion in highly traveled corridors.

These plans must identify transportation projects that provide mobility options for residents, commuters, and visitors to the area of the corridor while preserving the

character of the local community and creating opportunities for sustainability, economic development, and meeting environmental goals.

The CMCP process also requires that agencies develop a stakeholder and community outreach strategy to conduct effective dialogue with all planning partners, stakeholders, and users of the transportation system in developing the plan. Prior to the adoption of any CMCP, Caltrans will consider input from a broad range of stakeholders and system users including those in the private, public and non-profit sectors, transit providers, business community, environmental interest groups, social-equity organizations, active transportation and public health advocates, technology and broadband companies, tribal governments and communities, and others.

Caltrans has continually ensured that all Title VI requirements will be followed, and they will engage with all communities, especially those that are disadvantaged and low-income, impacted by the corridor plan using various communication strategies to prioritize critical areas of need.

Beginning this year, only projects that are identified in a CMCP can be eligible for funding within the Solutions for Congested Corridors Program; however, Caltrans and SacRT staff remain optimistic that there are still infrastructure needs that have not been met in the region. We expect this long-standing partnership, which has resulted in successfully receiving competitive awards for the Highway 50 improvements (Gold Line) and the Interstate 80 (Blue Line), will continue to find success through this program.



STAFF REPORT

DATE: May 10, 2021

TO: Sacramento Regional Transit Board of Directors

FROM: Brent Bernegger, VP, Finance/CFO

SUBJ: ACCEPT PUBLIC COMMENT ON THE SACRAMENTO REGIONAL

TRANSIT DISTRICT PRELIMINARY FY 2021-2022 OPERATING AND CAPITAL BUDGET AND CONTINUE THE PUBLIC HEARING TO JUNE

14, 2021.

RECOMMENDATION

Motion to Approve.

RESULT OF RECOMMENDED ACTION

Approval will continue the public hearing to the June 14, 2021 Board meeting where the final FY 2021-2022 Operating and Capital Budget will be presented for adoption.

FISCAL IMPACT

None as a result of this action.

DISCUSSION

Staff is proud to submit a balanced preliminary budget for Fiscal Year 2021-2022. The budget has been updated since the April 12th meeting and now includes the impacts of the approved annexation of Elk Grove transit services into SacRT (Attachment 1). The budget presented this evening is considered a draft, with the final budget being submitted for approval at the June 14, 2021 Board meeting.

Despite the continued challenges and global uncertainty due to COVID-19, SacRT's budget has modest growth to account for minor service expansions in the ever-popular Smart Ride service and slight increases in key positions with no layoffs or furloughs. This is possible through a combination of strong fiscal discipline and management of expenditures, continued strength in the Sacramento Region's sales tax collections, and strong federal support for the transit industry.

On March 27, 2020, the President signed the 2020 Cares Act which provided \$25B in relief funding for public transit agencies across the nation. SacRT's portion of this funding was \$95M, of which \$28.8M is allocated to FY 2021-2022. Additionally, on December 27, 2020, the Coronavirus Response and Relief Supplemental Appropriations Act of 2021 (CRRSAA), which included \$14B in supplemental appropriations for the transit industry, was signed into law. SacRT's portion of this funding is \$37.9M, of which the full amount is allocated to FY 2021-2022. These allocations will fully offset any revenue losses for

FY 2021-2022 while allowing SacRT to continue to provide the highest level of service to the community. Budget highlights are provided within this staff report.

Assumptions Built into the FY 2022 Budget

The Operating Budgeting process is a tedious project that requires input from various operational staff members, consideration of economic conditions, goals, and objectives by the Board, all balanced by the need to keep costs within estimated revenue projections. This year, the revenue projections remain complex due to the continued impacts of the COVID 19 pandemic. The assumptions used in this budget were built on a variety of sources.

These assumptions are as follows:

- Service levels have been budgeted without reductions, allowing for some minor service expansions such as SmartRide.
- The budget will support SacRT strategic priorities such as our customers first approach to services and business optimization.
- CARES Act and CRRSAA funding is being used to offset the loss of fares and other revenues.
- The hiring freeze implemented in FY 2021 has been lifted to meet the expanded needs of the organization.
- All merit increases will be received by employees per Collective Bargaining Agreements (CBA).
- There will be no fare rate adjustments.

Summary of FY 2022 Operating Budget

Tables 1A and 1B provide summaries of the preceding two years actual results, the current year budget, and the FY 2022 proposed budgeted amounts. Revenues and expenditures each increased in total by \$7.6M or 3.7% compared to the amended FY 2021 budget. State & Local sales tax based revenues are increasing \$9.4M or 8.6% as the local economy is projected to remain strong, while the District's dependency on Federal funds is projected to decrease by \$2.8M or 3.9%. Salaries & Benefits are increasing \$8.6M or 6.0%, which is attributed to net salary increases of 4.6% across all Collective Bargaining Agreements, the addition of 27 new positions, and a proposed actuarial rate change related to the unfunded pension liability.

Table 1A - Revenues (Thousands)

		FY 2019	FY 2019 FY 2020		FY 2021		FY 2022		FY 2021 to FY 2022		
		Actual		Actual		Budget		Budget		\$ Change	% Change
Fare Revenue	\$	25,428	\$	20,999	\$	12,177	\$	11,847	\$	(330)	-2.7%
Contract Services		3,731		7,125		6,380		600		(5,780)	-90.6%
State & Local		104,031		114,880		109,728		124,095		14,367	13.1%
Federal		35,750		35,080		71,247		72,205		958	1.3%
Other		8,551		16,417		4,876		5,540		664	13.6%
Total	\$	177,492	\$	194,501	\$	204,408	\$	214,287	\$	9,879	4.8%
Operating Surplus/(Deficit)		3,297	\$	12,793		-		-			
Operating Revenue	\$	174,195	\$	181,708	\$	204,408	\$	214,287	\$	9,879	4.8%

<u>Table 1B - Expenses (Thousands)</u>

	FY 2019	FY 2020		FY 2021	FY 2022	FY 2021 to FY 2022		
	Actual	Actual		Budget		Budget	\$ Change	% Change
Salaries & Benefits	\$ 116,540	\$ 128,291	\$	143,575	\$	152,505	\$ 8,930	6.2%
Professional Services	22,776	22,137		19,628		18,621	(1,007)	-5.1%
Materials & Supplies	10,844	11,490		13,818		13,304	(514)	-3.7%
Utilities	6,761	6,821		7,828		8,018	190	2.4%
Insurance & Liability	14,011	9,931		14,917		17,036	2,119	14.2%
Other	3,262	3,038		4,642		4,803	161	3.5%
Operating Expenses	\$ 174,195	\$ 181,708	\$	204,408	\$	214,287	\$ 9,879	4.8%

Capital Budget

Unlike the Operating Budget, the Capital Budget consists of projects that often take multiple years to complete, and in some cases take multiple years to fully fund. Funds approved for a project that are not spent in the previous fiscal year are typically carried over to the following fiscal year. Similarly, when the Board approves the budget for a large multi-year project in one fiscal year's budget, the project continues to have Board-approved budget authority rolled over from year to year, less any funds that have been spent on the project. These carry forward figures were not included in the FY 2022 Preliminary Capital Budget due to the uncertainty of carry forward amounts at this point in the fiscal year. The estimated amounts to be carried over from FY 2021 will be reported to the Board as part of the five-year Capital Improvement Plan later this year. Table 2 below provides a summary of the preliminary Capital Budget for FY 2022.

Table 2 - Summary of FY 2021 Capital Budget

		Previous					Funding A	dditions		
		Budgeted	Previous							Board
		(Board	Released	FY 22 Budget	Previous					Authorized
ID	Project Name	Approved)	(Funded)	Request	TBD	Federal	State	Local	TBD	Amount
Revenu	ie Vehicles									
R100	Replacement Light Rail Vehicles (18)	74,100,000	48,594,078	108,560,000	25,505,922	41,000,000	9,260,000	-	9,705,922	108,560,000
		74,100,000	48,594,078	108,560,000	25,505,922	41,000,000	9,260,000	-	9,705,922	108,560,000
Mainter	nance Building									
B165	Electric Bus Charging Infrastructure	7,000,000	2,212,103	9,380,000	4,787,897	-	-	-	7,167,897	9,380,000
		7,000,000	2,212,103	9,380,000	4,787,897	-	-	-	7,167,897	9,380,000
Passen	ger Stations									
B150	Watt I-80 Transit Center Improvements	10,410,780	8,506,071	10,915,071	1,904,709	2,409,000		-	-	10,915,071
M018	Bus Stop Improvement Plan	225,000		250,000	225,000	-	221,325	28,675	-	250,000
R055	Dos Rios Light Rail Station Design	19,687,600	19,787,996	23,000,000	-	-	-	-	3,212,004	23,000,000
		30,323,380	28,294,067	34,165,071	2,129,709	2,409,000	221,325	28,675	3,212,004	34,165,071
Other										
800M	Transit Action (Long-Range) Plan Update	200,000	-	226,000	200,000	-	200,000	26,000	-	226,000
		200,000		226,000	200,000	-	200,000	26,000		226,000
	Totals:	111,623,380	79,100,248	152,331,071	32,623,528	43,409,000	9,681,325	54,675	20,085,823	152,331,071

Outlook for FY 2022

The COVID-19 pandemic continues to have a negative impact on several of SacRT's revenue sources, however, with vaccinations available to larger groups of people throughout the region, these impacts are forecast to lessen in the coming year. The revenues presented in the budget reflect these expectations. SacRT's fare based revenues are forecast to remain low through Fiscal Year 2021-2022, however sales tax based (State & Local) revenues have rebounded and are forecast to increase during that same period. Overall, SacRT's dependency on Federal funds is projected to decrease, while at the same time additional Federal funding is being made available due to the continued impacts of the COVID-19 pandemic. In addition to the two Federal stimulus packages noted in the opening discussion, a third round of Federal stimulus funding is currently in process. The exact amount of funding this will provide to SacRT is not known at this time but will be available to cover potential revenue shortfalls for FY 2022-2023.

The General Manager/CEO is presenting a balanced budget for FY 2021-2022 tonight that maintains service levels and includes new service expansions, while addressing the pressing need to fund SacRT's operating reserve and reduce our reliance on a line of credit to pay our bills. We will continue to relentlessly pursue efficiency improvements, business optimizations, and new revenue opportunities in the upcoming year.

Attachment 1



Sacramento Regional Transit District

Abridged Budget Fiscal Year 2021-2022

May 10, 2021



Table of Contents

Board of Directors	3
Executive Management Team	4
Office of Management & Budget Team	
Organizational Structure	5
District Overview	6
District ProfileStrategic PlanBudget Process	
Voting System	
SacRT Major Goals and Objectives in FY 2022	
Operating Budget Summary	14
Revenues Expenses Positions	18
Capital Improvement Plan	24
Project OverviewImpact of Capital Improvements on the Operating Budget	
Capital Improvements by Category	26
Capital Improvement Revenues	





Board of Directors

Steve Miller, Chair City of Citrus Heights

Patrick Kennedy, Vice Chair County of Sacramento

Linda BudgeCity of Rancho Cordova

Jeff Harris
City of Sacramento

Kerri HowellCity of Folsom

Pat Hume City of Elk Grove

Rick Jennings II
City of Sacramento

Don NottoliCounty of Sacramento

Jay Schenirer City of Sacramento **Phil Serna**County of Sacramento

Katie Valenzuela City of Sacramento

Board of Directors Alternates

Mike Kozlowski City of Folsom

Stephanie Nguyen City of Elk Grove

David SanderCity of Rancho Cordova

Tim SchaeferCity of Citrus Heights



Executive Management Team

Henry Li General Manager/CEO

Brent Bernegger VP, Finance/CFO

Carmen Alba VP, Bus Operations

Laura Ham VP, Planning and Engineering

Lisa Hinz VP, Safety, Security and Customer Satisfaction

Shelly Valenton VP, Integrated Services and Strategic Initiatives/Chief of Staff

Devra Selenis VP, Communications and Partnerships

Edna Stanley VP, Light Rail Operations

Office of Management & Budget Team

Jason Johnson Director, Office of Management & Budget

Erik Reitz Nadia Mokhov Grants Manager Senior Financial Analyst

Carol Cherry Judy Wong

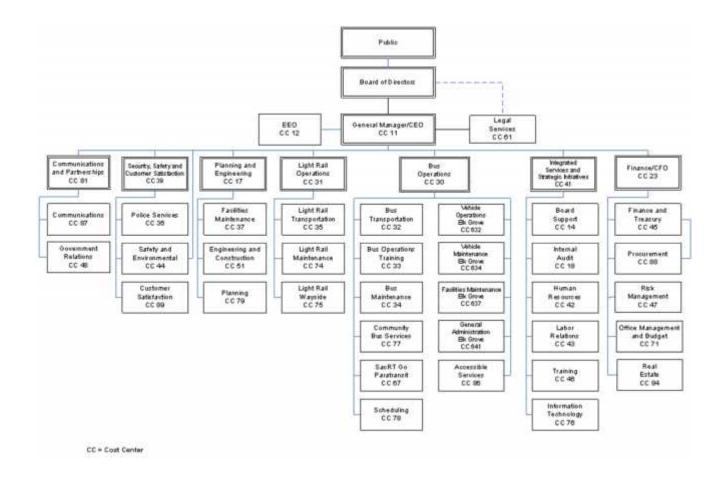
Senior Grants Analyst Senior Financial Analyst

Joe Paglieroni Senior Grants Analyst



Organizational Structure

(Cost Center Based)





District Overview District Profile

Facts

Sacramento Regional Transit District (SacRT)

Constructs, operates, and maintains a comprehensive mass transportation system that serves 367 square miles in Sacramento County

Bus Service						
Power	CNG, Diesel, Gasoline, Electric					
Routes	63					
Schedule	4:59 am to 11:15 pm daily					
Stops	3,100+					
Vehicles	186 - 40' CNG Buses 180 – Electric, Gasoline shuttles and Diesel small buses, SacRT maintains 56 buses under Elk Grove contract					
Annual Ridership	5,500,000					

Light Rail Service					
Power	Electrical				
Miles	44.9				
Schedule	3:49 am to 12:59 am daily				
Stops	52				
Vehicles	97				
Annual Ridership	6,300,000				

Paratransit						
ADA Passenger Trips Provided	208,860					
ADA Vehicle Revenue Miles	1,418,528					
Vehicles	101					

Passenger Amenities/ Customer Service				
Transfer Centers	32			
Park & Ride	22			
Annual Customer Service Calls	118,961			
Customer Info Line	(916) 321-2877			
Website	www.sacrt.com			

	History
Apr 1, 1973	Began operations by acquiring the assets of Sacramento Transit Authority
1973	Completed new maintenance facility and purchased 103 new buses
1987	Opened the 18.3-mile light rail system, linking the northeastern Interstate 80 and southeastern Highway 50 corridors with Downtown Sacramento
Sep 1998	Completed the first light rail extension to Mather Field/Mills Station along the Gold Line corridor
Sep 2003	Opened the South Line, extending light rail to South Sacramento
Jun 2004	Extended light rail from Mather Field/Mills to Sunrise Boulevard
Oct 2005	Extended light rail from Sunrise Boulevard to Folsom, including four new stations
Dec 2006	Extended light rail from downtown Sacramento to Sacramento Amtrak station
Jun 2012	Opened the Green Line, connecting downtown Sacramento to the River District
September 2015	Extended light rail from Meadowview to Cosumnes River College
February 2018	Started Microtransit/SmaRT Ride services
January 2019	Annexed Citrus Heights and Folsom services
July 2019	Started Elk Grove services under contract
June 2020	Started SacRT GO paratransit service
July 2021	Annexed Elk Grove services



Strategic Plan

Adopted by the Board of Directors in October 2020, Sacramento Regional Transit's (SacRT) Strategic Plan details SacRT's strategic initiatives, key performance indicators, and identifies tactics that teams and individuals within the agency will work on to achieve strategic goals over the 2021-25 fiscal years.

Following a months-long collaborative internal planning process with staff and board members, SacRT's five-year Strategic Plan will serve as the guiding vision for post-pandemic strategic success. SacRT strives to balance the delivery of high-quality customer experience with value to taxpayers, and this strategic plan offers a platform from which the agency will take aim at these two high level aspirations.

This strategic plan is crafted for personnel at all levels of the organization and its contents convey objectives for the fiscal year and how SacRT will work to achieve them. The plan enables SacRT to shape activities to support identified strategic priorities and to help narrow focus on areas of service and operations that most closely align with stated goals. Departments develop work plan tactics that encompass projects and programs SacRT teams will strive to complete over the coming years.

The strategic plan introduces a comprehensive performance scorecard that SacRT management and division leaders will monitor and report on to track projects and programs of strategic importance. The performance scorecard is comprised of metrics that are significant to the quest for service excellence and value to taxpayers and which tie directly to the four strategic priority areas: Operational Excellence, Community Value, Employee Engagement, and Customer Satisfaction. With the scorecard all members of the workforce can see how their efforts support the success of the entire agency.

The SacRT Strategic Plan's Mission Statement, Vision Statement, Organizational Values, and Goals are listed on the following pages. The plan is best seen as an evolving process, not a rigid or fixed document. This plan will change as the needs of the region change and will reflect the transportation requirements of our riders.





Strategic Plan (continued)

Mission Statement

Moving you where you want to go, when you want to go.

Vision Statement

A leader in providing mobility options for our community.

Organizational Values

Six core principles guide individuals, teams, and the entire SacRT organization:

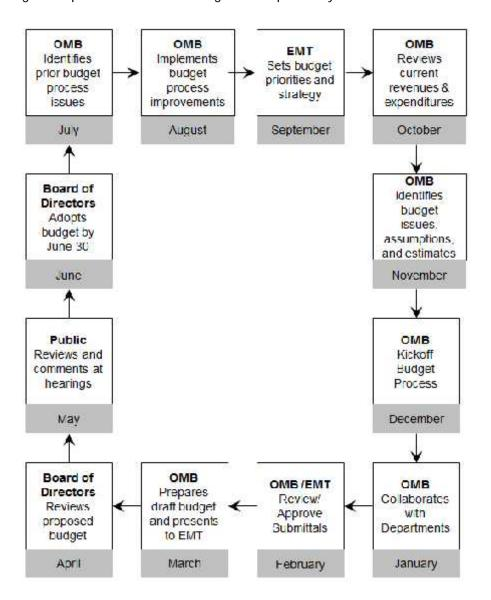
- Collaboration I work with a collaborative spirit to help my colleagues and our customers to succeed.
- Diversity I recognize and honor diversity and social justice, and seek out and listen for voices different than mine.
- Innovation I challenge the easy and inspire myself and others to look for innovative solutions.
- Respect I communicate clearly, respectfully, and honorably -- in a way that would make my family proud -- to my
 colleagues and our customers.
- Trust I trust my teammates and empower them to make decisions that improve the quality of life for their colleagues, our customers, and the community that supports us.
- Excellence I work to deliver excellence to our customers through clean, safe, reliable, and convenient service.





Budget Process

SacRT uses the annual budget to help measure and account for taxpayer dollars. The budget, as adopted by the Board of Directors, authorizes SacRT to spend funds. It details how SacRT allocates tax resources to expenditures, and serves as a benchmark for evaluating accomplishments and assessing fiscal responsibility.





Voting System

SacRT is governed by an eleven-member Board of Directors. Six entities (5 cities and 1 county) make appointments to SacRT's Board. Eleven directors are appointed by "member entities" and represent jurisdictions annexed into SacRT's district.

In January 2006, the SacRT Board directed staff to pursue legislation to change the voting system from a one-member-one-vote system to one that provides for weighted voting based upon the financial contribution made by each entity to SacRT. Assembly Bill 2137 established the new weighted voting system.

The system creates 100 voting shares. SacRT allocates the shares to jurisdictions and their members as follows:

Five shares to each annexed jurisdiction
 Remaining shares to all jurisdictions based on financial contribution of Transit Development Act funds, funds through contracts, other local funds, and federal funds

On March 12, 2007, the SacRT Board of Directors adopted the new Schedule of Weighted Voting Distribution for the remainder of FY 2007. For all subsequent years, the Schedule is to be included in the Preliminary budget document and distributed to voting entities at least 60 days in advance of budget adoption. A summary of the tabulated vote shares effective for FY 2021 and for the FY 2022 Preliminary Abridged Budget is shown in the table below. A detailed FY 2022 Schedule of Weighted Voting is shown on the next page.

Vote Shares by Jurisdiction

Jurisdiction	Status	Shares - FY 2021 Budget	Shares – FY 2022 Budget
County of Sacramento	Annex	37	32
City of Sacramento	Annex	32	28
City of Rancho Cordova	Annex	9	9
City of Citrus Heights	Annex	10	9
City of Elk Grove	Contract/Annex	3	13
City of Folsom	Annex	9	9
Total		100	100



Voting System (continued)

Fiscal Year 2022 Schedule of Weighted Voting Distribution

Base Values*
Federal Financial Information

0 . 1 . 0		Federal F	inancial Inforn	<u>nation</u>				
Code Section: 102205(b)(6)	FY 21 Federal Funds Available in the Sacramento MSA ¹				nly and subject to budget adoption		ed on SACOG's	approval of the
102205(b)(7)	Allocation of Federal Funds to jurisdictions other than RT	3,291,917						
102205(b)(8)	FY 21 Federal Funds Available for use in RT Service Area:	37,159,279						
102205(b)(10)	Population:**	<u>Jurisdict</u> <u>City of</u> <u>Sacramento</u> 510,931	County of Sacramento 593,801	Rancho Cordova 78,381	Citrus Heights 87,811	Folsom 81,610	Elk Grove 176,154	<u>Totals:</u> 1,528,688
	Proportionate Population:	33.42%	38.84%	5.13%	5.74%	5.34%	11.52%	100%
	Member:	Yes	Yes	Yes	Yes	Yes	Yes	
102100.2, 102100.3		4	3	1	1	1	1	11
102105.1(d)(2)(D)	Federal Funds Attributed to Entity (Total Federal Funding x Share of Population):	12,418,631	14,432,664	1,906,271	2,132,943	1,984,306	4,280,749	37,155,564
102105.1(d)(2)(A), 102205(b)(3)	FY 22 State TDA Funds Made Available to RT:	26,316,911	30,615,004	4,037,230	4,522,948	4,223,158	8,755,004	78,470,255
102105.1(d)(2)(B), 102205(b)(4)	FY 21 Funds Provided Under Contract:	115,000	-	450,000	0	0	0	565,000
102105.1(d)(2)(C), 102205(b)(5)	FY 21 Other Local Funds	0	0	0	0	0	0	0
102105.1(d)(2)	Total Financial Contribution:	38,850,542	45,047,668	6,393,501	6,655,891	6,207,464	13,035,753	116,190,819
102105.1(d)(2)	Proportionate Financial Contribution:	33.44%	38.77%	5.50%	5.73%	5.34%	11.22%	100%
		City of Sacramento	ing Calculation County of Sacramento	Rancho Cordova	Citrus Heights	Folsom	Elk Grove	<u>Totals:</u>
102105.1(d)(1)	Incentive Shares (5 for member jurisdictions)	5	5	5	5	5	5	30
102105.1(d)(2)	Financial Contribution Shares (Proportionate Financial Share x Remainder of 100 shares):	23.4080	27.1390	3.8500	4.0110	3.7380	7.8540	70
102105.1(d)(3)	Total Shares:	28.4080	32.1390	8.8500	9.0110	8.7380	12.8540	100
102105.1(d)(4)(i)	Shares After Rounding:	28	32	9	9	9	13	100
102105.1(d)(4)(i), 102105.1(d)(4)(ii)	Share Adjustment (To Ensure 100 Shares):	28	32	9	9	9	13	100
102105.1(d)(7)	Distribution of Shares Among Members (Assuming All Members Present to Vote):*** Member 1 Member 2 Member 3 Member 4 Member 5	7 7 7 7 N/A	11 11 10 N/A N/A	9 N/A N/A N/A	9 N/A N/A N/A N/A	9 N/A N/A N/A N/A	13 N/A N/A N/A N/A	400
	Total Votes:	28	32	9	9	9	13	100

^{*} In addition to the funding identified above, RT projects the following funds for operating purposes: \$51,636,000 - Measure A.

** Population as measured by the population statistics used by SACOG to allocate TDA funds for the same fiscal year for which the budget is adopted.

*** If, in any vote allocation, any member would have more than 15 votes, that jurisdiction will be given an additional seat and the votes will be reallocated to the larger number of members.



SacRT Major Goals and Objectives in FY 2022

Strategic Initiatives

The Strategic Plan provides the management team and stakeholders with strategic priorities, projects, and programs to be implemented in the short term to achieve longer-term outcomes. The march to organizational success rests in great part on the completion of tactics which align directly with at least one of the four strategic priorities:

<u>Operational Excellence</u> - SacRT is dedicated to providing innovative mobility solutions and developing and implementing programs that provide best in class service that puts customers first. As public transportation services continue to evolve, SacRT is committed to providing the highest standards in transportation by implementing industry best practices and ensuring clean, safe, reliable, and convenient service for our customers.

These team tactics illustrate how annual goals will be attained for aspects of operations that are most critical to the delivery of high-quality transportation service:

- Project and Performance Management
- Stabilizing Technology Infrastructure
- Refining Finance KPI standards
- Creating Efficiencies in the Procurement Process
- ADA Service Transition
- Proactive Facility Maintenance Planning
- Scheduling to Allow Safety Measures and Achievable Schedule
- Transit Asset Management Planning
- Implementation of Safety Management Systems

<u>Community Value</u> - SacRT is committed to expanding regional partnerships and providing excellent public transit service to promote SacRT as our region's premier public transit agency. SacRT will continue to promote programs and incentive options that will encourage more people to try transit, build our ridership, demonstrate our value and economic impact as a community partner, and educate the public about the benefits of transit and how local funding is important to create a world class public transit system.

These team tactics illustrate how annual goals will be attained for delivering value to the entire community:

- Rebuild Ridership Trust and Customer Confidence
- Community Perception of SacRT's Value to the Region
- Communications Planning for Ongoing Pandemic
- Zero Emission Bus Fleet Program
- Long Range Planning
- Economic Impact in Station Areas (TOD) and Community Benefit
- Police Services Providing Resources to Homeless Population
- Transit Supportive Legislation/Initiatives



SacRT Major Goals and Objectives in FY 2022 (continued)

<u>Employee Engagement</u> - SacRT is dedicated to providing a positive and collaborative workplace that enables us to build a strong workforce of highly satisfied and performing individuals. We recognize that the work our employees do every day, in every single position, has a potentially significant impact on the quality of life in the Sacramento region. Our employees are foundational to our success and we are committed to hiring the best people and supporting them throughout their careers at SacRT.

These team tactics illustrate how annual goals will be attained for organizational performance as it pertains to engaging members of the workforce:

- Employee Retention Program
- Employee Engagement and Implementation Actions
- Employee Training Programs
- Safety and Service Employee Recognition Award Programs

<u>Customer Satisfaction</u> - Ensuring that SacRT customers have access to high quality mobility options that they actively and increasingly use is a priority for SacRT. We want to ensure that our system provides customers with mobility options that get them where they want to go, when they want to go there.

These team tactics illustrate how annual goals will be attained for assessing delivery of high-quality transportation services to customers:

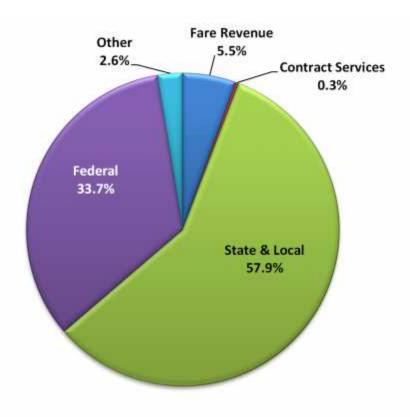
- Ongoing Enhanced System Sanitation Programs
- Customer Satisfaction and Post Pandemic Surveys
- Paratransit Implementation Customer Satisfaction Survey
- Microtransit Customer Satisfaction Survey
- Customer Service Resolution of Customer Requests
- Uniform Survey Standards Implementation
- System Cleanliness Perception



Operating Budget Summary

Revenues

FY 2022 Operating Revenue by Funding Source



(Dollars in Thousands)

	FY 2019	FY 2020	FY 2021	FY 2022	FY 202	1 to FY 2022
	Actual	Actual	Budget	Budget	\$ Change	% Change
Fare Revenue	\$ 25,428	\$ 20,999	\$ 12,177	\$ 11,847	\$ (330)	-2.7%
Contract Services	3,731	7,125	6,380	600	(5,780)	-90.6%
State & Local	104,031	114,880	109,728	124,095	14,367	13.1%
Federal	35,750	35,080	71,247	72,205	958	1.3%
Other	8,551	16,417	4,876	5,540	664	13.6%
<u>Total</u>	\$ 177,492	\$ 194,501	\$ 204,408	\$ 214,287	\$ 9,879	4.8%
Operating Surplus/(Deficit)	3,297	\$ 12,793	-	-		
Operating Revenue	\$ 174,195	\$ 181,708	\$ 204,408	\$ 214,287	\$ 9,879	4.8%



Revenues (continued)

COVID-19 Impacts

The values in the Revenues table on page 14, and the summaries below, reflect the estimated continued impacts of COVID-19. Staff is forecasting a small reduction in fare revenues for FY 2021-2022 which will be down approximately \$330K compared to FY 2020-2021. State & Local revenues have rebounded and are forecast to be \$14.4M above FY 2020-2021 (approximately \$5M of this increase is attributed to the annexation of Elk Grove with a corresponding decrease in Contract Services revenues). To address the impacts of COVID-19 on the public transit industry, on March 27, 2020 the President signed the 2020 Cares Act which provided \$25B in relief funding for public transit agencies across the nation. SacRT's portion of this funding was \$95M, of which \$31.1M is allocated to FY 2021-2022. Additionally, on December 27, 2020, the Coronavirus Response and Relief Supplemental Appropriations Act of 2021 (CRRSAA), which included \$14B in supplemental appropriations for the transit industry, was signed into law. SacRT's portion of this funding is \$37.9M, of which the full amount is allocated to FY 2021-2022. These allocations will fully offset any revenue losses for FY 2021-2022.

Fare Revenue

This category includes the revenues from carrying passengers. This is money paid by the transit riders to use transit services, but also includes special transit fares from Los Rios Community College District (Los Rios) and California State University, Sacramento (CSUS) Student pass programs.

The FY 2022 Preliminary Budget proposes \$11.8 million in Fare Revenue, a decrease of \$0.4 million (2.8%) from the FY 2021 Adopted Budget of \$12.2 million.

A small decrease in Fare Revenue is anticipated due to the continued impact of COVID-19 on ridership.

Contracted Services

This category includes the City of Rancho Cordova contract for transit services, as well as UC Davis Causeway Connection shuttle services.

The FY 2022 Preliminary Budget proposes \$0.6 million in Contracted Services revenue, a reduction of \$5.8 million (90.6%) from the FY 2021 Adopted Budget of \$6.4 million.

- This reflects a reduction of \$5.9 million in Elk Grove contracted services due to City of Elk Grove annexation.
- This reflects an increase of \$0.2 million in Rancho Cordova contract due to current service level.
- This also reflects a decrease of \$0.1 million in UC Davis revenue for Causeway Connection service due to reduced service level.
- This also reflects elimination of North Natomas contracted revenue due to discontinuing the service.



Revenues (continued)

State & Local

This category includes formula-based allocations to SacRT from state and local government sales taxes. SacRT receives funding from the California Transportation Development Act Local Transportation Fund (TDA-LTF), the Transportation Development Act State Transit Assistance Program (TDA-STA), Sacramento County Measure A and State Cap and Trade Program revenue.

The FY 2022 Preliminary Budget proposes \$124.1 million in state and local funding revenue, an increase of \$14.4 million (13.1%) from the FY 2021 Adopted Budget of \$109.7 million.

- This reflects a \$3.2 million or 6.5% increase in sales tax estimates for Measure A over the FY 2021 Adopted Budget to reflect trends in sales tax collection.
- This budget includes \$4.4 million in Measure A for Paratransit SacRT Go service.
- This budget includes \$5.0 million in Neighborhood Shuttle Measure A for SmaRT Ride service.
- This budget reflects a \$14.8 million or 32.4% increase in TDA-LTF over the FY 2021 Adopted Budget to reflect trends in sales tax collection and the City of Elk Grove annexation.
- This also includes a \$0.8 million reduction in the Low Carbon Transit Operations Program (LCTOP) revenue, which is a State Cap and Trade program established in 2014 that provides funds to public transportation agencies throughout California for operations that reduce greenhouse gas emissions.
- This includes a reduction of \$3.7 million in TDA-STA, which eliminates TDA-STA from operating budget and transfers it to capital budget with exceptions of \$0.1 million of Elk Grove STA.

Federal

This category includes formula-based allocations to SacRT from the federal government. Each year Congress authorizes the appropriation, and the FTA allocates the dollars to the region. SacRT can use the funds for operating, planning, and capital, subject to specific regulations.

The FY 2022 Preliminary Budget proposes \$72.2 million in federal funding, an increase of \$1.0 million (1.3%) from the FY 2021 Adopted Budget of \$71.2 million.

- This budget includes \$1.1 million in Job Access/Reverse Commute funding, which is the same level of funding as in FY 2021.
- SacRT Section 5307 Urbanized Area funds and Section 5337 State of Good Repair funds are budgeted on capital with exception of \$1.4 million of Section 5307 for Elk Grove that are budgeted in operating budget.
- This budget includes \$31.1 million in the Coronavirus Aid, Relief, and Economic Security Act (CARES Act) funds, which is a reduction of \$38.3 million from FY 2021.
- This budget includes \$37.9 million in the Coronavirus Response and Relief Supplemental Appropriations Act of 2021 (CRRSAA) funds, which is a new revenue source in FY 2022.
- This budget includes \$0.7 million in Congestion Mitigation and Air Quality Improvement funds (CMAQ) for Causeway Connection new service to UC Davis.

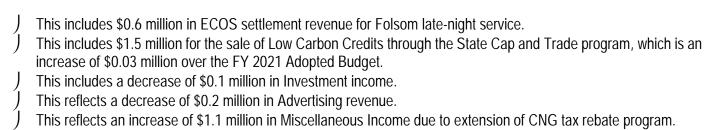


Revenues (continued)

Other

This category includes investment income, commercial real estate leases, advertising income, bus book sales, fare evasion fines, promotional item sales, photo identification activities, and parking revenue.

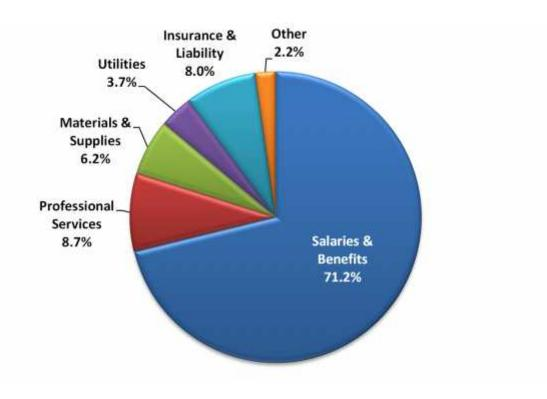
The FY 2022 Preliminary Budget includes \$5.5 million in other revenue, which is an increase of \$0.6 million (13.6%) from the FY 2021 Adopted Budget of \$4.9 million.





Expenses

FY 2022 Operating Expenses by Expense Category



(Dollars in Thousands)

	FY 2019	FY 2020	FY 2021	FY 2022	FY 2021	to FY 2022
	Actual	Actual	Budget	Budget	\$ Change	% Change
Salaries & Benefits	\$ 116,540	\$ 128,291	\$ 143,575	\$ 152,505	\$ 8,930	6.2%
Professional Services	22,776	22,137	19,628	18,621	(1,007)	-5.1%
Materials & Supplies	10,844	11,490	13,818	13,304	(514)	-3.7%
Utilities	6,761	6,821	7,828	8,018	190	2.4%
Insurance & Liability	14,011	9,931	14,917	17,036	2,119	14.2%
Other	3,262	3,038	4,642	4,803	161	3.5%
Operating Expenses	\$ 174,195	\$ 181,708	\$ 204,408	\$ 214,287	\$ 9,879	4.8%



Expenses (continued)

Salaries & Benefits

This category includes payroll and benefits for all positions authorized by the Board of Directors. It accounts for wages, overtime, pension, dental, medical, FICA, vision, and all other SacRT-paid employee benefits.

The FY 2022 Preliminary Budget proposes \$152.5 million for salaries and benefits, an increase of \$8.9 million (6.2%) from the FY 2021 Adopted Budget of \$143.6 million.

- The Fiscal Year 2022 Preliminary Budget includes 1,449 funded positions, which is an increase of 26 funded positions from the Fiscal Year 2021 Adopted Budget of 1,423 funded positions. See Positions section on page 22 for details.
- Straight time pay, overtime and personal service contract costs increased by \$3.9 million (4.9%) from the FY 2021 Adopted Budget of \$81.0 million. This reflects various District position salary adjustments and the cost of additional positions for SacRT new Paratransit service.
- Fringe Benefit costs increased by \$4.5 million (7.0%) from the FY 2021 Adopted Budget of \$64.6 million. This reflects an increase of \$0.4 million in FICA costs, \$2.6 million in pension costs, \$0.9 million in medical, dental, life and vision costs, and \$0.6 million in vacation and sick leave accrual, etc.
- Capital recovery and indirect savings decreased by \$0.4 million (-21.3%) from the FY 2021 Adopted Budget of \$2.1 million. This represents labor charged to capital projects and other initiatives such as the Connect Card Consortium which results in a reduction in costs.

Professional Services

This category includes transit security, equipment maintenance, facilities maintenance, legal services, and services provided by outside consultants.

The FY 2022 Preliminary Budget proposes \$18.6 million for Professional Services, a reduction of \$1.0 million (-5.1%) from the FY 2021 Adopted Budget of \$19.6 million.

- This budget includes \$6.5 million in security services cost.
- This budget includes \$3.1 million in outside services cost.
- This also includes \$1.2 million in software/cloud services cost.
- This includes \$0.6 million in Paratransit maintenance cost.
- This budget includes a reduction of \$2.1 million in Contract maintenance due to numerous IT upgrades included in FY 2021 Amended budget that are not on-going operating cost.
- This reflects a \$0.1 million increase in tire lease cost due to additional tires needed for Paratransit vehicles.
- This reflects the FY 2022 portion of multi-year contracts for professional services.

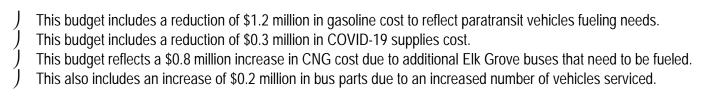
Materials & Supplies

This category includes fuel, bus and light rail parts, small maintenance tools and equipment, cleaning supplies, printing materials, and general office supplies.

The FY 2022 Preliminary Budget proposes \$13.3 million for materials and supplies, a reduction of \$0.5 million (-3.7%) from the FY 2021 Adopted Budget of \$13.8 million.



Expenses (continued)



Utilities

This category includes electricity, water, gas, refuse, and telephone for bus, light rail, and administrative facilities.

The FY 2022 Preliminary Budget proposes \$8.0 million for Utilities, an increase of \$0.2 million (2.4%) from the FY 2021 Adopted Budget of \$7.8 million.

This budget includes a reduction of \$0.4 million in electricity cost for electric bus charging to reflect spending trend.
 This budget reflects an increase of \$0.3 million in telephone cost due to higher cell phone usage.
 This budget also reflects an increase in traction power and facilities electricity cost by \$0.1 million each to reflect increases in SMUD rates.

Insurance & Liability

This category includes premiums, claims, and attorney fees related to personal liability insurance, property damage insurance, workers' compensation claims, and commercial insurance for amounts in excess of self-insured amounts.

The FY 2022 Preliminary Budget proposes \$17.0 million for Insurance & Liability, an increase of approximately \$2.1 million (14.2%) from the FY 2021 Adopted Budget of \$14.9 million.

This budget reflects an increase of \$0.3 million in the projected claim reserves for Property and Liability for FY 2022.

This also reflects a reduction of \$0.6 million in the projected claim reserves for Workers' Compensation for FY 2022.

The budget includes an increase of \$1.7 million in excess liability insurance cost due to challenging market conditions.

The budget also includes an increase of \$0.6 million in property insurance premium due to increased number of revenue vehicles in service.

This also reflects increases in FY 2022 estimated insurance premium costs due to a tighter and more competitive insurance market.

Other

This category includes but is not limited to travel and training, seminars, dues and subscriptions, awards and ceremonies, building leases, equipment leases, taxes, freight, advertising, legal notices, and banking fees.

The FY 2022 Preliminary Budget proposes \$4.8 million for other expenditures, an increase of \$0.2 million (3.5%) from the FY 2021 Adopted Budget of \$4.6 million.

 \int This budget includes a reduction of \$0.2 million in Connect card fees due to lower usage with ridership declines.

This budget reflects a reduction of \$0.2 million in interest expense due to lower line of credit usage.

This budget reflects a reduction of \$0.1 million in banking fees due to SacRT improved financial condition.

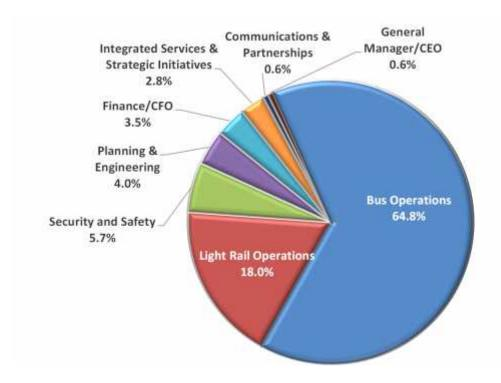
This budget reflects an increase of \$0.5 million in property leases due to Elk Grove facility lease cost.

This budget reflects an increase of \$0.1 million in Contingency account.



Positions

FY 2022 Positions by Division



	FY 2019	FY 2020	FY 2021	FY 2022	FY 2021 to
Division	Funded	Funded	Funded	Funded	FY 2022
General Manager/CEO	26	19	16	9	-7
Planning & Engineering	28	22	57	57	0
Bus Operations	937	1063	1196	939	-257
Light Rail Operations	0	0	0	261	261
Integrated Services & Strategic Initiatives	0	55	33	41	8
Engineering & Facilities	48	0	0	0	0
Finance/CFO	48	45	47	51	4
Communications & Partnerships	30	0	0	9	9
Security, Safety and Customer Satisfaction	73	53	74	82	8
Total	1,190	1,257	1,423	1,449	26



Positions (continued)

From FY 2021 to FY 2022, SacRT had a net increase of 26 funded positions. The changes reflected in the FY 2022 Preliminary Budget are as follows:

ј т С Ј F Ј Т	Manager/CEO Division had a net decrease of 7 funded positions. The position change is as follows: Fransferred Senior Community & Government Affairs Officer and Senior Community Relations Officer to Communications and Partnerships Division. Funded 1 Attorney I. Fransferred 1 Senior Attorney from Procurement. Fransferred 7 positions from GM/CEO to Communications and Partnerships Division.
) T) L) A	and Engineering Division had a net zero change. The position change is as follows: Fransferred 1 Internal Auditor to Integrated Services and Strategic Initiatives Division. Unfunded 1 Facilities Service Worker. Added and funded 6 positions: 1 Facilities Supervisor, 1 Facilities Maintenance Mechanic, 1 Storekeeper, 1 Administrative Technician, 1 Assistant Resident Engineer and 1 Sr. Planner. Fransferred 4 Scheduling to Bus Operations Division.
Operation	ns Division split into Bus Operations and Light Rail Operations Divisions for a net increase of 4 positions.
J E J C J A	rations Division had a net decrease of 257 funded positions. The position changes are as follows: Eliminated 2 AVP positions: 1 Bus Operations and 1 Light Rail Operations. Converted VP, Operations to VP, Bus Operations. Added 2 funded positions: 1 Administrative Technician and 1 Program Analyst. Fransferred 119 Light Rail Transportations, 102 Light Rail Maintenance and 40 Light Rail Wayside to Light Rail Operations Division. Fransferred 4 Scheduling from Planning and Engineering Division.
	I Operations Division had a net increase of 261 funded positions. The position changes are as follows:
<i>)</i> т	Added VP, Light Rail Operations. Fransferred 119 Light Rail Transportations, 102 Light Rail Maintenance and 40 Light Rail Wayside from Bus Operations Division. Unfunded 1 black box Light Rail Vehicle Technician.
) A T N J T J F	d Services and Strategic Initiatives Division had a net increase of 8 positions. The position changes are as follows: Added and funded 7 positions: 1 Administrative Assistant II – HLC, 1 Administrative Technician, 1 Senior Manager Training, 1 Training Analyst, 1 Network Operations Technician, 1 Senior Cybersecurity Engineer, and 1 Senior Network Operations Engineer. Fransfer 1 Internal Auditor from Planning and Engineering Division. Reclass 1 IT Technician II to 1 IT Network Operations Technician; 1 Human Resources Analyst II to 1 Senior Human Resources Analyst; 1 Manager, Network and End User Operations to Senior Manager, Network and End User Operations.
) A II) S	Chief Financial Officer (CFO) Division had a net increase of 4 funded positions. The position changes are as follows Added and funded 5 positions: 1 Payroll Analyst, 1 Manager, Capital and Project Control and 3 Procurement Analys I. Swap funding from Risk Technician to Risk Analyst II. Fransferred 1 Senior Attorney to General Manager Division.



Positions (continued)

Communications and Partnerships Division was reinstated. It had a net increase of 9 positions. The position changes are as follows:

Transferred Senior Community and Government Affairs Officer and Senior Community Relations Officer from General Manager Division.

Reclass Chief, Communications Officer to VP, Communications and Partnerships.

Transferred 7 positions to Communications from General Manager Division.

Security, Safety and Customer Satisfaction Division had a net increase of 8 funded positions:

Added and funded 6 positions: 1 Social Worker, 4 Transit Ambassador and 1 Safety Specialist II.

Eliminated 2 Transit Fare Inspectors.

Converted and added 3 SOC Security Leads.

Reclass 1 Senior Safety Specialist to 2 Safety Specialist I.



Capital Improvement Plan

Project Overview

The following tables and chart represent the Capital Budget as it pertains to the FY 2022 Budget for the projects listed. The full five-year Capital Improvement Program (CIP) will be adopted by a separate Board action and will cover capital funding priorities between fiscal years 2022 through 2026, and beyond to 2052.

The amounts contained in the FY 2022 Preliminary Budget only pertain to items where anticipated funding sources have been identified and are programmed for FY 2022, or where SacRT has applied for, or intends to apply for, competitive grant funds for the project, and grant funds will be available in FY 2022 if awarded.

The FY 2022 Capital Budget includes the addition of the following projects:

Revenue Vehicles

R100 Replacement New Low-Floor LRVs

Maintenance Building

B165 Electric Bus Charging Infrastructure

Passenger Stations

B150 Watt/I-80 On-Site Transit Center Improvements

M018 Bus Stop Improvement Plan

R314 Light Rail Station Low Floor Vehicle Conversion

Other

M008 Transit Action (Long-Range) Plan Update



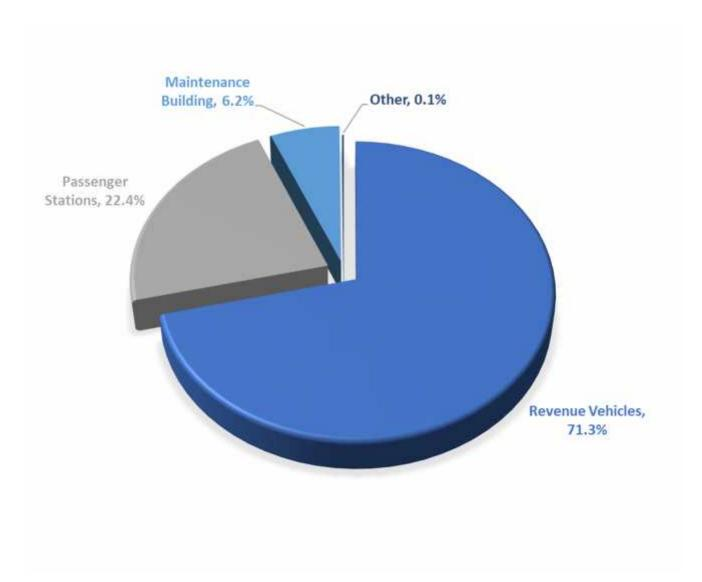
Impact of Capital Improvements on the Operating Budget

Capital projects that are approved in the current year budget will impact future operating and capital budgets as follows:

- 1. Capital projects completed in the current year will require on-going maintenance and, in case of new services, additional and on-going operating costs.
- 2. Capital projects that are not completed in the current year will require additional capital funding that may require balancing with operating funding if additional capital funds are not available.
- 3. Capital projects that are not completed in the current year will affect future years' budgets with increased operating costs in the year of completion. Future on-going operating and maintenance costs are projected using current year baseline dollars.



Capital Improvements by Category



FY 22 Capital Budget by Categories

	# of Projects	Total Budget	% of Total
Revenue Vehicles	1	\$108,560,000	71.3%
Passenger Stations	3	\$34,165,071	22.4%
Maintenance Building	1	\$9,380,000	6.2%
Other	1	\$226,000	0.1%
-	6	\$152,331,071	100.0%



Capital Improvement Revenues

		Previous								
		Budgeted	Previous							Board
		(Board	Released	FY 22 Budget	Previous					Authorized
ID	Project Name	Approved)	(Funded)	Request	TBD	<u>Federal</u>	State	Local	TBD	Amount
Revenue Vehicles										
R100	Replacement Light Rail Vehicles (18)	74,100,000	48,594,078	108,560,000	25,505,922	41,000,000	9,260,000		9,705,922	108,560,000
	<u>.</u>	74,100,000	48,594,078	108,560,000	25,505,922	41,000,000	9,260,000		9,705,922	108,560,000
Maintenance Building										
B165	Electric Bus Charging Infrastructure	7,000,000	2,212,103	9,380,000	4,787,897	-			7,167,897	9,380,000
		7,000,000	2,212,103	9,380,000	4,787,897		-	-	7,167,897	9,380,000
Passenger Stations										
B150	Watt I-80 Transit Center Improvements	10,410,780	8,506,071	10,915,071	1,904,709	2,409,000		-	-	10,915,071
M018	Bus Stop Improvement Plan	225,000	-	250,000	225,000	-	221,325	28,675	-	250,000
R055	Dos Rios Light Rail Station Design	19,687,600	19,787,996	23,000,000	-	-	-		3,212,004	23,000,000
		30,323,380	28,294,067	34,165,071	2,129,709	2,409,000	221,325	28,675	3,212,004	34,165,071
Other										
M008	Transit Action (Long-Range) Plan Update	200,000	_	226,000	200,000	-	200,000	26,000		226,000
		200,000	-	226,000	200,000	-	200,000	26,000	-	226,000
	Totals:	111,623,380	79,100,248	152,331,071	32,623,528	43,409,000	9,681,325	54,675	20,085,823	152,331,071



Capital Project Funding Addition Descriptions

Revenue Vehicles

R100 Replacement New Low-Floor LRVs – Purchase eighteen (18) new replacement Low-Floor Light Rail Vehicles to replace vehicles that have exceeded their useful life.

Maintenance Building

B165 Electric Bus Charging Infrastructure – Construct 4000 AMP, 480V electrical service and 120/208 Volt distribution system, powering fifteen to thirty-five 150kw/480V chargers.

Passenger Stations

B150 Watt/I-80 On-Site Transit Center Improvements – Construct and improve bicycle, pedestrian, and bus access from the Watt Ave Station Plaza to the Watt/I-80 Light Rail Station.

M018 Bus Stop Improvement Plan – SacRT, in partnership with Walk Sacramento, will identify and prioritize bus stop improvement projects, and generate a capital improvement plan to address bus stop improvements throughout SacRT bus system.

R055 Dos Rios Light Rail Station Design – Construct a new light rail station in the conjunction with the new Mirasole Village housing Development located in the Rivers District just North of downtown Sacramento and east of the Rail Yard Project.

Other

M008 Transit Action (Long-Range) Plan Update – Hire consultants to update SacRT's 2009 Transit Action (Long Range) Plan.



FY 2022 Budget Briefing

Financial Budget Process



SacRT has received the distinguished budget award now for the past 18 years

FY 2022 Budget Assumptions



- Includes Elk Grove Annexation
- Services are budgeted without reductions
- The budget will support SacRT strategic priorities
 - Customers first
 - Business optimization
- CARES Act and CRRSAA funding used to offset local revenue losses
- No reductions to staffing levels
- No fare rate adjustments

FY 2022 Operating and Capital Budgets



Operating Budget - \$214.3M



- Cost split:
 - 1. 78% Operations
 - 2. 22% Admin Support







- Replacement New Low-Floor LRVs
- 2. Light Rail Station Low Floor Vehicle Conversion
- 3. Electric Charging Infrastructure



FY 2022 Budget Changes from April to May (\$ in thousands)



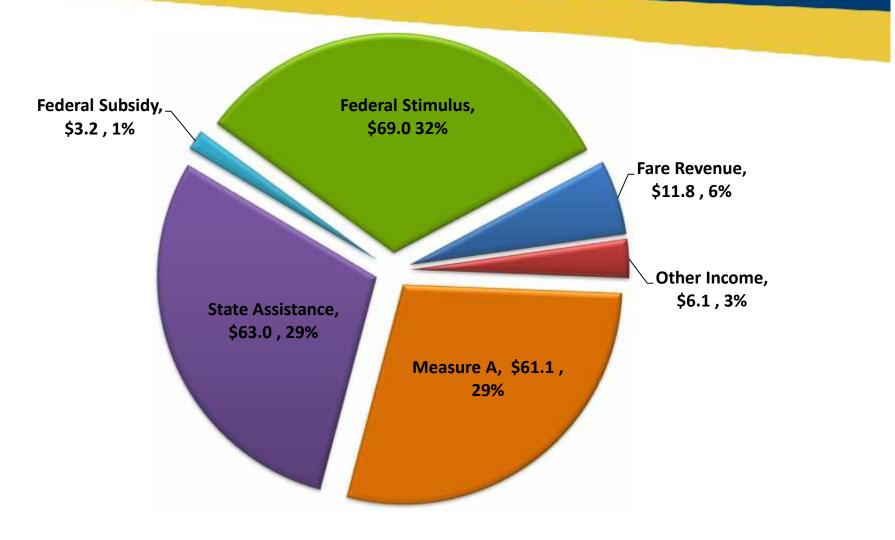
	<u>A</u>	April Draft		May Revised		April to May	
Revenue Source							
Fare Revenues	\$	11,847	\$	11,847	\$	-	
Contracted Services	\$	7,041	\$	600	\$	(6,441)	
Other RT Revenues	\$	5,540	\$	5,540	\$	-	
State and Local	\$	119,140	\$	124,095	\$	4,955	
Federal	\$	68,446	\$	72,205	\$	3,759	
CARES Act *	\$	28,775	\$	31,139	\$	2,364	
CRRSAA *	\$	37,855	\$	37,855	\$		
Total Revenues	\$	212,014	\$	214,287	\$	2,273	
Expenditures							
Salaries & Benefits	\$	152,212	\$	152,505	\$	293	
Professional Services	\$	18,225	\$	18,621	\$	396	
Materials & Supplies	\$	12,275	\$	13,304	\$	1,029	
Utilities	\$	8,018	\$	8,018	\$	-	
Insurance & Liability	\$	16,936	\$	17,036	\$	100	
Other	\$	4,348	\$	4,803	\$	455	
Total Expenditures		212,014	\$	214,287	\$	2,273	

^{*} Amounts included in Federal subtotal.

Where the Dollars Come From (\$ Millions)



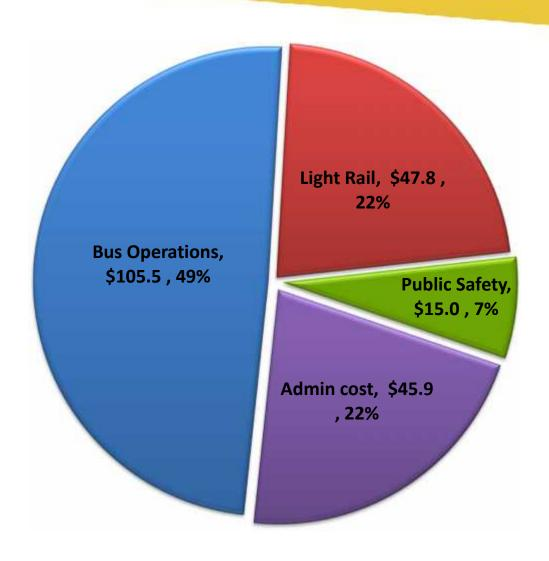
(Total FY 22 Operating Revenue is \$214.3M)



Service Delivery Breakdown (\$ Millions)



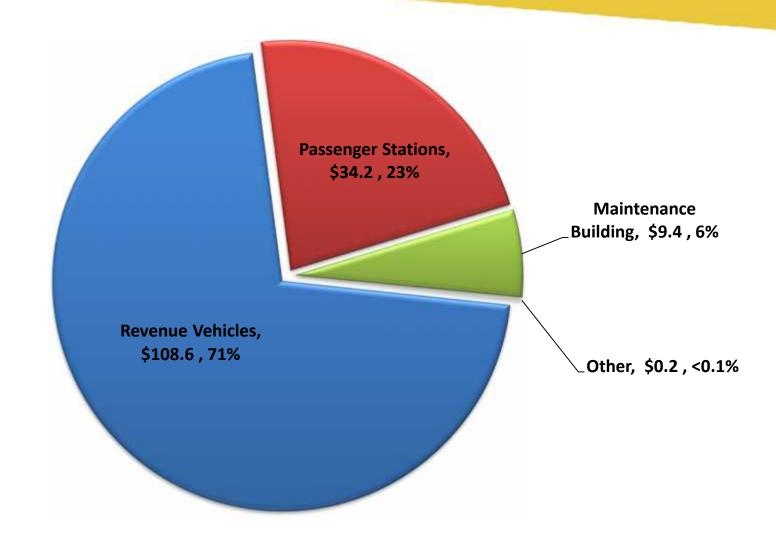




FY 2022 Capital Budget (\$ Millions)



(Total FY 22 Capital Budget is \$152.3M)



Cash Reserves

The FY21 amounts shown below are projections as of April 2021





In addition, SacRT generated a prior year end surplus that increased working capital to \$13.1 M at the end of FY 20. Note: These cash balances exclude the Working Capital and the LOC amounts.

Outlook



- Urgent funding need State of Good Repair
- Q COVID-19 continues to impact ridership
- Line of Credit <u>significantly</u> reduced
 - Projected to not be used in FY 2022



- Q Grant Funding
 - Increasing at the State/Local level
 - Flat at the Federal level
 - Q (Not including stimulus funding)



FY 2022 Budget Schedule



April 12, 2021 Release of the Preliminary FY 2022

Operating and Capital budgets, 60-day

public review begins

May 3, 2021 Public meeting with SacRT staff to

receive public comment

May 10, 2021 Public Hearing receiving public comment

June 14, 2021 FY 2022 Operating and Capital Budget

hearing for adoption by the Board of

Directors



STAFF REPORT

DATE: May 10, 2021

TO: Sacramento Regional Transit Board of Directors

FROM: Laura Ham, VP, Planning and Engineering

SUBJ: STREETCAR PROJECT UPDATE AND APPROVE 1) ASSIGNMENT

AGREEMENT BETWEEN THE SACRT & RIVERFRONT JOINT

POWERS AUTHORITY 2) THE 3RD AMENDMENT TO THE CONTRACT WITH HDR INC., 3) THE 1ST AMENDMENT TO THE CONTRACT WITH

AECOM

RECOMMENDATION

Adopt the Attached Resolutions.

RESULT OF RECOMMENDED ACTION

Approval of the recommended actions will provide for necessary funding to flow to SacRT to engage consultants and pay Staff costs to complete further project development and design to obtain a Federal Small Starts Grant Agreement (SSGA) to construct the modified Downtown Riverfront Streetcar Project.

FISCAL IMPACT

- 1. Assignment Agreement between SacRT and the Riverfront Joint Powers Authority (Authority) for the Interagency and Cost Reimbursement Agreement: This agreement between SacRT and the Authority will allow SacRT to assume the rights and obligations of the Authority to be directly reimbursed by the Cities for work to advance the Project through the award of SSGA. A total of \$835,598.33 was previously billed under the Interagency and Cost Reimbursement between the City of Sacramento, City of West Sacramento and the Authority ("2018 Authority-Cities Agreement"), leaving available funds in the amount of \$1,613,401.67 to continue advancing the Project. The City of Sacramento's obligation under the Amended and Restated Interagency and Cost Reimbursement Agreement has been reduced from \$300,000 to approximately \$149,000 in this agreement (\$151,000 reduction). To fund the Project through the award of the SSGA, SacRT has been additionally awarded a Sacramento Area Council of Governments (SACOG) Maintenance and Modernization Grant to fund the City of Sacramento's shortfall and the remaining cost estimated to achieve an SSGA, totaling \$711,000.
- 2. Third Amendment to the Contract for the Downtown Riverfront Streetcar Design Services with HDR: The original Contract for Downtown Riverfront Streetcar Design Services with HDR, Inc. included design up to the 85% completion with a value of \$4,704,884.89. The First Amendment included the

100% design and the Second Amendment included updates to the Vehicle Maintenance Facility Location and the riverfront alignment in West Sacramento. This Third Amendment reduce the scope of the Project by shortening and reconfiguring the termini of the Project. The Third Amendment will increase the total consideration in the contract between HDR Inc. and SacRT by \$1,176,823.00, from \$12,145,499.57. to \$13,322,322.57. This increase of \$1,176,823.00 will be reimbursed by the Cities.

3. First Amendment to the Contract for the Downtown Riverfront Streetcar Environmental Support Services with AECOM Technical Services, Inc. (AECOM): SACOG prepared the original CEQA/NEPA documentation for the original Project. The Contract for Streetcar Environmental Support Services between SacRT and AECOM included services to address additional environmental issues when minor revisions were made to the original Project alignment. This First Amendment will provide all the necessary revisions to complete environmental updates for the revised Project. The First Amendment is for \$170,436.25. The Contract between AECOM and SacRT will increase by \$170,436.25, from \$69,356.42 to \$239,792.67. This increase of \$170,436.25 will be reimbursed by the Cities.

DISCUSSION

Background

The Downtown Riverfront Streetcar Project (Project) received approval from Federal Transit Administration (FTA) to enter Project Development as a Small Starts Project in 2014. The original scope of the Project was environmentally cleared, designed, and issued for bid in November 2018, with construction Bids received in January 2019. Unfortunately, the bids received for the Project came in significantly higher than expected.

In March 2019, the Mayors of both Cities subsequently directed the formation of a Mobility Technical Working Group (MTWG). The goal of the MTWG was to present technical alternatives to the previously-proposed Project (independent of funding and regulatory obstacles) that would achieve the best mobility for and between both Cities. The alternatives were to be "forward looking," allow for future innovation, be achievable in phases, and implemented within five years. The project team was expanded to include representatives from Sacramento Municipal Utility District (SMUD), the Sacramento Metropolitan Air Quality Management District (SMAQMD), the Sacramento Mayor's Office and Congresswoman Matsui's Office. Over the next several months, over a half-dozen MTWG meetings were held to establish clear objectives and explore various project alternatives to reduce costs and to deliver a project primarily consistent with the original intent, purpose, and need.

Two of the principal objectives driving the analysis included: 1) preserve the Congressionally-appropriated \$50 million to complete the Project; and 2) connect the two Cities and the region with frequent, high-quality mass-transit service over the Sacramento River. The decision was made by the MTWG to move forward with a reduced-scope rail project that preserved the portion of the original Downtown Riverfront Streetcar connecting West Sacramento from Sutter Health Park (formerly

Raley Field) with Sacramento Valley Station (SVS). This alternative provides the following benefits:

- a strong connection between the City of West Sacramento and Yolo County Transit District (YCTD) services to the existing SacRT light rail and bus system and regional rail services at SVS;
- remains within the original environmentally-cleared alignment, requiring minimal environmental document updates;
- substantially designed by the consulting engineering team, requiring minimal design revision;
- maintains three of the planned Streetcar stations along the existing route, including connections at Sutter Health Park, Old Sacramento and SVS (Old Sacramento would be easily accessed from two of the Streetcar Stations at 2nd and Capitol and SVS);
- preserves the \$50 million federal appropriation to the Project;
- preserves \$30 million in state funding assigned to the Project;
- preserves, City of Sacramento, City of West Sacramento and Sacramento Area Council of Governments (SACOG) funding already committed to the Project;
- strengthens partnership with the City of West Sacramento and Yolo County, including a dedicated funding stream to construct the Project;
- affords opportunity for growth of connecting services between Yolo County and Sacramento County by providing a fixed guideway transit connection across the Sacramento River; and
- is strongly tied to development plans for the City of West Sacramento bringing additional mobility and riders to the SacRT system.

The Project partners, with leadership and direction from Congresswoman Matsui, agreed to proceed with the reduced-scope project. After several discussions with the FTA, SACOG and SacRT (with support from the Cities) sent a letter to the FTA on February 13, 2020, outlining the revised project, expressing the partners' commitment to the Project as revised, and committing to deliver a full Project update (including updated environmental documentation, engineering design, revised project management plan, operating plan, and associated studies by January 2021), and notified the FTA of their intent to submit an updated Small Starts Grant application. During this time period, SacRT remained in a technical advisory role to the Project stakeholders; however, SacRT developed many of the options and costs for the group's consideration and once a decision was made that the Project would be reduced in scope, it was prudent to consider transitioning ownership of the Project to SacRT.

The revised Project is a 1.51-mile segment from the Sacramento Valley Station (SVS) (Sacramento's intermodal transportation facility) to Sutter Health Park (formerly known as Raley Field) in West Sacramento. The streetcar would depart the SVS at 3rd Street, turn west on Capitol Mall, cross the Sacramento River on the Tower Bridge, and continue on Tower Bridge Gateway to Sutter Health Park. The Project would add new Streetcar Stations at Sutter Health Park, Capitol Avenue and the SVS.

The revised Project will improve transit service and local circulation by connecting West Sacramento and downtown Sacramento with an alternative (non-auto) mode and support existing and future development in the City of West Sacramento and downtown Sacramento.

Some of the differences between the original and the revised scope are as follows:

- The revised Project scope is a 1.5-mile project versus the original 4.4-mile project
- The revised Project has 3 stops versus 21 stops from the original scope
- The terminus of the revised Project in West Sacramento is Sutter Health Park (Raley Field) rather than West Sacramento City Hall. There will be no connection to Riverfront Street in West Sacramento
- The revised Project will terminate at the SVS, rather than serving Midtown Sacramento as planned with the original scope
- The Project will be able to use SacRT's existing Operations and Maintenance Facility and will not require a new facility in West Sacramento as was planned for the Project
- The revised Project does not include the relocation of Light Rail from K Street to H Street. Moving Light Rail to H Street is not a necessary element of the revised Project
- Only two vehicles will be procured rather than the six vehicles from the original scope
- Utility relocations will be significantly less than the original scope
- Traffic impacts and at-grade crossing impacts will be less significant on the revised alignment versus the original alignment
- End-to-end travel times are estimated at 10 minutes one way versus the original estimated 40-minute travel time
- The vehicles would be the same Siemens low floor S700 vehicles currently being procured for the Light Rail Modernization project

On September 14, 2020, the Board conditionally approved 1) the Reimbursement Agreement for the redesign of the Downtown Riverfront Streetcar Project and Small Starts Grant update submission with the Riverfront Joint Powers Authority (Authority), 2) the Third Amendment to the Contract for the Downtown Riverfront Streetcar Design Services with HDR, INC., and 3) the First Amendment to the Contract for the downtown Riverfront Streetcar Environmental Support Services with AECOM. The conditions of approval of the Reimbursement Agreement were 1) to require the City of West Sacramento to join SacRT through annexation or under a contract arrangement by December 31, 2020 and fully implement the agreement prior to the award of a SSGA and 2) the Cities amend the existing or entering into a new Subrecipient and Interagency Agreement that includes SacRT and adds the additional \$151,000 plus \$560,000 (totaling \$711,000) in funding required to reach the award of the Small Starts Grant Agreement.

Project Update

The City of West Sacramento and SacRT determined that a Memorandum of Understanding (MOU) describing the terms of the future Operations and Maintenance

(O&M) Agreement was the most expeditious mechanism to commit both parties to further developing the O&M prior to the award of the Federal Small Starts Grant Agreement (SSGA). Subsequently, the City of West Sacramento City Council approved the MOU on November 18, 2020 and the SacRT Board approved the MOU on December 14, 2020. SacRT and West Sacramento agreed to the primary framework of the future O&M agreement through adoption of the MOU, including the intent to develop an equitable and proportionate cost sharing mechanism for operating the project, definitions related responsibility for maintenance of the track, equipment, and infrastructure, police/security services, and transit service coordination at each of the termini stations. The goal is to have a fully executed and effective O&M agreement no later than acceptance of an SSGA, at which time West Sacramento will be included on SacRT's Board of Directors as a voting member.

The second condition for execution of the three agreements was "dependent on the Cities amending the existing or entering into a new Subrecipient and Interagency Agreement that includes SacRT and adds the additional \$151,000 plus \$560,000 (totaling \$711,000) in funding required to reach the award of the Small Starts Grant Agreement."

SacRT has identified an alternative source of funding to fill the funding shortfall of approximately \$711,000 to advance the Project up to the award of the SSGA. A SACOG Maintenance and Modernization Grant was approved and awarded to SacRT by the SACOG Board of Directors on April 22, 2021. The grant provides the additional project development funding required to submit and obtain a Federal Small Starts Grant. The grant application was submitted by SacRT and supported by the City of Sacramento. As SacRT is the direct recipient of these funds, this funding does not need to be included in an agreement with the Cities or the Authority.

As an alternative to the arrangement proposed last September, which relied on the Authority as a passthrough entity, Staff is now recommending that SacRT and the Authority enter into an Assignment Agreement to allow SacRT to assume the rights and obligations of the Authority under 2018 Authority-Cities Agreement, so that SacRT would take on the Authority's obligations and would be in privity of the contract with the Cities. SacRT would then be able to seek reimbursement directly from the Cities.

Since the 2018 Authority-Cities Agreement between the Authority and the Cities has recently been amended to address the City of Sacramento's reduced contribution of \$149,000 to the Project, (which reduced the total amount committed in the 2018 agreement from \$2.6 million to \$2.449 million, of which \$1,613,401.67 remains available) using the existing agreement, with a related Assignment Agreement between the Authority and SacRT, is viewed as the most desirable and expeditious path forward to pass funding through to SacRT for the immediate work. The 2018 Authority-Cities Agreement is set to expire on June 30, 2021 and will require a subsequent amendment between the Cities and SacRT to extend the term to allow for performance of all of the contemplated work. The Agreement also recognizes that if the Project moves forward, the planned governance structure will require modification. New agreements between SacRT and the Cities will be required once the \$2.45M is exhausted and the Authority is dissolved.

It is projected that the combination of the 2018 Authority-Cities Agreement, Assignment Agreement and the SACOG Maintenance and Modernization Grant will provide adequate funds to SacRT to complete the work required prior to the award of a SSGA. Expenses will be invoiced first under the 2018 Authority-Cities Agreement, with the SACOG Maintenance and Modernization Grant as a secondary funding source. If the Cities allow the 2018 Authority-Cities Agreement to expire or it is terminated for any reason, Staff will direct the consultants to stop work and anticipate that the costs of work performed up to that point will be paid for, if necessary, but the SACOG Maintenance and Modernization Grant

Upon approval of these actions, SacRT, the Cities, and SACOG would resume working on the Small Start Submittal Update, as requested by the FTA. The Small Starts Update consists of a revised Travel Forecast, an Updated Land Use/Economic Development plan specific to the reduced scope (alignment/stations) and an updated Financial Plan, which is expected to maintain an acceptable project rating. SacRT, the Cities, and SACOG intend to submit the updated Small Starts submittal within the next few months. Based on initial evaluations, staff believes the Project will receive at least a medium rating, which will make the project eligible for a SSGA.

In addition to the updated application, the environmental documentation and the design must be updated for the FTA to perform a project readiness review. A successful review will ensure that the \$50 million Small Starts Grant Agreement will be executed. These updates will be performed by the environmental and design consultants that previously performed work on the Project through new amendments. Funding this work requires the execution of the Assignment Agreement between the Authority and SacRT, which will allow the Cities to reimburse SacRT for these contract services.

As some time has passed since SacRT requested quotes to complete design updates, staff is requesting the repeal of Resolution 20-09-0103 and conditional approval of the Third Amendment to the Contract for the Downtown Riverfront Streetcar Design Services with HDR, Inc. with updated labor and overhead rates which will allow HDR to complete final design for the revised Project. Execution of the Amendment would be contingent upon execution of the Assignment Agreement referenced above. The amount of this amendment has increased by \$110,384 due to increases in consultant labor rates between 2020 and 2021.

Staff is also requesting the repeal of Resolution 20-09-0104 and approval of the First Amendment to the Contract for the Downtown Riverfront Streetcar Environmental Support Services with AECOM, which would provide funding to complete the CEQA/NEPA revisions necessary to move forward with the Project as revised. Execution of this Amendment would also be contingent upon execution of the Assignment Agreement referenced above. The amount of this amendment has also increased by \$46,854.02 due to increases in consultant labor rates, the remaining original work order amount being removed, and to include an allocation for the possibility FTA may ask for additional work.

The increase in consultant labor rates will be addressed through Project contingency and as noted above. Staff projects that adequate funding is available to complete necessary work to reach a SSGA. In the event of a funding shortfall, SacRT will cease work until additional funding is identified.

The 2017 \$50 million federal appropriation is expected to expire in September 2021, but the FTA has indicated that the appropriation will be extended if significant progress is being made towards completion of the Project. SacRT will submit a formal request for extension of the appropriation if the Project moves forward.

Operations & Maintenance

Staff estimates that the operations and maintenance cost of the Project will be \$1.5 million annually. As noted previously, the approved MOU between the City of West Sacramento and SacRT will be the framework of the future Operations and Maintenance (O&M) agreement. The final O&M agreement will likely be similar to the light rail O&M agreement between SacRT and the City of Folsom, which was in place for almost 15 years, prior to Folsom joining SacRT in late 2018. SacRT and West Sacramento have agreed to negotiate and develop an equitable, proportional costsharing methodology. It is generally agreed that the Streetcar will be operated with a single vehicle at 30-minute frequency, with 15-minute service at peak time, operating 6:00 a.m. to 8:00 p.m., Monday thru Friday, and 8:00 a.m. to 8:00 p.m. on weekends. O&M costs were estimated based upon the current travel time of 20 minutes round trip utilizing one vehicle and 10 minutes during peak hours utilizing two vehicles. The final service level will be specified in the future O&M agreement. As a new service, initial operating funding sources may include the State of California Low Carbon Transit Operations Program (LCTOP), Cap and Trade, SACOG's innovative project programs, a future sales tax measure, and other sources.

SacRT and West Sacramento will also coordinate future transit connections at each of the termini stations. The service will be timed to coincide with existing light rail transit services operating at Sacramento Valley Station to improve access to services and reduce passenger wait times.

The vehicles, which are identical to the Siemens S700 light rail vehicles being procured for the separate Light Rail Modernization project, will be maintained at SacRT's existing Light Rail Maintenance Facility at Academy Way.

Recommended Actions

Staff recommends that the Board approve the Assignment Agreement and conditionally approve the two amendments to the consultant contracts, as described above.

RESOLUTION NO. 21-05-0051

Adopted by the Board of Directors of the Sacramento Regional Transit District on this date:

May 10, 2021

APPROVING THE ASSIGNMENT AGREEMENT FOR THE DOWNTOWN RIVERFRONT STREETCAR PROJECT BETWEEN THE SACRAMENTO REGIONAL TRANSIT DISTRICT AND THE RIVERFRONT JOINT POWERS AUTHORITY AND DELEGATING AUTHORITY TO THE GENERAL MANAGER/CEO TO EXECUTE AN AMENDMENT TO THE AMENDED AND RESTATED INTERAGENCY AND COST REIMBURSEMENT AGREEMENT

NOW, THEREFORE, BE IT HEREBY RESOLVED BY THE BOARD OF DIRECTORS OF THE SACRAMENTO REGIONAL TRANSIT DISTRICT AS FOLLOWS:

THAT, the Assignment Agreement for the Downtown Riverfront Streetcar Project by and between the Sacramento Regional Transit District (therein "RT" or "ASSIGNEE") and the Riverfront Joint Powers Authority (therein "Authority" or "ASSIGNOR"), whereby RT assumes the rights and obligations of the Authority under the Amended and Restated Interagency and Cost Reimbursement Agreement between the Cities of Sacramento and West Sacramento and the Authority, which will provide reimbursement by the Cities of RT's costs to advance a revised Downtown Riverfront Streetcar Project up to the maximum amount available under the Amended and Restated Interagency and Cost Reimbursement Agreement (\$2,449,000), as further specified therein, is hereby approved.

THAT, the General Manager/CEO is hereby authorized and directed to execute the Assignment Agreement pertaining to the Amended and Restated Interagency and Cost Reimbursement Agreement.

THAT, the Board hereby delegates authority to the General Manager/CEO to execute an amendment to extend the term of the Amended and Restated Interagency and Cost Reimbursement Agreement to provide for continued reimbursement of RT's expenditures for the revised Downtown Riverfront Streetcar Project.

		STEVE MILLER, Chair
ΑT	TEST:	
HENRY LI, Secretary		
_		
By:	Cindy Procks Assistant Socretory	_
	Cindy Brooks, Assistant Secretary	

RESOLUTION NO. 21-05-0052

Adopted by the Board of Directors of the Sacramento Regional Transit District on this date:

May 10, 2021

REPEALING RESOLUTION NO. 20-09-0103 AND CONDITIONALLY APPROVING THE THIRD AMENDMENT TO THE CONTRACT FOR DOWNTOWN RIVERFRONT STREETCAR DESIGN SERVICES WITH HDR, INC.

NOW, THEREFORE, BE IT HEREBY RESOLVED BY THE BOARD OF DIRECTORS OF THE SACRAMENTO REGIONAL TRANSIT DISTRICT AS FOLLOWS:

THAT, Resolution No. 20-09-0103 is hereby repealed.

THAT, the Third Amendment to the Contract for Downtown Riverfront Streetcar Design Services by and between Sacramento Regional Transit District, therein referred to as "RT," and HDR, Inc., therein referred to as "Consultant," whereby the scope is amended to provide for Consultant to prepare a revised final design for the shortened project alignment and the total consideration is increased by \$1,176,823.00, from \$12,145,499.57to \$13,322,322.57 is hereby approved.

THAT, the General Manager/CEO is hereby authorized and directed to execute the foregoing Third Amendment contingent upon execution of an Assignment Agreement by and between the Sacramento Regional Transit District (therein "RT") and the Riverfront Joint Powers Authority (therein "Authority") conferring on SacRT all rights and obligations of the Authority under the Amended and Restated Interagency and Cost Reimbursement Agreement.

	STEVE MILLER, Chair
ATTEST:	
HENRY LI, Secretary	
Ву:	
Cindy Brooks, Assistant Secretary	

RESOLUTION NO. 21-05-0053

Adopted by the Board of Directors of the Sacramento Regional Transit District on this date:

May 10, 2021

REPEALING RESOLUTION NO. 20-09-0104 AND APPROVING THE FIRST AMENDMENT TO THE CONTRACT FOR DOWNTOWN RIVERFRONT STREETCAR DESIGN SERVICES WITH AECOM TECHNICAL SERVICES, INC.


NOW, THEREFORE, BE IT HEREBY RESOLVED BY THE BOARD OF DIRECTORS OF THE SACRAMENTO REGIONAL TRANSIT DISTRICT AS FOLLOWS:

THAT, Resolution No. 20-09-0104 is hereby repealed.

THAT, the First Amendment to the Contract for Environmental Support Services for Downtown Riverfront Streetcar Project between Sacramento Regional Transit District, therein referred to as "SacRT," and AECOM Technical Services, Inc., therein referred to as "Consultant," whereby the scope is amended to provide for Consultant to prepare revised environmental documentation for the shortened project alignment and the total consideration is increased by \$170,436.25, from \$69,356.42 to \$239,792.67 is hereby approved.

THAT, the General Manager/CEO is hereby authorized and directed to execute the foregoing First Amendment contingent upon execution of an Assignment Agreement between by and between the Sacramento Regional Transit District (therein "RT") and the Riverfront Joint Powers Authority (therein "Authority") conferring on SacRT all rights and obligations of the Authority under the Amended and Restated Interagency and Cost Reimbursement Agreement.

	STEVE MILLER, Chair
ATTEST:	
HENRY LI, Secretary	
By: Cindy Brooks, Assistant Secretary	



Downtown Riverfront Streetcar/Light Rail Extension to West Sacramento Update

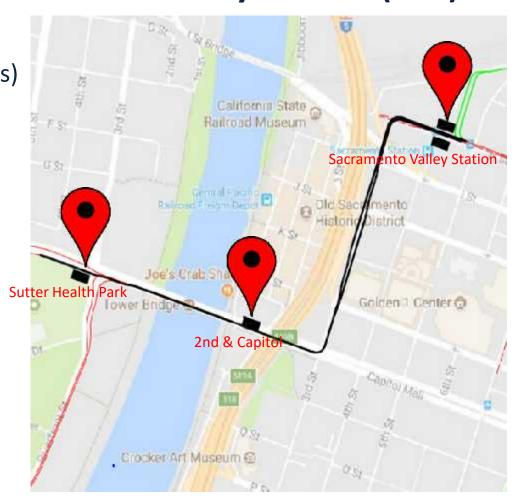
Project Status

- City of Sacramento and City of West Sacramento approved the Reimbursement Agreement between the Joint Powers Authority (JPA) at their respective Councils on August 18, 2020 and August 19, 2020.
- SacRT Board Conditionally approved the Reimbursement Agreement with the JPA, the Design Amendment with HDR and the Environmental Amendment on September 14, 2020.
- Operating Memorandum of Understanding (MOU) between SacRT and the City of West Sacramento was approved on December 14, 2020.
- The Funding Shortfall Condition of \$711,00 was identified under the SACOG Maintenance and Modernization Grant and approved by SACOG on April 22, 2021.

Project Scope

Sutter Health Park to Sacramento Valley Station (SVS)

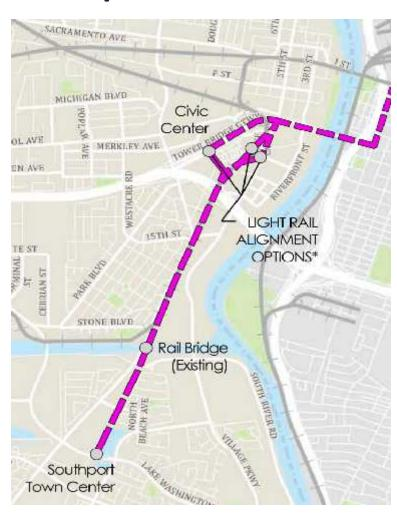
- 1.5 Mile Project (1.1 Route Miles)
- 3 Streetcar Stops:
 - Sutter Health Park (Formerly Raley Field)
 - 2nd & Capitol (Old Sacramento)
 - Sacramento Valley Station
- Project Cost -\$131M (includes \$20M of expended funds)
- 2024 estimated completion



Project Scope

Future West Sacramento Expansion

- Connection of City of Sacramento and City of West Sacramento via fixed route system
- Access to the Development / Services / Entertainment at the Washington District in West Sacramento
- Future Connection to the Civic Center in West Sacramento
- Future Connection to the Bridge District in West Sacramento
- Future Connection to South Port in West Sacramento



Estimated Time Line

- June 2021 Notify the Federal Transit Administration (FTA) of the restart of the project
- June 2021 AECOM to start update the environmental revised project (6-8 months)
- July 2021
 HDR to start update design of the revised project (6-8 months)
- July 2021 Fehr & Peers to update ridership forecast
- August/September 2021 SacRT to submit an updated Small Starts Submittal
- February 2022 FTA to conduct readiness review and risk assessment
- March 2022 Final Design / Environmental Update Complete
- June 2022 Small Starts Grant Award
- August 2022 Start Construction
- March 2024 Complete Construction
- June 2024 Project Closeout



Project Funding

Funding Source	Туре	Total
CMAQ / FTA Small Starts Grant	Federal	\$ 55,000,000
City of Sacramento & West Sacramento	Local	\$ 32,397,142
Proposition 1B PTMISEA / Cap and Trade (TIRCP)	State	\$ 31,570,000
New Measure / RAISE / Small Starts	TBD	\$ 11,400,000
SACOG Maintenance and Modernization	SACOG TBD	\$ 711,000
Project Total		\$ 131,078,142

Proposed Actions

- SacRT Board of Directors to Approve the Assignment Agreement
- SacRT Board of Directors to Approve the Design Amendment with HDR
- SacRT Board of Directors to Approve the Environmental Amendment with AECOM
- SACOG to award SacRT the Funding Shortfall of \$711,000 and determine the source
- SacRT to notify the Federal Transit Administration (FTA) that the project has resumed and submit an updated the Small Starts Grant Submittal



Funding Plan

Funding Source	Туре	Funding Plan				
Project Development						
CMAQ	Federal	\$ 5,000,000				
Proposition 1B PTMISEA	State	\$ 1,570,000				
City of Sacramento	Local	\$ 7,397,142				
SACOG Grant	TBD	\$ 711,000				
West Sacramento	Local	\$ 7,548,142				
Project Development Total		\$ 22,226,284				
SSGA Project						
FTA Small Starts Grant	Federal	\$ 50,000,000				
West Sacramento	Local	\$ 17,451,858				
New Measure/Raise/Small Starts	Varies	\$ 11,400,000				
Cap and Trade (TIRCP)	State	\$ 30,000,000				
SSGA Project Total		\$ 108,851,858				
Project Total		\$ 131,078,142				



STAFF REPORT

DATE: May 10, 2021

TO: Sacramento Regional Transit Board of Directors

FROM: Henry Li, General Manager/CEO

SUBJ: GENERAL MANAGER'S REPORT

RECOMMENDATION

No Recommendation — For Information Only.

Major Project Updates

Oral Presentation

Capitol Corridor Joint Powers Authority – April 21, 2021 (Harris/Miller)

Written Report Provided

<u>Sacramento Placerville Transportation Corridor Joint Powers Authority – May 10, 2021 (Budge)</u>

Oral Presentation

SacRT Meeting Calendar

Regional Transit Board Meeting

May 24, 2021 SacRT Auditorium / Webconference 5:30 P.M

Quarterly Retirement Board Meeting

June 9, 2021 SacRT Auditorium / Webconference 9:00 A.M.

Mobility Advisory Council Meeting

June 6, 2021 SacRT Auditorium / Webconference 2:30 P.M.



STAFF REPORT

DATE: May 10, 2021

TO: Sacramento Regional Transit Board of Directors

FROM: Michael Cormiae, Director, Light Rail Maintenance

SUBJ: CAPITOL CORRIDOR JOINT POWERS AUTHORITY MEETING

SUMMARY OF APRIL 21, 2021

RECOMMENDATION

No Recommendation — For Information Only.

SacRT Board members in attendance - Steve Miller and Jeff Harris.

I. Call to Order – 10:01 a.m.

- II. Roll Call and Pledge of Allegiance
- III. Report of the Chair
- IV. Consent Calendar

Action - Approved

- 1. Approval of Minutes of the February 17, 2021 Meeting
- 2. Suisun-Fairfield Station Lighting and Waiting Shelter Improvements
- 3. CCJPA/Union Pacific Railroad Right-of-Way Maintenance Agreement
- V. Action and Discussion Items
 - FY 2021 Operations Budget and Service Modification Slide presentation, adopt States plan to increase service. *Action - Approved* Public comments, M. Barnbaum.
 - 2. Annual Business Plan Update (FY 2021-22 FY 2022-23) Slide presentation highlighting improvements, restoration of pre-COVID service levels. Director comments, Saltzman, Houdesheldt, Spering. *Action Approved.*

Public Comments: M. Barnbaum, Liz Ames.

3. CCJPA/EI Dorado County Transit Authority Bus Service— Slide Presentation Sacramento to S. Lake Tahoe bus service. Director comments: Raburn, Harris, Frerichs.

Action - Approved.

Public Comments: None.

 Legislation and Funding – State and Federal – Slide Presentation, applaud the 3 COVID relief bills. \$6.6m siding project authorization. Director comments: Saylor.

Action - Approved.

Public Comments: None.

 Capital Projects Update - Davis Signal Upgrade and Station Design-Slide Presentation of updates, Davis Station (signal and crossover). Information

Director comments: None. Public Comments: None

 Oakland Waterfront Ballpark District Project Draft EIR: CCJPA Comment Letter

– Video Presentation: A. Guerrero - Draft environmental impact report.

Information

Director comments: Gillmor, McPartland, Raburn, Saltzman, Peralez. Public Comments: Rolland, Barnbaum, Ames, Campbell, Jacob.

 Managing Director's Report: Anti-Asian Pacific Islander Violence Statement, FY21 Performance Update - Steady Increase in ridership, 91% on time performance, , ROW Update – 10 fatalities 2021, Corridor Conversations – Roundtable and virtual webinar, Customer Service Report.

Information

8. Work Completed

- Information
- 1. Capitol Corridor Spring Schedule Change
- 2. Annual Business Plan Update Public Workshops
- 3. Corridor Conversations: California Intercity Passenger Rail Leadership Roundtable.
- 4. Marketing and Communications Activities (February 2021 March 2021).
- 9. Work in Progress:

Information

- California Passenger Information Display System (CalPIDS) Modernization
- 2. South Bay Connect
- 3. Link21 Program (formerly New Transbay Rail Crossing)
- 4. Surfliner Door Panels Replacement
- 5. Davis Crossovers and Signal Replacement
- 6. Agnew Siding in Santa Clara
- 7. Sacramento to Roseville Third Track Phase 1
- 8. California Integrated Travel Program (Cal ITP)
- 9. Upcoming Marketing and Communications Activities
- VI. Board Director Reports No reports
- VII. Public Comment Roland San Jose.
- VIII. Adjournment. Next Meeting Date: June 16, 2021 at 10:00 a.m.